Vol. 48, No. 40 October 11, 2022



50 CENTS

"Devoted to Braxton County -- Responsive to its Citizens' Needs"

MFB volunteers tackle Gassaway projects...



See Pages 9 of this issue. www.bcn-news.com



Alison Westfall, her award winning dog and her mother at a recent show.

Local woman thoroughly enjoys showing her dog "Davy"

By Shirley Shuman

Alison Westfall has what, among Braxton Countians, may indeed be a unique avocation. She travels widely to show her Wirehaired Pointing Griffon, and both she and her dog love it. She is proud of her dog "Davy," whose official name with its prefixes and suffixes is CH B&T's Black Jack Davy TKI VHMA. Westfall explained that the prefixes and suffixes indicate what titles he has earned.

Westfall described the first experience she and Davy had showing. "Davy's first time in the ring was 111 Pennsylvania as a four-month-old beginner puppy," she said. "There are starter shows for dogs under six months. We won the puppy starting group that day against five or six other sporting breed puppies. I'm sure we looked completely out of control, but the judge was very gracious."

disadvantages she faced the case. I feel fortunate as a beginner with the to have met some really AKC dog shows. "As a encouraging helpful complete newcomer to friends throughout our the sport, I was at a dis-journey." Westfall did go advantage. Most new on to explain she is chalhandlers have handling lenged classes in their areas to against those more exteach them the art of perienced and those with handling a show dog," professional handlers she said. Since she "but we have a good time knows of no such classes out there even when we nearby, Westfall noted don't earn any points." she "Just learned as [she] went." She added, to show can take time "Most competitors in my and patience. "There is breed are willing to an aspect of training share tips and tricks [al- and socialization that is

competing

Just preparing a dog though this isn't always unique to dog shows,"

Westfall explained. "The dog must learn to stand in a 'stacked' position to characteristics. The

so that it moves as

"Grooming is of-

Since her dog's

Please turn to **DAVY**

page 3

breed is wire-coated,

she said.

appearance."

Grand Jury Indicts 14 On Tuesday, October Hudson was indicted on Deputy Cleve Westfall

Grand Jury convened of property. The presentard A. Facemire, Circuit Caleb Harper. Court Judge presiding. The jury returned indict- was charged with driving ments against 14 individuals on a total of 44 various charges. Braxton County Prosecuting Attorney Jasmine R.H. Morton presented the witnesses and evidence against the following individuals IV has been indicted on to the grand jury on be- the charges of fleeing half of the state.

was indicted on the istration. ment. West Virginia jury. State Police CPL Phil M to the grand jury.

Jennifer Malcomb and Roy David evidence was presented Rhodes are facing by BCSD Deputy Luke charges of possession of Johnson. methamphetamine with intent to deliver and con- ows has been charged spiracy after CPL J.D. with wanton endanger-Jordan spoke to the ment involving a fire- The evidence was pregrand jury.

Jeremy

4, the October term of attempt to commit grand the Braxton County larceny and destruction with the Honorable Rich- ing officer was SR TPR was indicted on six

Brian Keith Louk while license revoked for driving under the influence, 3rd or subsequent offense after Burnsville Patrolman Matthew M. Kesling presented evidence to the court.

with reckless indiffer-Cody Earl Hinerman ence and fraudulent reg-Braxton felony charge of aiding County Sheriff's Departescape and other of- ment Deputy Andrew fenses relating to adults Jordan presented the ter the presentation of in custody or confine- evidence to the grand evidence by Deputy

Matthew Ben Huff gave the evidence Hamrick was indicted on McEvers was indicted on burglary and petit lar-Trudy ceny charges after the counts of conspiracy,

> John Bradley Meadarm and robbery or at-Wayne tempted robbery. BCSD

gave the evidence to the grand jury.

James Allen Stewart charges, two counts of conspiracy, deliver of fentanyl, possession of fentanyl with intent to deliver, possession of methamphetamine with intent to deliver, and possession of suboxone with intent to deliver. BCSD Deputy Hannibal Taft Ryan, Andrew Grove presented to the evidence.

> Robert Ray Jones has been charged with two counts of conspiracy, two counts of delivery of fentanyl and one count of delivery of heroin af-Groves.

Britney Marion nine charges, four two counts of delivery of fentanyl, and one count each of possession with intent to deliver for fentanyl, methamphetamine, and suboxone. Please turn to GRAND JURY page 3

Local Law Enforcement take training they "hope they never use"

Braxton County first responders conducted an exercise Monday morning, October 10 to be better prepared in times of emershow off proper breed gency. But, hopeful, they will never have handler must also use these skills in a learn the right real situation. Law enspeed to gait the dog forcement stormed Braxton County High smoothly and grace-fully as possible," School in response to a simulated active shooter incident. "In today's world these ten a big component types of unfortunate of several breeds, situations are happenbut according to ing throughout our breed standard, a country. As a result of Griffon may have a this training, officers bit of an unkempt in our county and accompanying first responders are better preheaven forbid, does ac-Sgt. Brandon Smith Commander of the Sutton Detachment of the West Virginia State Police. The exercise which lasted for just over two hours, consisted of tactical operations involving several scenarios where an individual would need to be sub-She also met with dued. Teams also discussed and improved on the best ways to handle different individuals in different portions of the building. In addition to law enforcement, made up of just over 20 officers from the State Police, Braxton County Sheriff's Department cal State Police De- matters seriously. We and Flatwoods PD, all tachment have all been hope to continue traincounty fire department assigned a school in ing exercise such as were involved as was the 9-1-1 Center, Office of Emergency Services She is working with and Braxton County Dr. Kenna Seal and re- qualifying test would be elementary principals Board of Education personnel.



Here Davy's owner/handler explained some of the



Davy is obviously proud of his accomplishments.

Board hears public concerns in executive session

The Braxton County

Danielle Shanabarger, and Christina Bailey are ementary. Shanabarger high school. was the first to speak. Board President Evelyn attended a training in and confidentiality.

The board went into 6:06 pm on a motion by tional Merit Scholarship lar session at 7:45 pm. 12 at the high school. No decisions were made session. The board Wells and President Post about school safety will meeting with Brian Coobe investigated.

Board of Education held Rhonda Combs updated the flooding issue at their most recent meet- the board on a discus- Flatwoods Elementary. ing on October 4 at 6:00 sion from a previous Work will be done to try pm in the board office. meeting. The schools do to keep the culvert clear The meeting opened not have a policy in place and they would be workwith four individuals, for Narcan training. She ing on long term plans. Sabryna Moats, Amanda working with the Community Care to Gum and Brian White, Braxton County Health make sure proper sersigned up to speak to Department on getting vices were being taken board members with con- Narcan trainings sched- care of and students cerns at Flatwoods El- uled starting with the would have appropriate

She stated Tim Via them. Post requested the board Charleston on safety and listen to her concerns crisis management. A and the others in execu- page will be added to the having a meeting on the tive session due to per- website for updates on subject. Dr. Combs noted sonnel being discussed the safety and crisis management team.

executive session at the board that the Naconvened back to regu- administered on October on disciplinary policies

The board was induring the executive formed that Dr. Brenda stated the concerns joined Dr. Combs in a representatives from months in preparation. tial issues the school per from the Department

Superintendent Dr. of Highways to work on began at 9:30 a.m. and

services provided to

She stated she is reviewing the parent volunteer policy and will be she was working on going through policies to Dr. Combs informed update those that need attention.

> and keeping them conementary schools.

participate in this train- with staff and students Smith. Dr. Combs met with ing which has been to discuss any poten-Please turn to BOARD Our critique will be on- may be having," expage 3 going, but everyone plained Sgt. Shingler. *

pared if something, The fact that students were not in school Monday allowed for a safe training exercise as officers simulated tually occur," explained combatting an active shooter at BCHS.



Law enforcement officers discuss tactical approaches during the Monday simulation.

tive," added Sgt. Smith. of school authorities."

County OES Director John Hoffman coor- the dangers, and we dinated the drill.

with. This program was implemented under Sgt. Andy Shingler and was reactivated by Sgt. Smith. "Troopers try to

agrees that this exer- "In addition, they sur-cise elevates our level of vey the grounds for pospreparedness which sible security issues to was our primary objec- bring to the attention

'We are aware of want to assure the pub-Members of the lo- lic that we take such the county to partner this. They improve our level of readiness, and cooperative level amongst other first responding agencies, even though we hope "Our first respond- visit their assigned we never have to use sistent through all el- ers were motivated to school weekly and talk them," concluded Sgt.







- Letters
- Columns



The bad and the good...

The Supreme Court ruled this week that the HOPE Scholarship could go forward. The decision was not unanimous. Two of the Justices did not agree so the matter passed on a 3-2 vote. I normally don't question the high court, but I certainly don't agree with this decision. It also appears that there was some conflicts of interest. I have read that two justices had personal interests in the advancement of such schools and probably should have recused themselves.

This move will take over \$14 million from the public education system this year. The state legislature supermajority has not come up with a means of replenishing that funding. In addition, the number will grow substantially by 2025 when more will be allowed to exit public education. I cannot help but truly believe this is bad policy that could very well devastate the education of the majority of the children of our state.

You will read in a front-page account in this issue that Monday, while students were absent from school, first responders of our county trained for what everyone hopes and prays will never happen... an active shooter at one of our schools.

The article was not easy to come by. For more than four decades this publication would have been included in the planning of an exercise such as this, so that we could better educate our citizens. However, that was not the case this time. We found out almost by accident and then was told that we shouldn't or couldn't cover it. That answer was simply not acceptable. Our readers and the citizens have a right to know, and we take our role in that process very seriously.

Fortunately, some involved know the value of positive publicity and cooperated with us. I thank Sgt. Andy Shingler and Sgt. Brandon Smith for their assistance.

I will also say that while none of us like to think such a tragedy could or would happen here... it is reassuring that those who have to deal such matters are prepared. Improved readiness is comforting to this grandparent and I hope it serves as a deterrent to any deranged individual that might have such evil thoughts.

On a more positive note. It was "take the boats out of the water" weekend. While it was rather cold, the wind wasn't blowing, and our lake family managed to complete our tasks. We took six boats to their winter home on Saturday of impeachment, the ate has not, as of this and the final four Sunday. God's beauty was abundant Sunday morning as I stood on the bank watching a boat headed to the launch ramp, steam coming from the water, the fall trees in the background, the low hanging clouds and the bright sunshine illuminating the mountain top. Certainly, was a good way to end a nice summer... or wait... I still have the dreaded task of winterizing and covering the boats before the snow flies.

Proposed Amendments on General Election Ballot

to consider 4 amendments to the State Constitution when they vote in November 8 General Election. Below are explanations of those amendments that taxpayers are being asked to consider.

"Amendment No. 1: Judiciary's Role in Impeachment Proceedings

Amendment" This would amendment eliminate any appeal process concerning matters of impeachment by the House of Delegations or the decision of the State Senate.

Summary of Purpose: "Clarifying/that/ courts have no authority or jurisdiction to intercede or intervene in or interfere with impeachment proceedings of the House of Delegates or the Senate; and specifying that a judgment rendered by the Senate following an impeachment trial is not reviewable by any court of this state."

Full Text of the Amendment:

ARTICLE IV.

§9. Impeachment of officials.

Any officer of the state may be impeached for maladministration, corruption, incompetency, gross immorality, neglect of duty, or any high crime or misdemeanor. The House of Delegates has the sole power of impeachment. The Senate has the sole power to try impeachments and no person shall be convicted without the concurrence of two thirds of the mem-Chief Justice of the Supreme Court of Appeals, or, if from any cause it be improper for him or her to act, then any other judge of that court, to be designated by it, shall preside; and the senators shall be on oath or affirmation, to do jus- tions in this section con- the maximum rate

evidence. Judgment in cases of impeachment does not extend further than removal from office, and disqualification to hold any office of honor, trust or profit, under the state; but the party convicted remains liable to indictment, Clarification of the trial, judgment, and punishment according to law. The Senate may sit during the recess of the Legislature for the trial of impeachments. No court of this state has any authority or jurisdiction, by writ or otherwise, to intercede or intervene in, or interfere with, any impeachment proceedings of the House of Delegates or the Senate conducted hereunder; nor is any judgment rendered by the Senate following a trial of impeachment reviewable by any court of this state.

"Amendment No. 2: **Property Tax Modern**ization Amendment

Summary of Purpose: "To amend the State Constitution by providing the Legislature with authority to exempt tangible machinery and equipment personal property directly used in business activity and tangible inventory personal property directly used in business activity/and personal property tax on motor vehicles/from ad valorem property taxation by general law." This amendment would provide for reduced taxes for some businesses and individuals. It would eliminate a huge portion of tax revenue currently bers elected thereto. designated to public edu-When sitting as a court cation. The State Senwriting, proposed any way of replenishing that funding Full Text of the Amendment:

Voters are being ask tice according to law and tained, taxation shall be herein provided and preequal and uniform scribed by law; and the throughout the state, revenue derived from and all property, both this source shall be apreal and personal, shall portioned by the Legislabe taxed in proportion to ture among the levying its value to be ascer- units of the state in protained as directed by portion to the levy laid in law. No one species of said units upon real and property from which a other personal property; tax may be collected but property used for shall be taxed higher educational, literary, than any other species scientific, religious or of property of equal charitable purposes, all value; except that the cemeteries, public propaggregate of taxes assessed in any one year ery and equipment perupon personal property employed exclusively in used in business activagriculture, including ity, tangible inventory horticulture and grazing, products of agricul- rectly used in business ture as above defined, activity, personal propincluding livestock, erty tax on motor vewhile owned by the pro- hicles, the personal ducer, and money, notes, bonds, bills and accounts receivable, sively in agriculture as stocks and other similar above defined and the intangible personal products of agriculture property shall not exceed as so defined while fifty cents on each one hundred dollars of value may by law be exempted thereon and upon all property owned, used hold goods to the value of and occupied by the two hundred dollars shall owner thereof exclu- be exempted from taxasively for residential tion. The Legislature purposes and upon shall have authority to farms occupied and cul- tax privileges, frantivated by their owners chises, and incomes of or bona fide tenants, persons and corporaone dollar; and upon all tions and to classify and other property situated outside of municipalities, one dollar and fifty the amount thereof and cents; and upon all other to exempt from taxation property situated within incomes below a minimunicipalities, two dol- mum to be fixed from lars; and the Legislature time to time, and such shall further provide by revenues as may be degeneral law for increas- rived from such tax may ing the maximum rates, be appropriated as the authorized to be fixed, by Legislature may provide. the different levying bod- After the year nineteen ies upon all classes of hundred thirty-three, property, by submitting the rate of the state tax the question to the vot- upon property shall not ers of the taxing units exceed one cent upon

erty, tangible machinsonal property directly personal property diproperty, including livestock, employed excluowned by the producers from taxation; housegraduate the tax on all incomes according to affected, but no increase the hundred dollars valushall be effective unless ation, except to pay the principal and interest of "Amendment No. 3: of ment"

ARTICLE X. §1. Taxation and fi-

nance. Subject to the excep-

at least sixty percent of the qualified voters shall bonded indebtedness of favor such increase, and the state now existing. such increase shall not continue for a longer Incorporation period than three years Churches or Religious at any one time, and Denominations Amendshall never exceed by more than fifty percent Please turn to AMENDMENTS

page 3

Read the Citizens' News on the World Wide Web

www.bcn-news.com

Braxton Citizens' NEWS

PUBLISHER/EDITOR Ed Given ASSOCIATE PUBLISHER Allison Given-Nettles

> SPORTS EDITOR FEATURE WRITER Shirley Shuman

BUSINESS MANAGER Janet Six

OFFICE MANAGEMENT Jeanine Given

ADVERTISING SALES Sonya Stewart

LAYOUT/DESIGN/REPORTING Jennifer Lloyd

(SSN 393130) A Weekly Publication Established February 9, 1976 P.O. Box 516 / 501 Main St. Sutton, West Virginia 26601 E-mail: editor@bcn-news.com (304)765-5193

Entered as periodic rate at the Sutton, WV Post Office Postmaster: Send address change to: **Braxton Citizens' News** P.O. Box 516, Sutton, WV 26601 Subscription rates:

\$19.50 in county, **\$27.50** in state, \$43.00 out-of-state E-subscription, **\$20.00** Senior Citizens may **deduct \$1**



So, my favorite month of the year certainly lived up to my expectations last weekend in central West Virginia. It reminded me of what many of us had to memorize and recite in elementary school: October's Bright Blue Weather. In sixth grade at the old Davis Grade School, we were required to memorize and recite a different work each month, ranging from Lincoln's Gettysburg Address; the 23rd Psalm; 'Twas the Night Before Christmas, and other works our teacher, Mrs. Ressie Boggs Canfield, determined we needed to commit to memory. She was a wise and wonderful teacher and one of my favorites, but I never fully appreciated her until I became an adult. I had twelve years of outstanding and dedicated public school teachers, administrators, and staff, including many more amazing instructors and professors at Glenville State.

Also, this coming weekend is the Glenville



State University Homecoming, with multiple events on campus and around Glenville. With graduates and friends coming home to GSU for the celebration, it's an exciting time to see old friends and take note of the great facilities, improvements, changes, and programs that are important to today's students of all ages.

I was excited to hear the news of Glenville State grad and long-time BCHS wrestling coach, Sterling Beane, being selected for induction into the National Wrestling Hall of Fame. I can think of no one more deserving or that has contributed more to coaching, mentoring, and encouraging our BCHS athletes to achieve above and beyond. Sterling's accomplishments and accolades over his 50-year career are many and well-deserved. He is a legend among wrestlers and coaches across the state. Growing up in Gassaway, I've had the great privilege of knowing Coach Beane and his family for as long as I

can remember. Along with the late Coach Jack White, he and Sterling looked after the kids in the community as lifeguards at the now-closed swimming pool.

Hundreds of studentathletes owe him a debt of gratitude through teaching, coaching, and driving the athletic bus, which played a great part in kids being able to participate in sports in a rural county. Congratulations Coach Beane. We are so proud and appreciative of what you have done and continue to do for students, athletes, and our citizens in Braxton County and across the State.

Having discussed the possible pitfalls and potential benefits of Amendment 2 on the November ballot last week, it's time to delve into another constitutional change that will be up to voters in November.

Amendment 4. Here is a brief summary: In 1982, the modern West Virginia Administrative Procedure Act was enacted and required the State Board of Education to comply with the rulemaking requirements along with most state agencies. A W.Va. Supreme Court decision found based on the language in this section that provided that the Board supervise state schools,

that the rulemaking authority of the Board was not subject to legislative review. In 1988, the Legislature enacted W.Va. §29B-1-1 to establish an alternative process where the Legislature reviewed but did not authorize Board of Education rules.

Adoption of Amendment 4 would allow the Legislature to bring the Board's rulemaking authority under the purview of the Legislature to an expanded level of oversight.

Amendment 4 would give - for the first time the Legislature the ability to approve, reject or modify policies of the WV State Board of Education. Like Amendment 2, this change gives me great pause for concern. While I do not necessarily agree with every decision made by the State Board of Education or the WV Department of Education, giving the Legislature the last word on all things educational may well be a major overreach. This would give the legislative branch far too much power over an area that I believe should be made by educators and parents, not a partisan legislative body that may have an agenda not in line with those of local boards of education and parents, grandparents, and guard-Please turn to CAPITOL

page 3

Braxton County, WV

DAVY

continued from page 1

they are hand-stripped. "These dogs are never clippered or scissored to achieve the proper groomed look," she said. Westfall continued to note that she bathes her dog "4-6 days" before the show and does "some coat-stripping to make sure he is in good condition." On the day of the show, she does nothing more than run a comb through his fur.

At the actual show, the judge examines the dog and asks it to trot in specific patterns to demonstrate its adherence to the breed standard. The judge checks the coat, skeletal structure, dentition, and looks for any disqualifying features or faults which may appear in coat color or texture, height, and several others. The winner of the breed moves on to group, and the group winner moves on to best in show.

Westfall has shown Davy in seven different states in the past three years. Her dog finished his conformation championship title in Louisville, Kentucky. "We have spent many a night in hotels and surprisingly the dogs love it. Her other dog, Brom Bones, who does not show, accompanies her and Davy on show trips, and she has persuaded her mother to accompany them to take care of her second dog while she and Davy are showing.

These procedures do not always go smoothly, of course. Westfall tells of one incident which she calls "the most embarrassing thing for us personally," which occurred in Lexington, Kentucky. "The show was in an arena with tall walls. Davy and I were in the seats above the main floor. Front row," she said. "I asked him to put his feet up on my knees, but he mistook that as 'jump over the wall.' He landed on a booth set up to sell leashes and toys. No one was hurt, but an 80pound dog crashing down on their booth was being received at Sutton Dr. Seal. a mixture of panic and and Flatwoods in early embarrassment on my part. Davy was just fine and went on to win Best

day.

Although such unfortunate events do happen, Westfall and Davy have been successful in their competitions. This year they are finishing the #3 Owner as Handled Wirehaired Pointing Griffon. This honor comes out of over 100 owner-handled griffons for the year.

Asked why she shows her dog and what rewards she receives aside from her dog's ribbons and accolades, Westfall replied, "I enjoy meeting people and dogs when we go out. There aren't many tangible rewards beyond winning ribbons, but helping preserve and educate about the many breeds out Ratliff, the board apthere is a worthwhile cause.'

GRAND JURY continued from page 1

sented by Deputy Groves. Jessica Ann Taylor was indicted by the grand jury on the charge of aiding escape and other offenses relating to adults in custody or con- ment for Katie Perryfinement. WVSP CPL Lockard, substitute George Jones presented the evidence.

Donald Lee Bowers has been indicted on the elementary, following charges, two Zackary Harrison, subcounts each of burglary, grand larceny, and prohibited person in possession of a firearm, and Putnam, mechanic/bus one count of fleeing with operator, Mark Smyth, reckless indifference. BCSD Deputy Groves, Deputy Jordan, and Deputy Johnson presented the evidence to the grand jury.

was indicted by the grand jury on grand larceny and conspiracy charges. The evidence cilitator, BCMS, and was presented by WVSP CPL F.L. Raynor.

Editor's Note: See additional details pertaining ment between principal to Grand Jury Indictments and supervising aide for in Thursday's Braxton Robin James, Flatwoods. Democrat-Central.

BOARD continued from page 1

Marshall University June Harless Center concerning the instruc-

impulsive on responses to concerns coming into the office, but instead she wants to investigate and get the full story before responding.

Dr. Seal asked about the recent national recognition for the Community In Schools program at Sutton Elementary. Dr. Combs stated the representatives would be the recognition in November.

Dr. Seal also asked for an update on the school safety sign at Frametown. Dr. Wells stated a retired staff member had the controls and was working on getting the sign repaired.

On a motion by Lisa proved the following consent agenda items: minutes of September 20 meeting; transportation requests; payment of bills; and budget transfers and supplements.

The following professional, service and extra-curricular personnel recommendations were approved on a motion by Kevin Gregory: employteacher, Peyton Smith, substitute teacher, Joseph McMillion, mentor, music, stitute aide, Megan Kesling, substitute cus-Nathaniel todian. from bus #30A to bus #37A, Duane Williams, head wrestling coach, BCMS, Amanda Criner, \$1 assistant golf coach, and Danielle Berry, \$1 Michael Edward Neal assistant volleyball coach, BCHS; resignations for Jennifer Miller, WV Virtual School Fa-Diane Allison, substitute teacher; and approval of contract agree-

The board discussed visiting all eight schools for the LSIC presentations. Dr. Combs would work up the schedule for approval at the next meeting.

The board approved all fundraisers as presented on a motion by

be held, used, or transferred for the purposes of such church or religious denomination. Provisions may also be made by general laws for the incorporation of churches or religious denominations.

Citizens'

NEWS

"Amendment No. 4: coming to the school for Education Accountability Amendment"

Summary of Purpose: "The purpose of this amendment/is to clarify that the rules and policies promulgated by the State Board of Education, are subject to legislative review, approval, amendment, or rejection." This amendment would give the legislature final approval of policies and procedures proposed by the State Board of Education.

Full Text of the Amendment:

ARTICLE XII. EDU-CATION. §2. Supervision of

free schools. Subject to the provisions of this section, the general supervision of the free schools of the State is vested in the West Virginia Board of Education which shall perform the duties prescribed by law. Under its supervisory duties, the West Virginia Board of Education may promulgate rules or policies which shall be submit-

of Opposite later that working on not being securing the title to ted to the Legislature for VI of this Constitution. church property, and for its review and approval, the sale and transfer amendment, or rejecthereof, so that it shall tion, in whole or in part, in the manner prescribed by general law. The board shall consist of nine members to be appointed by the Governor, by and with the advice and consent of the Senate, for overlapping terms of nine years. No more than five members of the board shall belong to the same political party, and in addition to the general qualifications otherwise required by the Constitution, the Legislature may require other specific qualifications for membership on the board. No member of the board may be removed from office by the Governor except for official misconduct, incompetence, neglect of duty, or gross immorality, and then only in the manner prescribed by law for the removal by the Governor of state elective officers. The West Virginia Board of Education shall, in the manner prescribed by law, select the State Superintendent of Free Schools who shall serve at its will and pleasure. He or she shall be the chief school officer of the state and shall perform ery day for their service the duties prescribed by law. The State Superin-

CAPITOL continued from page 2

ians for our students. As with Amendment 2 providing the ability to circumvent local control over property taxation, Amendment 4 will likewise diminish the decisionmaking by the State Board of Education and wrest some local control away from local school boards. Everyone needs to assess the possible ramifications of Amendment 4. Handing over the final word on all things educational to one hundred thirty-four legislators may be popular today but no guarantee of your voice will be heard down the road.

Next week, Amendment 1 & Amendment 3.

If you need assistance, please contact me at my home office at: 151Park Street, Gassaway, WV 26624. The phone number is 304-364-8411. For those with Internet access, my legislative email address is: Brent.Boggs@ WVHouse.gov

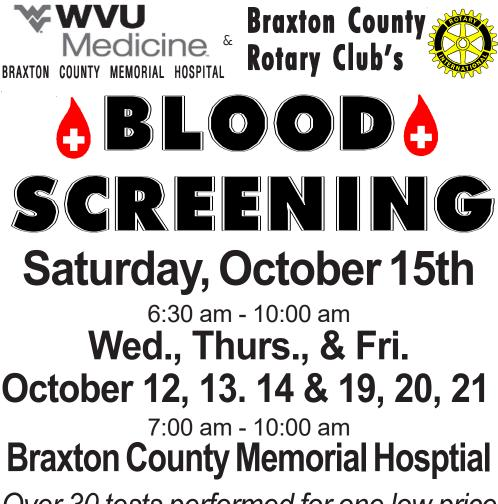
Thank a Veteran evand remember our troops - at home and abroad - and keep them and their families in Board of Public Works as your thoughts and provided by subsection B, prayers. Until next section fifty-one, article week, take care.

Don't Delay! Call Today! Subscribe to the Electronic Versions of the county's newspapers... TWICE each week **Braxton Citizens' News** & Braxton Democrat-Central Get an <u>E-subscription to both</u> Only <u>\$30</u>00 Call 304-765-5193

tendent of Free Schools

shall be a member of the

₩WVU



tional support services reading skills for first volunteers were apand second grade.

She stated she is



from... Central West Virginia Wine, Alexis Sligar, Su-**Outreach Center**

...giving from the heart 37 Little Buffalo Road, Gassaway, West Virginia **304-364-HOPE (4673)**

for with God, all things are possible. Danielle Blair, Patty **New Arrivals:**

- New Load: Poly Iso Insulation 4'x4'x1"
- New Load: Vinyl Flooring
- New Load: 16' treated decking boards
 New Load: 7/17", 1/2" &9/32 OSB
 New Load: Laminate Counter Tops,
- 10' & 12' various colors
- New Load: Pre-Hung Exterior Doors
- New Load: Interior Door Slabs
- New Load White Paint -Satin, Flat, 5 gal & 1 gal
- New Load: Butcherblock Countertops Acacia & Beech
- New Load: T1-11 siding 5/8" & 11/32"
 New Load: ³/₄" Plywood
- New Load: Metal Roofing 8', 12' & 16'
- New Load: Poly ISO Insulation 4'X4" & 4'X81/2'
- New Load: 11/32" Beadboard Siding

Materials available:

- Tub/ShowersWindows, Various sizes
- House Wrap
- Treated Decking
- Mobile Home Doors: 32" & 34"
- Hand Sanitizer 1 L Glass bottles
- Butcherblock Counter Tops Beech Paint 1 gal. Satin White
- Kitchen & Bathroom Faucets
- Flooring Laminate, Vinyl & Underlayment Floor Tile: 12x12, 18x18, 6x24. 12x24
- Tile Setting Materials & Tools
- Fiberglass blow-in insulation machine for rent
- Roofing Shingles
- Toilets
- Wood Frame Mirrors
- Selection of Vanity Tops
- Granite/Stone Slabs
- Door panels (interior)
- Door Knobs
- •Tub/Shower units

Other items too numerous to mention

The Central WV Outreach Center needs clean used oil to heat with this Winter. Please call for details.

CHECK US OUT ON FACEBOOK

@ Central West Virginia Outreach Center We are open Tuesdays & Thursdays 10 am to 6 pm Wednesdays & the 2nd Saturday of each month 9 am to 2 pm

The following parent proved on a motion by Lisa Ratliff: Flatwoods-Aleta Jarrell, Brian White, Alicia White, Amanda D. Gum, Teia san Critchley, Moriah Scher; Burnsville-Alan Strader, Andrea Huffman, India Henline; Little Birch- Brenda Morton, Shayna Belknap; Frametown-McCumbers; and Davis-Armstead, Karen Charles Armstead.

The agenda item for a discussion on pending litigations was tabled as the attorney was unable to make the meeting.

The meeting adjourned at 8:12 pm. The next regular meeting is scheduled for October 18. As always, members of the Braxton County community are encouraged to attend regular board meetings. Anyone wishing to speak as a delegate or with public concerns may do so by signing in up to 15 minutes prior to the start of the meeting.

AMENDMENTS

continued from page 2

Summary of Purpose: "To authorize the incorporation of churches or religious denominations."

Full Text of the Amendment:

Article VI. The Legislature.

§47. Incorporation of religious denominations permitted.

Provisions may be made by general laws for



Over 30 tests performed for one low price

Basic blood profile tests for SAVE 90% ONLY

Optional testing: PSA - \$20; TSH (Thyroid) \$10; Hemoglobin A1c (for Diabetics) \$15; Season Flu* \$20; NEW: Vitamin D **\$25**; Fluad High Dose Flu Shot* **\$65** For accurate results, patients MUST FAST for 12 hours before test...

YOU MUST PRE-REGISTER AND **RECEIVE AN APPOINTMENT**

Call 304-765-5193 or 304-364-1035 to arrange your date and time or for additional information.

* Flu Shots Available Saturday ONLY!

Page 4 October 11, 2022



BITUARIES

James Singleton "Jimmy" James Singleton

"Jimmy", 64, passed away in the early mornn g hours of September 28,

2022 with his wife and daughter by his side.

Jimmy was preceded in death by his parents, Byrne Lee and Betty Singleton and broth-

Jimmy was a funloving person who always had a smile on his face, a joke to tell or a prank to pull. He previously worked for Brooks Run coal mines as a truck driver before he became ill with AML. He fought hard with his wife by his side for almost two years. He was a Baptist by faith. Jimmy enjoyed camping at Gerald Freeman campground with his grandsons and was called Papaw by many of their friends.

by his loving wife, Deb Singleton of Birch River; son, Joe Grogg of Birch River; daughter, Shannon Triplett (Matt) of Sutton; and grandsons, Gavin and Gage Triplett whom he loved dearly; brother, Ronnie Singleton (Wilma) of Tennessee; sister, Donna Perkins of Gassaway; and his faithful companions, Reba and Roxy.

Rest easy Jimmy, we love you and will see you again.

will be held in his honor Saturday, October 22, 2022 from 11 to 1 with wonderful grandma to 5 family.

Truman officiating.

ers please donate to her grandchildren. She the Rosenbaum Family House, 30 Family House Dr. Morgantown, WV 26506 or any animal shelter of your choice.

Greene-Robertson Funeral Home is humbled to be serving the a cookie, she would offer Singleton family.

Online condolences com

Lucinda Belle Rollyson



tober 3, 2022. S h e passed away at home peacefully with her hus-

band by her side. Orval and Dessie Young. She was also preceded Evonne Thompson of Alexandria, VA.

adventure starting with the funeral home. her job at the Pentagon in Washington, DC in her family requests that doearly 20's to going all over nations be made to: Fair-America with her husband and also in Japan. Sharon Craft, 48 Nicholas In every area she lived, Run Rd. Gassaway, WV she continued to hone her cooking skills on the dren's Research Hospiwild game her husband tal, 501 St Jude Pl. Membrought home (anything phis, TN 38105-9959. A memorial service from moose to squirrels). She was a loving wife, Funeral Home is honored excellent mother and a to be serving the Rollyson

funeral immediately fol- grandchildren. She was lowing at Greene-Rob- a creative woman who Bosley, 59, of Burnsertson Funeral Home, loved to make gifts for Sutton with Rev. Linn others- she sewed, knit-Schiefer and Joe Bob ted, and quilted. Her favorite pastime was help-In lieu of flow- ing others and loving on was a member of Fairview Christian Church and loved to listen to and sing Gospel Music. She loved her family and was always sharing. Even in her last days when given it to someone else.

may be sent to: greene- ever remembered by her er-in-law, Dana Perkins. robertsonfuneralhom. husband of 59 years, Lowell Rollyson; her loving daughters, Sharon Cloud of Virginia and Sandra Phipps of Lucinda Belle Rol- Clarksburg, WV; grandlyson, 81, of Gassaway children, Nathan Fox, Siw e n t erra Phipps, Zoe Phipps, home to Andrew Cloud and Rebe with becca Glotfelty; her loving sisters, Imy Clutter and Kathy Engel both of Gassaway and Joyce Ratliff (David) of Wilsie; and several nieces and nephews.

Lucinda's funeral services were held 1:00 pm, Saturday, October 8, 2022 at Greene-Rob-She was born in ertson Funeral Home, Jimmy is survived Wilsie, WV to the late Sutton with Rev. Curt Davis and Rev. Edgar Wade officiating. Interin death by her sister, ment followed at Criner ing Ronnie's wishes to be Cemetery, Wilsie, WV. Visitation was 11:30 am Lucinda led a life of to 1:00 pm, Saturday at Home & Cremation is

In lieu of flowers, the view Christian Church, 26624 or St. Jude Chil-

Greene-Robertson




Online condolences may be sent to: greenerobertsonfuneralhome. com

Citizens

NEWS

Rondle "Ronnie" Lee Bosley

Rondle "Ronnie" Lee ville, WV passed away on October 2, 2022. He was born on January 4,



sley who preceded him in death.

Ronnie was a life-Lucinda will be for- long resident of Braxton County and a Christian by faith. He loved horses, fishing, camping, watching westerns and spending time with his family.


> Those left to cherish his memory are his loving wife: Cathy Jo Carson Bosley; son: Terry Brandon Bosley; daughter: Natoshia Bosley; grandchildren: Thaddeus Bosley, Annaleigh Bosley and Warren Wood; brothers: Charles Eugene Bosley and Mark Bosley (Janet); sisters: Darlene Gray Singleton (Rick), Roberta Faith Bosley and Joyce Rayon Bosley; many nieces and nephews and his beloved dog Macy.

The family is honorcremated.

Stockert Funeral honored to serve the family of Ronnie Bosley.

Ryan Christopher Smith

Ryan Christopher Smith, 31, of Sutton passed away on Friday, October 7, 2022.



outdoors.

In addition to his par-Kira, Brennan and Caydan; brother, Brandon Smith and wife, Christen; sister, Haley Wilson; maternal grandparents, Marka and Sewell Priest; paternal grandparents, "JC" Hamner would during his final days. Sandy and Marion like to express their Smith; and several nieces thanks and apprecia- to Pastor Eric Veltre for and nephews.



It is never too early to learn the importance of a healthy body.

Davis Elementary School Preschool students learn about oral health

The Preschool stu- guage Pathologist, Cladents at Davis Elemen- rissa Mason helped with tary have been learning rotating centers to furabout oral health and ther discuss and explain brushing their teeth healthy choices in Sepalready at school this tember. vear.

Mrs. Singleton ex- room is sponsored plains and demonstrates through class visits the importance of a and supplies by our healthy body through local Gassaway, WV books and hands on Dentist, Dr. Chad Lanactivities and brushing caster throughout the teeth is part of that!

Speech and Lan- thankful for.

Holly Gray Park Trunk or Treat and Drive In Movie event

excited to announce the ily starting at 7:00 P.M. He was born in date for this year's Trunk Bring a chair, blanket, Charleston, WV on July or Treat event! They are or relax in your vehi-, back once again with cle and enjoy "Monster 1 9 9 1 even more fun for the to his family to enjoy! Come mother, out and join them on Cherri Saturday, October 22nd Wilson for Trunk or Treat, of South games and activities and Braxton Community some amazing food from Coalition activities. lina and Jimmy'z Food Truck from 4:00 to 6:00 P.M. Ryan enjoyed fish- then stick around for ing, swimming and being a fun dance party from spot to participate in

6:00 to 7:00 P.M.

Holly Gray Park is Movie for the entire fam-House".

The Preschool class-

year which we are very

The movie is free and being sponsored by Holly Gray Park in partnership with the

Any business, group, church, or individual wishing to reserve a this year's Trunk or They will be ending Treat, please send us

Ryan will be cre- many acts of kindness, mated and a memorial the flowers, the cards, service will be held at a and most especially later date.

Roach Funeral Home, passing. Gassaway, WV.

Words of comfort and the doctors, nurses, www.roachfuneralhome. pital for the care and com.

ents he is survived by his out the evening of fun a message or call 304children, Aidan, Kyan, with a Drive-In Style 644-2828.

Thank you note from the Hamner family

The family of James while a patient there

Special thanks also tion to everyone for the his comforting words during the celebration of life for JC.

Thank you to the the prayers of sympa- Greene-Robertson Fu-Arrangements by thy during his recent neral Home, to the Lloyd brothers for opening Special thanks to and closing the grave, and to all the wonderfond memories may be and staff of Braxton ful neighbors who preextended to the family at County Memorial Hos- pared and brought food

May God bless each attention he received of you.



378 Flatwoods Corner Road Flatwoods, WV 26621

Phone: 304-765-5371 Email: stockert.fh@gmail.com Website: stockertfuneralhome.com

Morgan Mayfield LIC/ Funeral Director

Keith Dancy **Owner/Funeral** Attendant Director

Quin Meador Owner/AP

Charles Lowther Funeral Director

COMMUNITY CALENDAR

BHA hosts 2nd Annual Haunted Trail

You are invited to the Bulltown Historical Association 2nd Annual Haunted Trail on Saturday, October 22, 2022. Less of a scare trail will be held from 5:00 to 7:00 P.M. while a more of a scare trail will be held from 7:00 to 9:00 P.M. There will be a free hot chocolate and goodie bags for the kids. Bring a flashlight as the trail will be dark. For more information, please call the Bulltown Historical Area Museum at (304)452-8170 or email bulltownhistoricalassociation@ gmail.com

••••••• Battle of the Bowls Chili Cook off rescheduled

The Battle of the Bowls Chili Cook Off hosted by Holly Grav Park has been rescheduled for Saturday, October 15th. The event will bestarting at noon. All participants are asked to bring four gallons of chili for guests to taste. Visit www.braxtoncountyfairs.com for rules if you would like to join the competition.

..... **BC Jamboree** October lineup

The Braxton County Jamboree music schedule October features Frank Conn and The Partners on October 7th. October 14th, Willie D and No Regrets. Retro Country on October 21st and Dixie Highway on October 28th. All shows played at the Braxton County Jamboree will be played from 7:00 p.m. to 10:00 p.m. on Friday. Concessions will be available for purchase. No Alcohol Permitted at any event. The Braxton County Jamboree is Handicap-Accessible. For more information and to follow the Braxton County Jamboree please visit Facebook or online at http://braxtoncountyjamboree.WebStarts. com. You may also contact Lena Parsons at (304) 364-5577 or by email at e-mail--lparsons804@gmail.com

The Kanawha Alumni Association will meet on Sunday, October 16th at 1:30 p.m. at the Burnsville Community Building. Members can join telephonically if they prefer; contact an officer for accommodations. ••••••

Revival meeting

Revival meeting at Long Run Baptist Church October 10-14, 7:00 pm each night. Rev. Jo Bob Truman will be bringing the message. Special singing each night. Everyone welcome.

....................... Burnsville Trick or Treat

The Town of Burnsville's Trick or Treat will be held on October 29th 5:30-7:00pm followed by the party in the park with costume contest, cake walk, bonfire, concessions and hayrides. Have a safe and happy Halloween.

••••••• Flatwoods United **Methodist Church Pumpkin Fall Fest**

Come out and enjoy Trick or Treating and have some fun at Flatwoods United Methodist Church Pumpkin Fall Fest on October 29 from 4:00 to 8:00 P.M. Trick or Treat with free snack bags from 5:30 to 7:00 P.M., free face painting , balloon animals and tattoos from 5:00 to 7:00 P.M. There will be nachos and cheese, popcorn and drinks for a small fee.

........................ LEPC meeting

Please be advised that the next meeting of the Braxton County Local Emergency Planning Committee is scheduled on 10/11/22 at 12:00 noon at 3 Girls Dinner Restaurant. Please advise us if you plan to attend. If you have any questions regarding this meeting, please feel free to email at braxtonlepc(a) gmail.com

Garden Salad, Fruit. Thursday 20 Pepperoni Roll, Tomato Soup with Cheddar Cheese, Crackers, Fruit. Friday 21 Meatloaf, Mashed Potatoes with Gravy, Broccoli Casserole, Dinner Roll, Fruit. Monday 24 Chili, Sweet Potatoes, Corn Bread, Fruit. Tuesday 25 Pork BBO Sandwich, Sweet Potato, Fries, Coleslaw, Fruit. Wednesday 26 Garlic Tomato Shrimp Pasta, Garlic Bread, Glazed Carrots, Fruit. Thursday 27 Fall Festival Stuffed Green Peppers, Scalloped Potatoes, Dinner Roll Fruit. Friday 28 Breakfast Bake, Hash Browns, Biscuit, Spiced Apples. Monday 31 Hamburger Steak with Onion Gravy, Mashed

..... Flatwoods Cemetery **Donations 2022**

Potatoes, Glazed Car-

rots, Dinner Roll, Fruit.

Mowing the Flatwoods Cemetery this summer has been a chore since we had so much rain that the grass overdid itself. However we are hoping it has slowed down so that we can call it quits for this season. So far we have had it mowed 10 times. Those who have donated for this 2022 season are: Herb Floyd; George Butcher Family; Dick Bright; Nancy Butcher Fowler; Shirley Lloyd; Marlin Butcher; Greg & David Butcher; Carolyn Butcher Barber; Brian Delaney and Linda Brown. Please keep us in mind for 2023. Thanks again and we greatly appreciate the donations; without them we could not keep going. Any further donations, please send to Linda Brown 1353 Stone Run Rd. Flatwoods, WV 26621. Linda Brown/ Treasurer

••••••••••••••••• Annual Veteran's Day Parade

Central West Virginia Aging Services and C.A.R.E., Inc. is pleased to announce that we will be hosting the Annual Veteran's Day Parade and Reception this year. hunts, activities or We are currently lookfor participants for the Annual Veteran's Day parade which will be held in Gassaway on Friday November 11th. If you or your organization would be interested in participating, please contact Shelly by calling (304)765-3271 or e-mailing sflint@frontier. com

War Ball at Campground or to book your event, long term damage to Interpretive Shelter. please call 304-853-2605 (Open to public). Sunday, October 16: 7:00 8:30am to 4:30pm. A.M. Reveille (Military wakeup). 11:00 A.M. St. Michael's Church Service (Open to public). 2:00 P.M. to 3:00 P.M. of Covid 19 in the US, Break Camp and Return Home.

Citizens'

..................... "The Journey"

"The Journey" of as on line alcohol sales Hope and Restoration skyrocketed. While helps with life-controlling problems that you could be facing on a daily basis. These studies are done in a small group setting that meets each Monday at 6:00 PM. We have taught lessons about Grief, Anger, Committed Couples, and Depression. We are currently starting a class dealing with anxiety, and fear it is a 10-week class. These studies are from the "Living Free" program curriculum and it is a biblically-based study and everyone is welcome to participate. We serve food at 5:30 PM each Monday at 602 Elk Street, Gassaway, WV. We have many areas that we are able to minister to others as well such as the areas of destructive behaviors, negative attitudes, unhealthy relationships, and substance abuse. To register or if you have questions vou can call Pastor Eric Veltre at 304-689-0000.

Always Blessed Connections Co updated pantry days

Always Blessed Connections Co will open our pantry on the 3rd, 4th and 5th (if applicable) Friday of each month from 1pm to 5pm. Fresh produce, pantry staples and now USDA foods available. Feel free to call (912) 398-3244 to ensure you and your family are included in what our pantry is offering.

Public Notice

The Central West Virginia Hunting Dog Association has closed for business, and will no longer host canine events under this club or FEIN # name

Monday through Friday,

.....

Public Sevice

Announcement

both addiction and alco-

hol use are on the rise.

Alcohol sales showed

a tremendous increase

short term alcohol

serious consequences,

the body. Learn more about alcohol addiction and what can be done by visiting: https:// www.narcononnewliferetreat.org/blog/ Since the outbreak signs-that-alcohol-useis-getting-dangerous. html

Page 5 October 11, 2022

...... Addiction Screenings

Narconon can help you take steps to help those suffering from alabuse can have its own coholism. Call today for free screenings or referregular, heavy use of rals. 1-800-431-175.

Death the great mystery

Is dealing with death optional? Do we have a say when we will die, or is it a mystery to mankind? According to Hebrews chapter 9 and verse 27 we find the answer to whether or not death is optional.

Heb 9:27

27 And as it is appointed unto men once to die, but after this the judgment:

Is death a friend or an enemy?

Eccl 7:1

7:1 A good name is better than precious ointment; and the day of death than the day of one's birth.

1 Cor 15:26

26 The last enemy that shall be destroyed is death. What are some problems created by death? Deut 24:19-21

19 When thou cuttest down thine harvest in thy field, and hast forgot a sheaf in the field, thou shalt not go again to fetch it: it shall be for the stranger, for the fatherless, and for the widow: that the LORD thy God may bless thee in all the work of thine hands.

20 When thou beatest thine olive tree, thou shalt not go over the boughs again: it shall be for the stranger, for the fatherless, and for the widow.

21 When thou gatherest the grapes of thy vineyard, thou shalt not glean it afterward: it shall be for the stranger, for the fatherless, and for the widow.

Gen 37:31-35

31 And they took Joseph's coat, and killed a kid of the goats, and dipped the coat in the blood;

32 And they sent the coat of many colours, and they brought it to their father; and said, This have we found: know now whether it be thy son's coat or no.

33 And he knew it, and said, It is my son's coat; an evil beast hath devoured him; Joseph is without doubt rent in pieces.

34 And Jacob rent his clothes, and put sackcloth upon his loins, and mourned for his son many days.

35 And all his sons and all his daughters rose up to comfort him; but he refused to be comforted; and he said, For I will go down into the grave unto my son mourning. Thus his father wept for him.

Luke 16:22-24

22 And it came to pass, that the beggar died, and was carried by the angels into Abraham's bosom: the rich man also died, and was buried;

23 And in hell he lift up his eyes, being in torments, and seeth Abraham afar off, and Lazarus in his bosom.

24 And he cried and said, Father Abraham, have mercy on me, and send Lazarus, that he may dip the tip of his finger in water, and cool my tongue; for I am tormented in this flame.

Are there blessings with death?

Rev 14:13

Burnsville Trick or Treat

.................

The Town of Burnsville will host Trick or Treating on Saturday, October 29th from 5:30 to 7:00 P.M. The party will start at 7:00 P.M. in the park with a costume contest, cake walk, bonfire, concessions and hayrides.

....... **Heaters CEOS** Club sponsors **Community Dinner** Oct. 14

The Heaters CEOS Club will be sponsoring a dinner at the Heaters Community Building on Friday, October 14, 2022 from 4:00 - 7:00 P.M. The money raised will be for the benefit of the Heaters Community Building. The menu will consist of baked ham, fried chicken, meatloaf, mashed potatoes, gravy, scalloped potatoes, sweet potato casserole, corn, peas, green beans, and baked beans along with hot rolls and a variety of salads and desserts. Bottled water, Sodas, and Coffee will be available to drink. We appreciate the volunteers in our community that reach out to help supply food and drinks for these dinners. Plan now to come out and join us for a good meal. We hope to see you there.

Kanawha Alumni Association to Meet **October 16**

Sutton Public Library Annual **Baked Steak Dinner**

Tickets to the Sutton Public Library Annual Baked Steak Dinner fundraiser hosted by Sutton Moose Lodge are available now! The dinner will be held at the Braxton County Middle School from noon to 2:00 P.M. on November 5th. Each dinner donation will cost \$10.00 and cash prizes will be awarded every thirty minutes.

********************** Central WV Riding Club Annual Trail Ride

The Central WV Riding Club will hold its Annual Trail Ride on Sunday October 16 at the home of John and Kathy Given on Sugar Camp Road in Gassaway. The ride will start at 1:00 p.m. Bring a covered dish for the dinner after the ride and enjoy the day of fun of fellowship.

Braxton County Senior Center Food Menu

2% milk served with each meal. Menu subject to change due to food availability. Tuesday 11, Pork Riblet on Bun, French Fries, Coleslaw, Fruit. Wednesday 12 Taco Salad with Chips, Black Beans, Corn, Fruit. Thursday 13 Cheeseburger with Lettuce and Tomato, Baked Beans, Macaroni Salad, Fruit. Friday 14 Great Northern Beans, Beets, Cornbread, Fruit. Monday 17 Beef Vegetable Soup, Cornbread, Broccoli Casserole, Fruit. Tuesday 18 Chicken Alfredo, Broccoli, Garlic Bread, Fruit. public and evening meal Wednesday 19 Cornish for re-enactors. 8:00

.....

BHA hosts 2nd Annual Haunted Trail

You are invited to the Bulltown Historical Association 2nd Annual Haunted Trail on Saturday, October 22, 2022. Less of a scare trail will be held from 5:00 to 7:00 P.M. while a more of a scare trail will be held from 7:00 to 9:00 P.M. There will be a free hot chocolate and goodie bags for the kids. Bring a flashlight as the trail will be dark. For more information, please call the Bulltown Historical Area Museum at (304)452-8170 or email bulltownhistorical association@ gmail.com

•••••• 2022 Burnsville Lake, **Battle Of** Bulltown - Civil War Reenactment Schedule

Friday, October 14: 9:00 A.M. to 1:00 P.M. Kids Day Event. 4:00 P.M. to 10:00 P.M. Open Registration and Camp Set Up. Saturday, October 15: 7:00 A.M. Reveille (Military wakeup). 9:00 A.M. Camps open to public. 10:00 A.M. to 12:00 P.M. Field Tactical for Troops. 12:00 P.M. to 2:00 P.M. Lunch and Rest. 3:00 P.M. Confederates Memorial Service. 5:00 P.M. Camps close to

8653001. We appreciate those who have attended the club throughout the years, and it has been a pleasure to serve our community.

AA - Recovery Meetings

AA - Recovery Meetings will be held on Tuesdays, 7pm at Spruce Grove Church, 44 Spruce Grove Rd., Frametown, WV 26623. Contact: Ed Rollyson 304-435-9333

•••••• Sutton Public Library Create to Donate

Create to Donate drop-in class has restarted! Join us every Thursday from 12:30-2:30pm. All the materials are provided, just show up! No previ-

••••••• Burnsville Public Library Board of Trustees meetings

Burnsville Public Library Board of Trustees meets the second Monday of each month at 5:00 pm at the library. Meetings are open to the public. During the pandemic, if you would like to attend but don't feel out. We could arrange a way for you to attend virtually.

•••••••• Burnsville **Community Center** event bookings

Are you looking for a place to host an event? If so, the Burnsville Community Center is available for bookings. Reasonable rates with or without kitchen.

13 And I heard a voice from heaven saying unto me, Write, Blessed are the dead which die in the Lord events and supported from henceforth: Yea, saith the Spirit, that they may rest from their labours; and their works do follow them.

Rev 21:4

4 And God shall wipe away all tears from their eyes; and there shall be no more death, neither sorrow, nor crying, neither shall there be any more pain: for the former things are passed away.

Rom 6:7

7 For he that is dead is freed from sin.

Phil 1:23

23 For I am in a strait betwixt two, having a desire to depart, and to be with Christ; which is far better:

Why did Paul have confidence in death? 2 Tim 4:6-8

6 For I am now ready to be offered, and the time of my departure is at hand.

7 I have fought a good fight, I have finished my course, I have kept the faith:

8 Henceforth there is laid up for me a crown of Don't forget that our righteousness, which the Lord, the righteous judge, shall give me at that day: and not to me only, but unto all them also that love his appearing.

Since death is certain how do we prepare for it's coming?

2 Kings 20:1

20:1 In those days was Hezekiah sick unto death. ous experience required. And the prophet Isaiah the son of Amoz came to him, and said unto him, Thus saith the LORD, Set thine house in order; for thou shalt die, and not live.

Amos 4:12

12 Therefore thus will I do unto thee, O Israel: and because I will do this unto thee, prepare to meet thy God, O Israel.

John 14:1-4

14:1 Let not your heart be troubled: ye believe in God, believe also in me.

2 In my Father's house are many mansions: if it were not so, I would have told you. I go to prepare a place for you.

3 And if I go and prepare a place for you, I will comfortable attending come again, and receive you unto myself; that where in person please reach I am, there ye may be also.

> 4 And whither I go ye know, and the way ye know. John 14:5-6

5 Thomas saith unto him, Lord, we know not whither thou goest; and how can we know the way?

6 Jesus saith unto him, I am the way, the truth, and the life: no man cometh unto the Father, but by me.

> Sponsor: Church of Christ 742 Elk Street, Gassaway, WV 26624 (minister) Danny Lambey lambey@frontier.com

Page 6 October 11, 2022



COUNTY STORIES

By: JEANETTE RIFFLE

Saturday Spaghetti warm up some left over spaghetti and yeast rolls.

By: Jeanette Riffle

I made spaghetti for our supper Saturday and my mind went back to when Dad cooked on Saturday.

He especially liked making chili or spaghetti when the weather started cooling down. He and Mom would go to the Glenville A & P Store and get what he needed for his recipes. They bought the A & P coffee too, that was ground right up front at the cash register. You bought a bag of coffee beans and ground them in the grinder up front and bagged them up in the bag they came in. That store made you hungry just walking in there and smelling that coffee. Mom sometimes went to town on the Grey Hound Bus on Saturdays when Dad was there to watch us kids. She would bring home 2 or 3 big polks of groceries, just what you could carry on a bus. Of course the bus driver helped her. I remember going with her on that bus. When she took me,

set down at a little table have to wash. in the back and order up an ice cream in a please continue to be little pedestal dish, with safe. A friend called me your choice of ice cream today and said her cousand toppings. We got in had come down with the vanilla ice cream Covid. She was around with chocolate syrup, chopped peanuts and they were sick with altopped with a stemmed lergies but it turned out candied cherry. Some of to be that virus. Thank you older ones probably God, her cousin had been remember that store. vaccinated so her's was a We then headed for the light case. Some folks are 5 & 10 cent store to not getting tested to see look around. I liked their what they have and some Hazel Bishop natural are not staying quarlipstick and Blue Waltz antined long enough. I Perfume, Mom let me have a cousin who told wear lipstick when I was me she tested positive for in 6th grade.

we used to buy are hard have kept up with our to find nowadays. I remember perfumed stationary and pretty flow- against the variant, also. ered hankies to put in a That last booster that we birthday card for friends. got in June really worked I found Evening in Paris on me. I was extra achy Perfume in a Christmas and tired for about 4 catalog that comes in the days afterwards but I will mail before the holidays continue to get the shots. but it is very expensive. Well, it is coming up on bless each of you! supper time, so I will go

I love my micro wave. she headed straight for That makes warming up the Burkhouse Drug so easy and saves on so Store, where you could many pots and pans to

Until next time, someone who thought 10 days after she came Some of those things down with Covid. We vaccines and can get the booster now that protects

Take care and God

Town of Flatwoods Town Council hold September meeting

the Town of Flatwoods They also updated the events that were held Council meeting to council on the program- solely on the property order at 6:33 pm on ming that was sup-September 20 at the Flatwoods Municipal Building. Pledge of Al-Dennis Miller.

🛛 Citizens' 🗖

NEWS

Members present: will be made. Mayor Dale Ball, Treasurer/Recorder Lisa Shawn Brown, Council Members: Brenda Ball, Jake Hamrick, Dennis Miller, Keith Long, and Luke Malensek by phone.

Citizens present: Beth Atkins and Samantha Foster from Sutton Public Library, Danny Smallwood and Lorie Brown.

the minutes from August 16, 2022, meeting. Dennis Miller made the minutes as read. Brenda Ball seconded. All were in favor, the motion carried.

Lisa Hamrick read the Treasurer's Report. motion to approve the report as read. Luke motion carried.

Beth Atkins and ried. Samantha Foster from

Dale Ball called donation to the library. Community Building

Mayor Ball was contacted about by a citilegiance was said by zen that a street light all. Opening Prayer by the fire hydrant at was led by Councilman Flatwoods Elementary keeps going out. A call

The Town of Flatwoods will be holding Hamrick, Police Chief the following events on October 29th: Trunk or Treat 3-4:30, Breck's Bake-Off at 3-7. Townwide Trick or Treat at 5:30 - 7, and a Halloween After Party 7-8.

Dennis and Janice Miller were thanked for mowing around the town building. Luke Malensek was recognized for powerwashing Lisa Hamrick read the Municipal Building.

Dennis Miller made a motion to approve the following new business the motion to approve licenses: Chad's Detailing and Back Road Custom Tee's. Jake Hamrick seconded. All were in favor, the motion carried.

Lisa Hamrick read Dennis Miller made the the bill list; Jake Hamrick made a motion to approve the bill list as Malensek seconded. read. Luke Malensek All were in favor, the seconded. All were in ried. favor, the motion car-

Dennis Miller made the Sutton Public Li- a motion to add lanbrary appeared before guage to the Special the council to thank Events Ordinance All were in favor, the the town for the town's excluding Flatwoods motion carried.

of the Flatwoods Comported by the donation. munity Building. Luke Malensek seconded. All were in favor, the motion carried.

> Keith Long made a motion to accept the terms of the Rite Aid settlement. Luke Malensek seconded. All were in favor, the motion carried.

> Luke Malensek made a motion to pay insurance quarterly with money from the American Plan Rescue Act Funds for FY 2023. Jake Hamrick seconded. All were in favor, the motion carried.

> Luke Malensek made a motion for Charley the Bloodhound to join the Flatwoods Police Department as she trains in search and rescue. Jake Hamrick seconded. All were in favor, the motion carried.

> Dennis Miller made a motion to donate \$400 to the Flatwood Volunteer Fire Department for fire safety program. Jake Hamrick seconded. All were in favor, the motion car-

> Jake Hamrick made a motion to adjourn the meeting at 7:20 p.m. Luke Malensek seconded the motion.

MAGISTRATE COURT

Magistrate Beth Smith

October 3: Cody Montana Lough of Sutton, destruction of property, preliminary hearing waived, transferred to circuit court.

Magistrate David Singleton

September 28: Robert Marsh of Flatwoods, obstructing an officer x4. dismissed. assault. dismissed, battery, dis- x2, dismissed, state to locate victim & will surer were absent so Chapel and the games votions. Margie Crismissed, disorderly con- does not wish to pursue recharge if the victim is there were no reports. start a 6pm. Come out lip closed the meeting duct, dismissed, state charges.

does not wish to pursue charges.

sessed and paid.

of controlled substance missed, state is unable

Hayhurst of Summers-September 29: ville, battery on correc-Julion E. Jursen of tional officer x2, war-Greensburg, PA, speed- rant issued, bond set at ident Betty Carson. ing, no contest plea, \$3000 personal recogfine/court costs as- nizance; Matthew Lyle Russell of French Creek, October 3: Brandie overweight vehicle, no said the pledge to the Leigh Arnett of Napi- contest plea, fine/court flag and Margie Crislip er, fraudulent use of costs assessed and paid; led devotions reading access device x2, dis- Kimberly A. West of a poem "Sign of The missed, conspiracy x2, Parkersburg, fraudulent Times." It was about - a Saturday--- doors with Pat Drake Leader, dismissed, possession use of access device, dis- Bible and TV Guide.

Burnsville CEOS Club meets ty Community Educa- remind them of family. tional Outreach Service Club met September 14, 2022 at the Burns-October 5: Dylan ville Mayor's Office with Diane Hosey.

The meeting was called to order by Pres-Seven members were at one time. present.

The Braxton Coun- a magnet of a clover to Hut, 10am.

ed not well and we hope will be attending the they are feeling better- Weston Area Meeting -Mary O-Dell and Bob- in Elkins on Septembie Bragg.

Shirley Brown passed away. She was is October 20, 2022 at the County President Heaters Community

Braxton County is Those attending hosting the Weston get flowers from club Area Meeting on April for Shirley Brown's 29, 2023. We have a Funeral. date for BINGO on

open at 5 pm at the Shirley Kelley Hostess Secretary and trea- Braxton Jamboree in and Bobbi Bragg De-Health Motivator and support Braxton with prayer. tionships." Listen to meet on September Mayor's office 10am, what each other has to 28th instead of the first the 2nd Wednesday of say. She gave each one of October at the Waffle each month.

Beverley Mon-Several were report- roe and Diane Hosey ber 15.

Achievement Day Building.

Janis Young will

Next meeting will October 22, 2022 be October 12, 2022

located.

WV WIC announces increase in Cash-Value Benefits

West Virginia's Special Supplemental Nutrition Program for Women, Infants, and Children (WV WIC), within the West Virginia Department of Health and Hufor Public Health, announced a monthly increase in Cash-Value ing women (multiple Benefits (CVB) for WV WIC participants. The increase is funded to states by the United States Department of Agriculture's Food and Nutrition Service through a federal continuing resolution.

2022, WV WIC will issue ceive \$25.00. the following increased

Pregnant women (single child) and nonbreastfeeding, postpartum women will receive \$44.00.

Pregnant women of our state continues to

(single child) will receive \$49.00.

man Resources' Bureau women (multiple children) will receive \$73.50.

Partially breastfeed-\$49.00.

feeding and non-breastwomen will receive \$44.00.

Effective October 1, through age five will re-

"The increase in ben-CVB benefits per month: efits prioritizes consistent access to nutritious five. Learn more at dhhr. foods for all WIC participants," said Heidi Staats, ginia WIC program. "As



children) will receive benefits, WIC also provides nutrition counsel-Minimally breast- ing, parenting advice, breastfeeding support, feeding postpartum food assistance and referral support to help families live healthier lives. A child 12 months WIC services are free for pregnant, breastfeeding, and non-breastfeeding postpartum women and children up to the age of wv.gov/WIC.

For additional infordirector of the West Vir- mation regarding the CVB increase, contact your local WIC clinic.

Rollyson family thank you

would like to thank all no longer get to the who helped out LuCinda office. To the Fairview during the final days of Christian Chruch and her journey on earth. Pastor Ed Wade who First to her sisters Kathy supported her in their and Joyce a lot of time prayers. Paul Krosher for several weeks help- who in the middle of ing the care of her. A the night several times special thanks to Louie to help. We wish to Jenkins and Rebecca thank Hospice care Teter who helped dur- especially Heather who ing her final days. They came three times dur-treated her like a moth- ing the last forty-eight er and she loved them. hours. Finally to all of Also Dr. Gillenwater our wonderful neighand her staff for caring bors who volunteered enough to visit her at to help out in any way.

Diane Hosey spoke on County CEOS. "Healthy Family Rela-

You are welcome to County Council will join us at the Burnsville

2022 Burnsville Lake, Battle of **Bulltown Civil War Reenactment**

or have a reenactment and Kanawha Valleys. unit, please contact us.

The Battle of Bulltown was a small skirmish fought during the American Civil War near on October 13, 1863.

In the fall of 1863, William Lowther Jackson, the cousin of Bulltown secretly. He "Stonewall" Jackson, 800 men into central West Virginia to capture the strategic "fort" at

The Rollyson family home when she could

for the 2022 Burnsville looked an important the Greenbrier Valley. Lake, Battle Of Bulltown crossing of the Little Casualties were very -Civil War Reenactment! Kanawha River. The light considering the If you are interested goal was to cut Federal length of the battle. On Aside from nutrition in participating in this communications beevent as a reenactor tween the Greenbrier

The Union garrison of roughly 400 men was commanded by Captain William Mattingly. The Union troops manned Bulltown in Braxton a "fort" of makeshift log County, West Virginia barricades and shallow trenches which can still be seen today.

Jackson approached divided his forces in an led a raiding party of attempt to converge on the Union position from two different directions. The Confederates advanced at 4:30am on October 13. They quickly captured the Federal pickets but failed to take the main garrison by surprise.

The Confederates advanced against the fort and a drawn-out skirmish lasted until about 4:30pm, almost twelve hours after the battle began. Twice, Jackson sent a flag of truce with a demand to in reenacting, contact surrender to which Captain Mattingly replied, "I will fight until Hell Lake, Us Army Corps of freezes over and then Engineers Project Office fight on the ice".

Mark your calendar Bulltown which over- retreated back towards the Union side there were no fatalities. Captain Mattingly was wounded in the thigh and there were some other slight wounds in the Federal camp. The Confederates lost eight killed and a like number wounded.

One civilian, Moses Cunningham, who owned the farm on which the majority of the battle took place, was wounded when he ran out of his house shouting "Hurrah for Jeff Davis."

The battle was the last significant Confederate offensive in West Virginia and the Confederate goals of disrupting the Federal communications were thwarted.

For more information follow the Burnsville Lake, US Army Corps of Engineers Facebook page.

If you are interested Sam Krafft at 304-677-1398 or Burnsville at 304-853-2371 ext. 0, Jackson eventually Museum 304-452-8170





LEGAL NOTICES Braxton Citizens' News, Page 7 October 11, 2022



ADVERTISEMENT

Notice is hereby given that Wolfpen Knob Development Company LLC, 275 Technology Drive, Suite 101, Canonsburg, PA 15317 has a permit on file with the Department of Environmental Protection (DEP) for the surface mining of approximately 98.67 acres and has submitted an application to the DEP, 47 School Street, Suite 301, Philippi, WV 26416-1600, for renewal of Article 3 Permit Number U201592 to construct and operate an underground mine and a preparation plant in the Lower Kittanning seam of coal. The operation is discharging into Laurel Fork of Tate Creek of the Elk River of the Kanawha River and is located 1 miles, northeast of Duck in Birch District of Braxton County, Longitude 80° 55' 40" and Latitude 38° 35' 25" (Coordinates from USGS Topographic Map). Surface of the area associated herewith is owned by: Wolfpen Knob Development Company LLC, 275 Technology Drive, Suite 101, Canonsburg, PA 15317 And the mineral associated here-

with is owned by: Wolfpen Knob Development Company LLC, 275 Technology Drive, Suite 101, Canonsburg, PA 15317

And the mineral within 100 feet of the permit area is owned by: Wolfpen Knob Development Company LLC, 275 Technology Drive, Suite 101, Canonsburg, PA 15317 Surface of the area within 100 feet of the permit area is owned

by: Wolfpen Knob Development Company LLC, 275 Technology Drive, Suite 101, Canonsburg, PA 15317

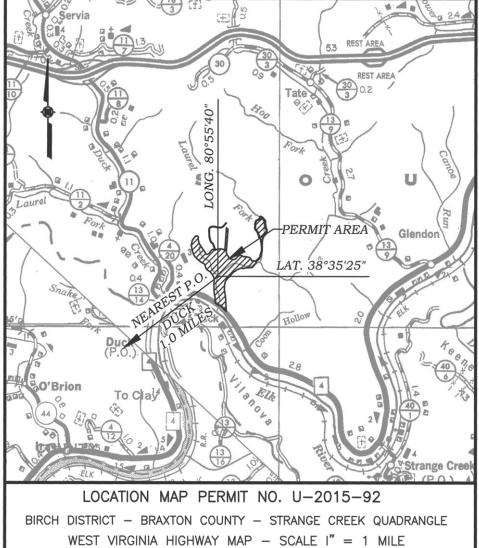
Written comments and/or requests for an informal conference

of the permit renewal application shall identify the applicant and application number and will be received by the Permit Supervisor at the DEP address above until November 17, 2022 or thirty (30) days from the date of final publication. A copy of the application will be available for review until November 17, 2022 or thirty (30) days from the date of final publication in the DEP Regional Office located at the address above and is available at:

http://apps.dep.wv.gov/WebApp/ dep/Search/ePermitting/ePermittingApplicationSearchPage.cfm The above link can be accessed from a computer at all West Virginia public libraries.

DEP Telephone Number: 304-457-3219 Permit Number: U201592

09-27 10-4 - 10-18



NEAREST P.O. WEST 1.0 MILES TO DUCK

NOTICE TO REDEEM 2021-S-00000095 - Braxton County – RELLA B CVETICAN To: OCCUPANT, GILBERT C FRIEND, GLEN H FRIEND, JEAN B FRIEND, CLIFFORD G FRIEND. MARY FRIEND. WILLIAM C GARRETT, ANN W GARRETT REVOCABLE TRUST, MARQUIS GARRETT, WILLIAM C GARRETT C/O LINDA GAR-RETT. MARQUIS GARRETT C/O LINDA GARRETT, ANN W GARRETT REVOCABLE TRUST C/O LINDA GARRETT, or heirs at law, devisees, creditors, representatives, successors, assigns, all unknown heirs, guardians, conservators, fiduciaries, administrators, lienholders, co-owners, other parties having an undivided interest in the delinquent property, and other parties that may have any interest in the subject property

Questions please call 1-888-509-10-11 10-25b 6568 option 2

NOTICE TO BEDEEM

2021-S-0000097 - Braxton County - RELLA B CVETICAN To: CLARENCE HURST HEIRS. JENEVA HURST HEIRS, or heirs at law, devisees, creditors, representatives, successors, assigns, all unknown heirs, guardians, conservators, fiduciaries, administrators, lienholders, co-owners, other parties having an undivided interest in the delinquent property, and other parties that may have any interest in the subject LAH RUTH WESTFALL MARKS PATRICK, ICIE VIOLA ELIZA-BETH WESTFALL, GRACIE MERLE WESTFALL, BERTHA WESTFALL, CHARLES HENRY WESTFALL, LAWRENCE G MARKS, or heirs at law, devisees, creditors, representatives, successors, assigns, all unknown heirs, guardians, conservators, fiduciaries, administrators, lienholders, co-owners, other parties having an undivided interest in the delinquent property, and other parties that may have any interest in the subject property.

DISTRICT SALT LICK

LEY PERRINE, ZELAH MAD-ELINE KNICELEY JOHNSON, LULU DIEU KNICELEY HAM-RICK, GARRETT BEECHER KNICELEY, LOTHROP SUM-MERS KNICELEY, SEWARD GUY KNICELEY, EULA FOREST KNICELEY GIBSON, IZA CO-LUMBIA KNICELEY LUNSFORD. TALL TREES & LAND LLC, M E KNICELY HEIRS C/O SU-SAN LUNCEFORD BAKER, M.F. KNICELY HEIRS C/O LISA JANE LUNCEFORD, or heirs at law, devisees, creditors, representatives, successors, assigns, all unknown heirs, guardians, conservators, fiduciaries, administrators, lienholders, co-owners, other parties having an undivided interest in the delinquent property, and other parties that may have any interest in the subject property.

DISTRICT SALT LICK PARCEL MAP 13K 0009 00003001

You will take notice that RELLA B CVETICAN, the purchaser of tax lien(s) on the following real estate, Certificate of Sale: 2021-S-00000101, KANAWHA LAUREL RUN 16/48 OF 52.5 AC. located in SALT LICK, which was returned delinguent in the name of KNICELY M E HRS. and for which the tax lien(s) thereon was sold by the sheriff of Braxton County at the sale for the delinguent taxes made on the 26th day of October, 2021, has requested that you be notified that a deed for such real estate will be made to him or her on or after April 1, 2023, as provided by law, unless before that day you redeem such real estate. The amount you will have to pay on the last day, March 31, 2023 will be as follows:

Amount equal to the taxes and charges due on the date of the sale, with interest, to March 31, 2023.-\$247.75

Amount of subsequent years taxes paid on the property, since the sale, with interest to March 31, 2023.-\$149.28

Amount paid for Title Examination and preparation of the list to be served and for preparation and service of notice with interest from January 1, 2022 following the sheriff's sale to March 31, 2023 -\$416 88

Amount paid for other statutory costs with interest from following the sheriff's sale to March 31, 2023.-\$180.71

Total Amount Payable to Sheriff - cashier check, money order or certified check must be made payable to The Honorable Lou Dellamea, Sheriff and Treasurer

Cost of Certification of Redemption - cashier check, money order or certified check must be made payable to The Honorable John B. McCuskey, State Auditor.-\$35.00 You may redeem at any time before March 31, 2023, by paying the above total less any unearned

Questions please call 1-888-509-

SETTLEMENT OF ESTATES TO THE CREDITORS AND BEN-FFICIABIES OF THE WITHIN NAMED DECEASED PERSONS: I have before me the proposed final settlement of the estates of the following deceased persons,

VIRGINIA CAROL MORRIS, DECEASED

MARMEL BROWN, DECEASED KEITH R. BELKNAP, DECEASED FRENCH STEPHEN BEANE, DECEASED

ORLANDO LEE RADER, DE-CEASED

NOT APPROVED: None

Any persons having any interest in the estate of such deceased person, may appear before the County Commission at the time and place hereinabove specified and thereupon protect his or her interests as they may appear or else may be forever thereafter barred from asserting such interests.

Given under my hand this the 3rd day of October, 2022. Tamera I., Facemire

Fiduciary Supervisor 10-11b

NOTICE OF FILING OF ESTATES

TO THE CREDITORS AND BEN-EFICIARIES OF THE WITHIN NAMED DECEASED PERSONS: I have before me the estates of the following deceased persons and the accounts of the fiduciaries of their respective estates: DECEDENT: SONJA COOPER FIDUCIARY: AUDY EARL BUR-ROWS

113 PARK STREFT

GASSAWAY, WV 26623 DECEDENT: SHIRLEY JEAN BROWN

FIDUCIARY: CHRISTA BROWN 195 SUMMIT AVE

FRAMETOWN, WV 26624 DECEDENT: MARMEL JANETTE BROWN

FIDUCIARY: JOHN WESLEY BROWN

1555 APPLE ORCHARD CIR-BERKELEY SPRINGS, CLE WV 25411 DECEDENT: PATRICIA JEAN

KUHI FIDUCIARY: DAVID E. KUHL

540 SPRUCE GROVE ROAD FRAMETOWN, WV 26623 DECEDENT: BRENDA ANN

JARVIS FIDUCIARY: KATHY CUTLIP 6343 EXCHANGE RD.

EXCHANGE, WV 26619 DECEDENT: CAROLYN J. MOR-TON

FIDUCIARY: ARTHUR MORTON 4061 ELK RIVER RD.

GASSAWAY, WV 26624

All persons having any claims against the estate(s) of any of the above-named persons whether due or not, are notified to exhibit the same with vouchers thereof, legally verified, to the fiduciary of such deceased persons as shown herein within 60 days from the first publication or on or before the 6th day of December, 2022, otherwise any or all such Claims may by law be excluded from all benefits of said estate(s). All beneficiaries of said estate(s) may appear either before the above-named fiduciary by the date first above shown or thereafter before the Fiduciary Supervisor by the date last above shown to examine said claims and otherwise protect their respective interests.

Given under my hand this the 6th day of October, 2022. TAMERA FACEMIRE

Fiduciary Supervisor 10-1110-18b

LEGAL NOTICE IN THE MATTER OF THE CHANGE OF NAME OF Cole Elizabeth Smith

CASE NO. 22-P-25 This notice that we will, on the 12th day of December, 2022 at 9:30 am , or as soon thereafter as the matter of the Petition may be heard, before the Judge of the Circuit Court of Braxton County, West Virginia, at his office in the Court of said County for the change of name of Cole Smith to the name of Cole Dennison. Cole Smith

IN THE CIRCUIT COURT OF BRAXTON COUNTY. WEST VIRGINIA

STATE OF WEST VIRGINIA, ex rel.

WEST VIRGINIA STATE PO-LICE.

Petitioner.

CASE NO.: 22-P-27 U.S. CURRENCY IN THE AMOUNT OF \$2,112.00 SEIZED FROM WILLIAM CHARLES WRIGHT,

Respondent.

ORDER OF PUBLICATION AND NOTICE OF HEARING

TO ANY CLAIMANT TO THE WITHIN DESCRIBED PROP-ERTY:

You are hereby notified that a petition for forfeiture has been filed in the Circuit Court of Braxton County in the above-styled action which prays for an order of the Court directing forfeiture of the hereafter described property to the State of West Virginia, and vesting ownership of such property in the State of West Virginia. You are hereby notified that all persons having a claim upon said property, either as owner, lien holder or holder of a security interest, have a right to file such claim clearly stating the identity of the claimant; the nature of the claim; and an address where the claimant can be served with legal process. Such claim must be filed in writing with Jasmine R.H. Morton, Prosecuting Attorney for Braxton County at P.O. Box 118, Sutton, West Virginia 26601 no later than the 15th day of November, 2022.

1. The property seized and sought to be forfeited in this action is:

(A) \$2,112.00 in U.S. currency. You are hereby notified you have the right to file an answer to this Petition, setting forth your title in, and right to possession of, the property, within thirty days of this order and notice. If you fail to file an answer, a final order forfeiting the property to the State will be entered, and such order is not subject to appeal.

You are further notified that a hearing has been set in this matter for the 12th day of December, 2022 at 10:45 a.m. in the Circuit Court of Braxton County, at the Braxton County Courthouse, 300 Main Street, Sutton, West Virginia.

10-04 10-11b

PUBLIC NOTICE

Sue Ann Rutherford, Braxton County Clerk, hereby gives notice that in compliance with WV Code 3-4A-13(b), the members of the Braxton County Commission and the Board of Ballot Commissioners will convene at 1:00PM on Friday, October 21st, 2022 at the office of the Clerk, in the County Courthouse. located at 300 Main Street, Sutton, WV to inspect the Ballots, Vote Recording Devices, and Tabulating Equipment to be used during the October 26" through November 3'd Early Voting period and for the November 8" General Election. This examination is open to any candidate, one representative of each

political party on the ballot, and the public. Sue Ann Rutherford

Braxton County Clerk 10-11b

ACCEPTING SEALED BIDS

The Town of Sutton is currently accepting sealed bids on a 2007 Crown Victoria, VIN #2FAFP-71W07X106631. Vehicle is being

sold as is and where is. The Town

of Braxton County.-\$994.62

interest.

County Collections Division, ing 1, Room W-114

6568 option 2 10-11 10-25b NOTICE OF PROPOSED

1900 Kanawha Blvd East, Build-Charleston, West Virginia, 25305.

Return to: WV State Auditor's Office.

DISTRICT OTTER

MAP 7N PARCEL 0020 00003001

You will take notice that RELLA B CVETICAN, the purchaser of tax lien(s) on the following real estate. Certificate of Sale: 2021-S-00000095, BUFFALO 5/7 OF 22.75AC, located in OTTER, which was returned delinguent in the name of FRIEND GILBERT C ET AL, and for which the tax lien(s) thereon was sold by the sheriff of Braxton County at the sale for the delinquent taxes made on the 26th day of October, 2021, has requested that you be notified that a deed for such real estate will be made to him or her on or after April 1, 2023, as provided by law, unless before that day you redeem such real estate. The amount you will have to pay on the last day, March 31, 2023 will be as follows:

Amount equal to the taxes and charges due on the date of the sale, with interest, to March 31, 2023.-\$169.90

Amount of subsequent years taxes paid on the property, since the sale, with interest to March 31, 2023.-\$73.83

Amount paid for Title Examination and preparation of the list to be served and for preparation and service of notice with interest from January 1, 2022 following the sheriff's sale to March 31, 2023.-\$421.64

Amount paid for other statutorv costs with interest from following the sheriff's sale to March 31, 2023.-\$130.71

Total Amount Payable to Sheriff cashier check, money order or certified check must be made payable to The Honorable Lou Dellamea, Sheriff and Treasurer of Braxton County.-\$796.08

Cost of Certification of Redemption - cashier check, money order or certified check must be made payable to The Honorable John B. McCuskey, State Auditor.-\$35.00 You may redeem at any time before March 31, 2023, by paying the above total less any unearned interest.

Return to: WV State Auditor's Office.

County Collections Division. 1900 Kanawha Blvd East, Building 1, Room W-114 Charleston, West Virginia, 25305.

property DISTRICT OTTER PARCEL MAP 9999 0129 0001

You will take notice that RELLA B CVETICAN, the purchaser of tax lien(s) on the following real estate, Certificate of Sale: 2021-S-00000097, 29AC OG TRIPLETT, located in HURST CLARENCE & JENEVA, which was returned delinguent in the name of, and for which the tax lien(s) thereon was sold by the sheriff of Braxton County at the sale for the delinquent taxes made on the 26th day of October, 2021, has requested that you be notified that a deed for such real estate will be made to him or her on or after April 1, 2023, as provided by law, unless before that day you redeem such real estate. The amount you will have to pay on the last day, March 31, 2023 will be as follows:

Amount equal to the taxes and charges due on the date of the sale, with interest, to March 31, 2023.-\$100.47

Amount of subsequent years taxes paid on the property, since the sale, with interest to March 31, 2023.-\$6.33

Amount paid for Title Examination and preparation of the list to be served and for preparation and service of notice with interest from January 1, 2022 following the sheriff's sale to March 31, 2023.-\$405.89

Amount paid for other statutory costs with interest from following the sheriff's sale to March 31, 2023.-\$287.14

Total Amount Payable to Sheriff cashier check, money order or certified check must be made payable to The Honorable Lou Dellamea, Sheriff and Treasurer of Braxton County.-\$799.93

Cost of Certification of Redemption - cashier check, money order or certified check must be made payable to The Honorable John B. McCuskey, State Auditor.-\$35.00 You may redeem at any time before March 31, 2023, by paying the above total less any unearned interest.

Return to:

WV State Auditor's Office. County Collections Division, 1900 Kanawha Blvd East, Building 1, Room W-114 Charleston, West Virginia, 25305. Questions please call 1-888-509-10-11 10-25b 6568 option 2

NOTICE TO REDEEM

2021-S-00000100 - Braxton County - RELLA B CVETICAN To: ROBERT BURTON WEST-FALL AKA R B WESTFALL, EU-

MAP 13H 0003 00003001

You will take notice that RELLA B CVETICAN, the purchaser of tax lien(s) on the following real estate, Certificate of Sale: 2021-S-00000100, 4/5 OF 34AC PUZZLE RUN, located in SALT LICK, which was returned delinquent in the name of WESTFALL R B HRS, and for which the tax lien(s) thereon was sold by the sheriff of Braxton County at the sale for the delinguent taxes made on the 26th day of October, 2021, has requested that you be notified that a deed for such real estate will be made to him or her on or after April 1, 2023, as provided by law, unless before that day you redeem such real estate. The amount you will have to pay on the last day, March 31, 2023 will be as follows:

Amount equal to the taxes and charges due on the date of the sale, with interest, to March 31, 2023.-\$318.53

Amount of subsequent years taxes paid on the property, since the sale, with interest to March 31, 2023.-\$217.80

Amount paid for Title Examination and preparation of the list to be served and for preparation and service of notice with interest from January 1, 2022 following the sheriff's sale to March 31, 2023.-\$394.90

Amount paid for other statutory costs with interest from following the sheriff's sale to March 31, 2023.-\$128.57

Total Amount Payable to Sheriff cashier check, money order or certified check must be made payable to The Honorable Lou Dellamea, Sheriff and Treasurer of Braxton County.-\$1,059.80

Cost of Certification of Redemption - cashier check, money order or certified check must be made payable to The Honorable John B. McCuskey, State Auditor.-\$35.00 You may redeem at any time before March 31, 2023, by paying the above total less any unearned interest.

Return to:

WV State Auditor's Office, County Collections Division. 1900 Kanawha Blvd East, Building 1, Room W-114 Charleston, West Virginia, 25305. Questions please call 1-888-509-10-11 10-25b 6568 option 2

NOTICE TO REDEEM

2021-S-00000101 - Braxton County - RELLA B CVETICAN To: MELVINA ETNEY KNICE LEY AKA M E KNICELEY, M E KNICELY, NETTIE KNICE-

which shall be presented to the County Commission of Braxton County, West Virginia, at the courthouse thereof, in the city of Sutton, on the 21st day of October. 2022 at 9:00 o'clock a.m.. which settlements I have either approved or have not approved as indicated below:

APPROVED: ELSIE SHREVES DECEASED

10-4 10-11p Petitioner

of Sutton reserves the right to refuse any and all bids. Please submit sealed bids to the Town of Sutton, PO Box 366, Sutton, WV 26601 no later than 4:00 pm on Tuesday, October 25, 2022. If you have any questions or concerns, feel free to contact our office at 304-765-5581 10-11 10-18b



American Legion Corvette Giveaway

and wires, a new fuel filter

being driven enough. In

brakes, oil change and filter.

WV vehicle inspection and

sticker. The car does have

will be won "as is." The cur-

rent owner and the Ameri-

The care does pass the

In 2021 the transmis-

Would you like to win and heater programmer to or with the car. a Chevrolet Corvette? The was updated; a new ther-American Legion Braxton mostat, a new electronic Post 33 offers a way for distributor, new spark plugs veterans.

How? To claim your and oil change. chance you need to be a member of the American sion was rebuilt due to not Legion or the Legion's Ladies Auxiliary or the Sons 2022 - new front and rear of the Legion.

Are you a veteran, a veteran's spouse or a son or grandson of a veteran? has a current inspection We will need proof of service and see an honorable some minor problems so it discharge.

Maybe you are already a member, if so or if you join can Legion will not be held now, you will be given a free responsible or liable for chance if your dues are paid anything that may happen your own Corvette. by December 4.

Here's the Corvette gifted to the American Legion to be given away.

First of all, it is a 1993 model, soon to be 30 years old. It has a hatchback with a removable see-through hardtop. The rims are from a Z06 Corvette. The car currently has 63,000 miles.

Lots of updates were done in 2020 - four new tires. The air conditioning

To have a free chance at winning this Corvette, here is how to join the American Legion Braxton Post 33.

Just attend the November 7 or December 4 meetings of Braxton Post 33, 7 p.m. at the Braxton County Senior Citizens Center.

Or you could come to the officers' meetings on Wednesdays, Oct. 12 or Nov. 16 at the Senior Center at 10 a.m. in the Veterans' Room.

Join the American Legion now to have a free chance at winning a soughtafter car. You could have

Joseph Pettit Art Exhibit Weekdays in October from 4:00 - 6:00 P.M. Free picture giveaway on October 28th Visit the **Tiny Sparrow Art Studio**

Citizens NEWS

Central WV Riding Club holds regular monthly horse show

ing Club held its regularly monthly horse show on Saturday, September 24, 2022 at Holly Gray Park in Sutton. Several exhibitors and spectators were on hand for the event. The following is a list of the classes and their winners:

Lead Line: (1) Payton Mace—Dragon in the Dollars, (2) Vivian Bruffey--Gracie, (3) Coleson Wilfong-Erins High Cotton, (4) Ella Huffman—Charlie Brown, (5) Pax Perrine-Miss Mickey, (6) Briar Rexroad--Buttercup

Open Halter or In Hand Class: (1) Tracy McCoy—Double K Blue By You, (2) Sophie Bennett—Gold Digger, (3) Haven Bland--Finally, (4) Katy Hall--Bearcuta, (5) Allison Farrell-Madigan, (6) Madison Hall--Dolly

48" and Under Halter or In Hand Class: (1) Vivianne Bruffey--Ghost, (2) Maddox Huffman--Huck, (3) Payton Mace-Willow/ Aria, Ethun Mace-Kiwi, (5) Port Perrine-Miss Mickey, (6) Ellie Huffman-Charlie Brown

Pee Wee Pole Bending: (1) Natalie Tanner--Fury, (2) Jody Blankenship--Whiskey

Youth Pole Bending: Jo Ferguson--Camille, (2) Lillie Fitzwater--Skippy, (3) Elizabeth Cunningham—Drifter, (4) Sarah Dudley—Make It Rain

Pole Bending Open: (1) Garalea Fulks--Smarty, (2) Amber Frame--Wyatt, (3) Leanna Blankenship--Brandy, (4) Jo Ferguson--Flame, (5) Elizabeth Cunningham--Drifter,

Pee Wee Barrels: (1) Jamie Sinclair-Flame, (2) Landon James--Patches, (3) Easton Westfall—Corelynn, (4) Jody Blankenship-Whiskey

Open Barrels: (1) Zach Sinclair--Chloe, (2) Jo Ferguson--Camille, (3) Jo Ferguson—

The Central WV Rid- Chloe, , (4) Jo Fergu- (5) Elizabeth Cunning- Francis—Drummer Boy son--Flame, (5) Amber ham-Smoke, (6) John Frame--Wyatt, (6) Nata- Childers--Maximas lie Tanner--Fury

> Ferguson--Camille, (2) Lillie Fitzwater--Skippy, (3) Sarah Dudley— Childers--Maximas

\$100.00 Barrels: (1) Zach Sinclair--Chloe, (2) Lillie Fitzwater--Skippy, (3) Garalea Fulks-Smarty

Open Trail: (1) Sandy Hayes-Ruby Two Socks, (2) Wilma Underwood—Hide N Seek Olena, (3) Meredith Murphy-Vegas, (4) Gavin Lindenthal—Sharky, (5) Elizabeth Cunningham--Drifter, (6) Natalie Tanner--Fury

Stick Horse: Coleson Wilfong-Coco, Olivia Wilfong-Honey, Maddox Huffman-Huck, Ellie Huffman-Charlie Brown, Jaycob Bruffey-Bleuberry, Hamric--April Cleve Lynn Westfall--Dino

Pee Wee Walking, Pacing or Racking: (1) Haven Bland--Duke, (2) Ella Groff--Ryker, (3) Landon James--Fancy, (4) Heath Groff--Denali, (5) Emylee Jordan--Fancy

Juvenile Open Pleasure: (1) Madison Hall--Bearcuta, (2) Jo Ferguson—JT Superstar, (3) Lila Fitzwater-Ranger, (4) Jayla Hamric--Lightning, (5) Maggie Meadows--Queen, (6) Grace Jordan--Blaze

Slow Pace: (1) Larry Wilson-Saddle Tramp, (2) Luke Smith--Stripes, (3) Kim Miller--Fireball, (4) Lorrie Smith-Jumbo Jett

Pee Wee Pony (6) Jo Ferguson--Camille Pleasure: (1) Landon James—Patches, (2) Jody Blankenship-Whiskey, (3) Payton Mace-Willow/Aria, (4) Kenzie Lockard—Lil Bit Juvenile Pleasure: (1) Madison Hall--Bearcuta, (2) Lila Fitzwater--Ranger, (3) Jayla Hamric--April, (4) Madison Duffield--Rock,

Open Driving: (1) Youth Barrels: (1) Jo Port Perrine-Miss Mickey

Style Pace: (1) Luke Smith--Stripes, (2) Kim Make It Rain, (5) John Miller--Fireball, (3) Larry Wilson—Saddle Tramp, (4) Lorrie Smith-Jumbo Jett

Pee Wee Pleasure: (1) Haven Bland--Finally, (2) Ella Groff--Ryker, (3) Landon James-Patches, (4) Natalie Tanner—Fury, (5) Easton Westfall—Corelynn, (6) Kenzie Lockard—Lil Bit

Double Rider: (1) Danny Gross & Karen Westfall--Cyanide, (2) Amanda Shafer & Pat Shafer-Smok-E-Robinson, (3) Haven Bland & Lola Brown--Duke, (4) Sierra Groff & Tre Jordan—Apple Jack, (5) David Jordan & Maggie Meadows—Queen, (6) Davis-Sonic, Vivianne Sarah Dudley & Jayla

Country Pleasure Two Face, Port Perrine- Rack: (1) Eric Johnson-Beams on Parole, (2) Savanna Moore-Great America Blowout, (3) Amber Byrd—Cuervo Gold, (4) Robin Meadows-Viper, (5) Gretta

Egg and Spoon: (1)

Jo Ferguson—JT Su-Frame--Sampson, (3) Rain, (4) Jayla Hamric--April, (5) Lila Fitzwater-Hall--Bearcuta

Mandy Shafer—Smok-E-Robinson, (2) Olivia Patterson-Ruby Two Socks, (3) Courtney Stalnaker—We Are Bama, (4) Lola Brown--Duke, (5) Samantha Frame--Sampson, (6) Amber Byrd-Cuervo Gold

Western Pleasure: Eyed Hillbilly Girl (1) Meredith Murphy--Vegas, (2) Sarah Dudlev—Make It Rain, (3) Jo Ferguson--Flame, (4) Elizabeth Cunningham--Drifter, (5) Wilma Underwood—Hide N Seek Olena, (6) Lillie Fitzwater--Skippy Country Fast Pace:

(1) Luke Smith--Stripes, (2) John Given-Peach Cobbler, (3) Larry Wilson—Saddle Tramp, (4) Eric Johnson—Draco, (5) Kathy Given—Cruze, (6) Lorrie Smith—Jumbo Jett

Plantation Pleasure Lite Shod Specialty: (1)



Lillie Fitzwater with Skippy in Youth Barrels.



Meredith Murphy with Vegas in Youth Barrels.

Savanna Moore-Cadillac Chromed Out

Open Pleasure: (1) perstar, (2) Samantha Eric Johnson-Flashy Blue Eyes, (2) Harley Sarah Dudley-Make It Mace-I'm Armed & Charmed , (3) Amber Byrd—Cuervo Gold, (4) -Ranger, (6) Madison Olivia Patterson-Ruby Two Socks, (5) Savan-Ladies Pleasure: (1) na Moore—Bella of the Ball, (6) Courtney Stalnaker—We Are Bama

Men's Pleasure: (1) Pat Shafer-Smok-E-Robinson, (2) Harley Mace—I'm Armed & Charmed, (3) Danny Gross—Cyanide, (4) Hunter Lipps—Blue

Gaited Western Pleasure: (1) Savanna Moore—Great American Blowout, (2) Eric Johnson—Flashy Blue Eyes, (3) Harley Mace—I'm Armed & Charmed, (4) Amber Byrd-Cuervo Gold, (5) Olivia Patterson-Ruby Two Socks, (6) Lola Brown--Duke

Juvenile Walking Pacing or Racking: (1) Gavin Lindenthal--Kentucky, (2) Jayla Hamric--April, (3) Lila Fitzwater--Ranger, (4) Elizabeth Cunningham--Smoke, (5) Maggie Meadows--Queen, (6) Sophia Bennett—Gold Digger

Walk Trot Open: (1) Jo Ferguson--Flame, (2) Sarah Dudley-Make It Rain, (3) Lillie Fitzwater--Skippy, (4) Allison Farrell--Madigan, (5) Jayla Hamric--Drifter, (6) Wilma Underwood-Hide N Seek Olena

Spotted Horse Pleasure: (1) Eric Johnson-Make America Great Again, (2) Harley Mace-I'm Armed & Charmed (3) Danny Gross, (4) Veronica Frame-Billie Jean, (5) Allison Ferrell-Madigan, (6) Maggie Meadows--Queen

Open Fast Pace or Rack: (1) Kathy Given--Cruze, (2) Eric Johnson--Draco, (3) John Given-Peach Cobbler, (4) Larry Wilson-Saddletramp, (5) Lorrie Smith—Jumbo Jet


Trail Pleasure Rack: (1) Amber Byrd-Cuervo Gold, (2) Savanna Moore-Bella of the Ball, (3) Gretta Francis-Drummer Boy, (4) Gavin Lindenthal--Kentucky

Jack Benny and Lucille Ball: (1) Harley Mace—I'm Armed & Charmed, (2) Amber Byrd-Cuervo Gold, (3) Veronica Frame-Billie Jean, (4) Allison Farrell--Madigan






Peyton Mace and Harley Mace with Dragon in the Dollars accepting her first place trophy in Leadline.



Ellie Huffman with Charlie Brown in 48" and Under Halter Class.



Kenlynn Hayes with Drifter in Egg and Spoon.




Jody Blankenship with Whiskey in Pee Wee Barrels.




Port Perrine with Miss Mickey in 48" and Under Halter Class

Leanna Blankenship with Brandy in Open Poles.



Jayla Hamric with Lightning in Egg and Spoon.



Larry Wilson on Saddle Tramp and Kathy Given on Cruze in Country Fast Pace.

Page 9





October 11, 2022



Mountaineer Food Bank Volunteers tackle Gassaway beautification project



a bright and sunny Improvement Council Thursday, volunteers from Mountaineer Food Dittman deserve gold Bank descended upon stars. the Town of Gassaway.

Starting at 8:00 ers from the Mountainthe town with their smiles.

According to Herb Cogar who headed the trash pick up crew: "They painted, cut and streets and of course, picked up trash around town. And they were cheerful on top of everything else. I was Squires of MFB, who coordinating the proj-

On September 28, ect, and Gassaway Area Rocky Nutter and Lori

"You should've seen it: there were A.M. about fifty work- MFB workers, down on hands and knees, eer Food Bank covered digging weeds and dirt out of the cracks on the good works and bright sidewalk with screwdrivers. It was a sight to behold. We picked up about two pick up loads of trash."

As a thank you, pulled weeds, swept the Gassaway volunteers brought a variety of foods for lunch for the workers. Kathy Pletcher headed that team, calling on folks to bring impressed. Sharon their favorite dishes to share. "It was amazwas instrumental in ing," she said. "Not one person I called said no."

Gassaway looks done.

great and everyone was

It is amazing what complimentary of the can be accomplished appearance of the town when a community of and grateful for the great folks work toworkers and the work gether.









Volunteers took on a multitude of projects that include painting, repairs, and of course cleaning up the Town of Gassaway.









Report for BRAXTON COUNTY COMMISSION Over \$50.00 -

		- i	Report for BRAXTON COUNTY COMMIS	SION Over \$50.00
LEGAL	NOTICE		Fund: 001 GENERAL FUND COUNTY	COMMISSION
			QUILL CORP	855.49
Braxton Citi	zens' News, Page 10		WV ASSOCIATION OF COUNTIES	470.00
Octo	ber 11, 2022		WV PERS	3,918.00
	501 11, 2022		CO COMMISSION ASSOC OF WV	100.00
			TCM/VISA	1,120.22
en that the following described tracts or lot	s of land in the County of Braxton have been c	ertified by the Auditor of the	HEATHER HARDWAY	164.28
a to G. Russell Rollyson, Jr., Deputy Comm	issioner of Delinguentand Nonentered lands of s	aid County, for sale at public	LISA MACE GODWIN	418.96
will be offered for sale by the undersigned	Deputy Commissioner at public auction in the E	Braxton County Commission	FIFTH THIRD BANK	428.17
9:00 AM in the morning, on the 20th day of	October 2022.	2	PAYROLL CLEARING A/C	37,454.82
described below, will be sold to the highest	bidder. The payment for any tract or lot purcha	sed at a sale shall be made	AGGREGATE	147,534.09
order payable to the sheriff of the county an	d delivered before the close of business on the d	lay of the sale. If any of said	GENERAL FUND COUNTY C	LERK
unsold following the auction, they will be s	ubject to sale by the Deputy Commissioner with	out additional advertising or	CASTO & HARRIS INC 3,619.88	
deputy commissioner sale may include trac	ts or lots remaining unsold from a previous aucti	on not required by law to be	QUALITY PRINTING	57.98
scribed for this subsequent auction of thos	e same tracts and lots. All sales are subject to the	ne approval of the Auditor of	QUILL CORP	2,590.02
rginia.			TAMERA FACEMIRE	200.66
			WV PERS	4,649.98
AME1/NAME 2 DESCRIPTION		DISTRICT	SEAL A CARD	124.00
			WV ASSOC. OF CO. CLERKS	500.00
SOWLING GREEN COAL & LAND CO	25AC COAL ELK	BIRCH	TCM/VISA	392.00
SOWLING GREEN COAL & LAND CO	COAL 3.9 AC WTS STEER CREEK	BIRCH	BRAXTON COUNTY CLERK	253.92
SOWLING GREEN COAL & LAND CO	COAL 4.62 AC WTS STEER CK	BIRCH	FIFTH THIRD BANK	780.50
SOWLING GREEN COAL & LAND CO	COAL 16.66 AC BIRCH	BIRCH	COMPILED TECHNOLOGIES	1,473.29
DEAN BILL C	1/2 OF 8AC OG BIRCH	BIRCH	PAYROLL CLEARING A/C	70,356.16
ONES ROMIE HRS	1/12 OF 6.87AC OG WEST FORK	BIRCH	AGGREGATE	179,146.85

Notice is hereby given that the following described tracts or lots of land in the County of Braxton have State of West Virginia to G. Russell Rollyson, Jr., Deputy Commissioner of Delinquentand Nonentered auction. The lands will be offered for sale by the undersigned Deputy Commissioner at public auctio Room beginning at 9:00 AM in the morning, on the 20th day of October 2022.

Each tract or lot as described below, will be sold to the highest bidder. The payment for any tract or I by check or money order payable to the sheriff of the county and delivered before the close of business. tracts or lots remain unsold following the auction, they will be subject to sale by the Deputy Commiss public auction. The deputy commissioner sale may include tracts or lots remaining unsold from a prev readvertised and described for this subsequent auction of those same tracts and lots. All sales are su the State of West Virginia.

the State of Wes	I described for this subsequent auction of those sa t Virginia.			TAMERA FACEMIRE WV PERS SEAL A CARD WV ASSOC. OF CO. CLERKS TCM/VISA BRAXTON COUNTY CLERK FIFTH THIRD BANK COMPILED TECHNOLOGIES PAYROLL CLEARING A/C AGGREGATE	2,590.02 200.66 4,649.98
CERT YEAR NO SOLD	NAME1/ NAME 2 DESCRIPTION	25AC COAL ELK COAL 3.9 AC WTS STEER CREEK COAL 4.62 AC WTS STEER CK COAL 16.66 AC BIRCH 1/2 OF 8AC OG BIRCH 1/12 OF 6.87AC OG WEST FORK 1/24 OF 33AC COG WEST FORK .07AC U MILL CREEK 1/7 OF 61.75 AC COAL COWSKIN WOLF PEN 1/3 OF 1AC 1/4 OF 1/12 OF 52AC OG WEST FORK 1/4 OF 1/24 OF 33AC COG WEST FORK 1/4 OF 1/24 OF 33AC COG WEST FORK 1/4 OF 1/28 DE LCO ADD 120 X 24 3 X 123 5 X	DISTRICT	SEAL A CARD WV ASSOC. OF CO. CLERKS	124.00 500.00
044954 2019	BOWLING GREEN COAL & LAND CO	25AC COAL ELK	BIRCH	TCM/VISA	392.00
044955 2019	BOWLING GREEN COAL & LAND CO	COAL 3.9 AC WTS STEER CREEK	BIRCH	BRAXTON COUNTY CLERK	253.92
044956 2019	BOWLING GREEN COAL & LAND CO	COAL 4.62 AC WTS STEER CK	BIRCH	FIFTH THIRD BANK	780.50
044957 2019	BOWLING GREEN COAL & LAND CO	COAL 16.66 AC BIRCH	BIRCH	COMPILED TECHNOLOGIES	1,473.29
044958 2019	DEAN BILL C	1/2 OF 8AC OG BIRCH	BIRCH	PAYROLL CLEARING A/C	70,356.16
044959 2019	JONES ROMIE HRS	1/12 OF 6.87AC OG WEST FORK		AGGREGATE	179,146.85
044960 2019 044961 2019	DEAN BILL C JONES ROMIE HRS JONES WILLIAM R LAWRENCE LEONARD L MORRIS JAMES J PRICE MARLENE G RODERICK BONNIE RODERICK BONNIE RODERICK BONNIE BLAKE BERDARD N. KOR MYRTLE E (1987)	1/24 OF 33AC COG WEST FORK .07AC U MILL CREEK			
044962 2019	MORRIS JAMES J	1/7 OF 61.75 AC COAL COWSKIN	BIRCH	QUILL CORP	937.66
044963 2019	PRICE MARLENE G	WOLF PEN 1/3 OF 1AC		WV PERS	2,453.24
044964 2019 044965 2019	RODERICK BONNIE BODERICK BONNIE	1/4 OF 1/12 OF 52AC OG WEST FORK 1/4 OF 1/48 OF 23 75AC OG MUD LICK	BIRCH	WV ASSOC OF CIRCUIT CLERKS QUILL CORP WV PERS SUSAN LEMON SOFTWARE SYSTEMS, INC FIFTH THIRD BANK PAYROLL CLEARING A/C AGGREGATE	272.21 52.00
044966 2019	RODERICK BONNIE	1/4 OF 1/24 OF 33AC COG WEST FORK	BIRCH	FIFTH THIRD BANK	388.57
044967 2019	BODERICK BONNIE	1/4 OF 1/48 25AC COG BIRCH		PAYROLL CLEARING A/C	74,796.62
044968 2018	BLAKE BERNARD N &/OR MYRTLE E (18BT) OPERTIES LLC (2019)	LT 13 BLK 29 B I CO ADD 120 X 24.3 X 123.5 X	04.2 DOMINOVILLE		
044969 2018	BLAKE BERNARD N &/OR MYRTLE E (18BT) PPERTIES LLC (2019)	LT 12 BLK 29 B I CO ADD 120 X 40	BURNSVILLE	CASTO & HARRIS INC QUALITY PRINTING	3,154.83 135.69
	DYER LAWRENCE ET AL	PT LT 8 WEST COBERLY ADD 14.1 X 16 X 20 X 30 X 10 OAS	BURNSVILLE CORP	US POSTMASTER QUILL CORP	100.00 1,818.93
044971 2019 044972 2019		PT OF LT 7 BROSIUS ADD 12SX70SX70S	BURNSVILLE CORP BURNSVILLE CORP	WV SHERIFF'S ASSOCIATION WV PERS	1,600.00 4,661.32
044973 2019 044974 2019	BROOKS RUN COAL COMPANY COASTAL COAL-WEST VIRGINIA LLC	16AC COG TWO LICK 1752A	HOLLY	CASTO & HARRIS INC QUALITY PRINTING US POSTMASTER QUILL CORP WV SHERIFF'S ASSOCIATION WV PERS PETTY CASH PAYROLL CLEARING A/C AGGREGATE	105.31 44,138.53
044975 2019 044976 2019	COASTAL COAL-WEST VIRGINIA LLC COASTAL COAL-WEST VIRGINIA LLC	1.46AC CRITES MT	HOLLY	AGGREGATE GENERAL FUND PROSECUTING ATTOR	151,752.87 NEY
044977 2019 044978 2019	COASTAL COAL-WEST VIRGINIA LLC COASTAL COAL-WEST VIRGINIA LLC	1/2 OF 7.75AC COAL WOLF CREEK	HOLLY	MATTHEW BENDER & CO INC US POSTMASTER	590.99 150.00
044979 2019	COASTAL COAL-WEST VIRGINIA LLC	53AC COAL TWO LICK	HOLLY	QUILL CORP	5,004.04
044980 2019	COASTAL COAL-WEST VIRGINIA LLC	85 49AC COAL TWO LICK		THOMPSON REUTERS - WEST PAYMENT CENTER	3,455.00
044981 2019	COASTAL COAL-WEST VIRGINIA LLC	1/3 OF 85AC COG WOLF 1750 A & B	HOLLY	WV PERS	4,532.18
044982 2019	COASTAL COAL-WEST VIRGINIA LLC	38AC COAL ELK 1751		GLOBAL SCIENCE & TECH INC	2,897.04
044983 2019 044984 2019	COASTAL COAL-WEST VIRGINIA LLC COASTAL COAL-WEST VIRGINIA LLC	440AC COAL /CLARIAN SEAM/ WOLF 1749 125AC COAL LITTLE BIRCH RIVER	HOLLY	GLOBAL SCIENCE & TECH INC JASMINE MORTON BLUE 360 MEDIA BRYAN D CHURCH	1,094.89 85.75
044985 2019 044986 2019	COASTAL COAL-WEST VIRGINIA LLC COASTAL COAL-WEST VIRGINIA LLC	2AC COAL BIRCH 1774 76AC COAL WOLF & STONY CREEK 0822	HOLLY	GENERAL FUND PROSECUTING ATTORN	
044987 2019	COASTAL COAL-WEST VIRGINIA LLC	6AC 1PL COAL TWO LICK RUN	HOLLY	PAYROLL CLEARING A/C	62,986.01
044988 2019	COASTAL COAL-WEST VIRGINIA LLC	23.06AC COAL TWO LICK RUN 0303		AGGREGATE	242,859.99
044989 2019 044990 2019	COASTAL COAL-WEST VIRGINIA LLC COASTAL COAL-WEST VIRGINIA LLC	45AC COAL TWO LICK RUN 0301 124AC COAL WOLF CK & SENG RUN 0309	HOLLY	GENERAL FUND ASSESSOR	518.22
044991 2019 044992 2019	COASTAL COAL-WEST VIRGINIA LLC COASTAL COAL-WEST VIRGINIA LLC	0.07 AC BURNSVILLE 16AC COG TWO LICK 1752A 54.33AC INCL COAL L BIRCH RIVE 1784 1.46AC CRITES MT .27AC WOLF CREEK 1/2 OF 7.75AC COAL WOLF CREEK 1/2 OF 15.5AC COAL WOLF CREEK 1/2 OF 15.5AC COAL N S ELK 53AC COAL TWO LICK 85.49AC COAL TWO LICK 1/3 OF 85AC COG WOLF 1750 A & B 38AC COAL ELK 1751 440AC COAL /CLARIAN SEAM/ WOLF 1749 125AC COAL LITTLE BIRCH RIVER 2AC COAL BIRCH 1774 76AC COAL WOLF & STONY CREEK 0822 6AC 1PL COAL TWO LICK RUN 23.06AC COAL TWO LICK RUN 0303 45AC COAL TWO LICK RUN 0301 124AC COAL WOLF CREEK & S C 0823 1875.18AC COAL BIRCH ALL 11 SERIES	HOLLY	CASTO & HARRIS INC QUALITY PRINTING QUILL CORP WV PERS AJ-ALLEGHENY SYSTEMS LLC FIFTH THIRD BANK LD POWER	3,008.86 1,704.28
044993 2019 044994 2019	COASTAL COAL-WEST VIRGINIALLC	17AC COAL WOLE CREEK 0802	HOLLY	WV PERS AJ-ALLEGHENY SYSTEMS LLC	169.27 425.00
044995 2019	COASTAL COAL-WEST VIRGINIA LLC	20.5AC COAL LAUREL PATCH 0803B	HOLLY	FIFTH THIRD BANK	149.56
044996 2019	COASTAL COAL-WEST VIRGINIA LLC	54.35AC COAL BIRCH 0412		J.D. POWER	55.00
044997 2019 044998 2019	COASTAL COAL-WEST VIRGINIA LLC COASTAL COAL-WEST VIRGINIA LLC	50AC COAL STONEY CREEK 0819 7.3AC COAL WOLF CREEK 1214	HOLLY	J.D. POWER PAYROLL CLEARING A/C AGGREGATE	35,662.76 127,842.74
044999 2019 045000 2019	COASTAL COAL-WEST VIRGINIA LLC COASTAL COAL-WEST VIRGINIA LLC	45.5AC COAL BIRCH 0416 1528.94AC COAL WTS ELK 0501	HOLLY	GENERAL FUND STATEWIDE COMPUTER NE STATE TAX DEPARTMENT	32,250.07
045001 2019 045002 2019	COASTAL COAL-WEST VIRGINIA LLC COASTAL COAL-WEST VIRGINIA LLC	 17.16 GOAL LAUREL PATCH 0803A 20.5AC COAL LAUREL PATCH 0803B 54.35AC COAL BIRCH 0412 50AC COAL STONEY CREEK 0819 7.3AC COAL WOLF CREEK 1214 45.5AC COAL BIRCH 0416 1528.94AC COAL BIRCH 0416 1528.94AC COAL BIRCH 0417 4/5 OF 32.58AC COAL STONY CK 0119 61AC COAL BUCKEYE CK & WOLF 0327 92.5AC COAL WOLF CK & S RUN 0310 92AC COAL TWO LICK RUN 0308 75.5AC COAL TWO LICK RUN 0304 3/4 OF 14AC COAL T LICK 0320 67AC COAL TWO LICK RUN 0319 21AC COAL TWO LICK RUN 0319 21AC COAL TWO LICK RUN 0319 21AC COAL TWO LICK 0331 37.32AC COAL S S ELK 146AC COAL BIRCH RIVER 0408 110.63AC COAL BIRCH RIVER 0408 110.63AC COAL BIRCH RIVER 0408 110.63AC COAL BIRCH RIVER 0403 75.5AC COAL STONY CREEK 0821 53.5AC COAL BIRCH RIVER 0403 75.5AC COAL BIRCH RIVER 0404 1755.64AC COAL BIRCH 0419 30AC COAL S S ELK 0801 44.47AC COAL WOLF CREEK 1224 534AC COAL WOLF CREEK 1225 52AC COAL S S ELK 1727 22AC COAL S S ELK 1727 22AC COAL STONY CREEK 0804 211AC COAL WOLF CREEK 1224 534.54C COAL WOLF CREEK 1225 52AC COAL S S ELK 1727 22AC COAL SOAL MUCF CREEK 0804 211AC COAL WOLF CRE	HOLLY	WEST VIRGINIA NETWORK GENERAL FUND FIDUCIARY SUPERVIS	144.00 OR
045003 2019	COASTAL COAL-WEST VIRGINIA LLC	4/5 OF 32.58AC COAL STONY CK 0119	HOLLY	PAYROLL CLEARING A/C	14,112.53
045004 2019	COASTAL COAL-WEST VIRGINIA LLC	61AC COAL BUCKEYE CK & WOLF 0327		AGGREGATE	14,500.08
045005 2019 045006 2019	COASTAL COAL-WEST VIRGINIA LLC COASTAL COAL-WEST VIRGINIA LLC	92.5AC COAL WOLF CK & S RUN 0310 92AC COAL TWO LICK RUN 0308	HOLLY	GENERAL FUND AGRICULTURAL AGEN WEST VIRGINIA UNIVERSITY	
045007 2019	COASTAL COAL-WEST VIRGINIA LLC	75.5AC COAL TWO LICK 0328	HOLLY	GENERAL FUND ELECTIONS COUNTY CL	.ERK
045008 2019	COASTAL COAL-WEST VIRGINIA LLC	31AC COAL TWO LICK RUN 0304		COPEN COMMUNITY CENTER	100.00
045009 2019	COASTAL COAL-WEST VIRGINIA LLC	3/4 OF 14AC COAL T LICK 0320	HOLLY	CASTO & HARRIS INC	9,094.18
045010 2019	COASTAL COAL-WEST VIRGINIA LLC	67AC COAL TWO LICK RUN 0319		BURNSVILLE PARK & REC. BD.	100.00
045011 2019	COASTAL COAL-WEST VIRGINIA LLC	21AC COAL TWO LICK 0331	HOLLY	JOSHUA PORTO	200.00
045012 2019	COASTAL COAL-WEST VIRGINIA LLC	37.32AC COAL S S ELK		CLIFFORD PIERSON	212.80
045013 2019	COASTAL COAL-WEST VIRGINIA LLC	146AC COAL BAKERS R & STONY CK 0816	HOLLY	POPLAR RIDGE CHURCH	100.00
045014 2019	COASTAL COAL-WEST VIRGINIA LLC	40.40AC COAL L BIRCH 0413	HOLLY	RONALD W. MILLER	232.80
045015 2019	COASTAL COAL-WEST VIRGINIA LLC	226.70AC COAL BIRCH RIVER 0408	HOLLY	JOANNE BOSELY	200.00
045016 2019	COASTAL COAL-WEST VIRGINIA LLC	110.63AC COAL BIRCH RIVER 0407	HOLLY	BECKY K WINE	249.00
045017 2019	COASTAL COAL-WEST VIRGINIA LLC	50AC COAL STONY CREEK 0821	HOLLY	LELA M BRADY	100.00
045018 2019	COASTAL COAL-WEST VIRGINIA LLC	53.5AC COAL STONY CREEK 0806	HOLLY	CHAPEL COMMUNITY CENTER	100.00
045019 2019	COASTAL COAL-WEST VIRGINIA LLC	190AC COAL WTS L BIRCH RIVER 0418	HOLLY	QUILL CORP	616.94
045020 2019	COASTAL COAL-WEST VIRGINIA LLC	26.04AC COAL BIRCH RIVER 0403		PATRICIA L. FUSSELL	200.00
045021 2019	COASTAL COAL-WEST VIRGINIA LLC	75.5AC COAL BAKERS RUN 0817	HOLLY	DARLENE H STEWART	209.40
045022 2019	COASTAL COAL-WEST VIRGINIA LLC	34.83AC COAL BIRCH 0405	HOLLY	SERVIA VOL FIRE DEPT	100.00
045023 2019	COASTAL COAL-WEST VIRGINIA LLC	23.86AC COAL BIRCH 0406	HOLLY	LINDA J. DEAN	200.00
045024 2019	COASTAL COAL-WEST VIRGINIA LLC	38.5AC COAL POPLAR RIDGE 0809		SUTTON VOL FIRE DEPT	650.00
045025 2019	COASTAL COAL-WEST VIRGINIA LLC	43.72AC COAL STONY CREEK 0818	HOLLY	REXROAD SUPPLY CO	86.56
045026 2019	COASTAL COAL-WEST VIRGINIA LLC	20.71AC COAL L BIRCH RIVER 0404		TAMERA FACEMIRE	200.00
045027 2019	COASTAL COAL-WEST VIRGINIA LLC	1755.64AC COAL BIRCH 0419	HOLLY	GA COVEY ENGINEERING PLLC	68.00
045028 2019	COASTAL COAL-WEST VIRGINIA LLC	30AC COAL S S ELK 0801		WV PERS	141.48
045029 2019	COASTAL COAL-WEST VIRGINIA LLC	44.47AC COAL WOLF CREEK 1224	HOLLY	CANNA G DRAKE	200.00
045030 2019	COASTAL COAL-WEST VIRGINIA LLC	5.34AC COAL WOLF CREEK 1225		HEATERS COMMUNITY BLDG	100.00
045031 2019	COASTAL COAL-WEST VIRGINIA LLC	52AC COAL S S ELK 1727	HOLLY	CASSIE J. WAITES	200.00
045032 2019	COASTAL COAL-WEST VIRGINIA LLC	22AC COAL STONY CREEK 0825		RENELL K. MOATS	214.80
045033 2019	COASTAL COAL-WEST VIRGINIA LLC	164.5AC COAL LAUREL CREEK 0804	HOLLY	KIMBERLY SUE CLIFTON	200.00
045034 2019	COASTAL COAL-WEST VIRGINIA LLC	211AC COAL BUCKEYE C & W R 0316		BARBARA J. BARKER	200.00
045035 2019	COASTAL COAL-WEST VIRGINIA LLC	3/4 OF 77AC COAL TWO LICK RUN 0318	HOLLY	RAMONA ANN BOSELY	224.50
045036 2019	COASTAL COAL-WEST VIRGINIA LLC	74.5AC COAL TWO LICK RUN 0317	HOLLY	LISA D. JONES	64.80
045037 2019	COASTAL COAL-WEST VIRGINIA LLC	96.72AC COAL WTS L BIRCH RIVER 0415	S HOLLY	PEGGY J. HAMNER	200.00
045038 2019	COASTAL COAL-WEST VIRGINIA LLC	2536.58AC COAL WOLF CREEK ALL 09 SERIE		BEVERLY K ROLLINS	200.00
045039 2019	COASTAL COAL-WEST VIRGINIA LLC	107AC COAL WTS L BIRCH RIVER 0414	HOLLY	JERI A HALL	200.00
045040 2019	COASTAL COAL-WEST VIRGINIA LLC	437.81AC COAL WTS L BIRCH RIVE 0411		GARY GASTON	222.00
045041 2019	COASTAL COAL-WEST VIRGINIA LLC	419.13AC COAL L BRICH RIVER 0410	HOLLY	MARION O. LONG	230.10
045042 2019	COASTAL COAL-WEST VIRGINIA LLC	26.92AC COAL L BIRCH RIVER 0402		VIRGINIA F. LUNCEFORD	202.00
045043 2019	COASTAL COAL-WEST VIRGINIA LLC	139.70AC COAL L BIRCH RIVER 0401	HOLLY	SUE A RUTHERFORD	110.09
045044 2019	COASTAL COAL-WEST VIRGINIA LLC	3955AC COAL ELK 1503		BONNIE M. RIFFLE	200.00
045045 2019 045046 2019	COASTAL COAL-WEST VIRGINIA LLC COASTAL COAL-WEST VIRGINIA LLC	65AC COAL LAUREL & KAN RUN 0807 100AC COAL LAUREL & KAN RUN 0820	HOLLY	WEST VIRGINIA UNIVERSITY GENERAL FUND ELECTIONS COUNTY CL COPEN COMMUNITY CENTER CASTO & HARRIS INC BURNSVILLE PARK & REC. BD. JOSHUA PORTO CLIFFORD PIERSON POPLAR RIDGE CHURCH RONALD W. MILLER JOANNE BOSELY BECKY K WINE LELA M BRADY CHAPEL COMMUNITY CENTER QUILL CORP PATRICIA L. FUSSELL DARLENE H STEWART SERVIA VOL FIRE DEPT LINDA J. DEAN SUTTON VOL FIRE DEPT REXROAD SUPPLY CO TAMERA FACEMIRE GA COVEY ENGINEERING PLLC WV PERS CANNA G DRAKE HEATERS COMMUNITY BLDG CASSIE J. WAITES RENELL K. MOATS KIMBERLY SUE CLIFTON BARBARA J. BARKER RAMONA ANN BOSELY LISA D. JONES PEGGY J. HAMNER BEVERLY K ROLLINS JERI A HALL GARY GASTON MARION O. LONG VIRGINIA F. LUNCEFORD SUE A RUTHERFORD BONNIE M. RIFFLE ROBERTA A. BUTLER	237.75 215.50
045047 2019	COASTAL COAL-WEST VIRGINIA LLC	6AC COAL WOLF 1213	HOLLY	I.J. COTTRILL	350.00
045048 2019	COASTAL COAL-WEST VIRGINIA LLC	1/14 OF 53.5AC COAL LITTLE BIR RIVER		MARIA S. CUTLIP	200.00
045049 2019	COASTAL COAL-WEST VIRGINIA LLC	40AC COAL BIRCH	HOLLY	CAROL JAMES	200.00
045050 2019	COASTAL COAL-WEST VIRGINIA LLC	70AC COAL PANTHER		CHARLOTTE CHIDESTER	150.00
045051 2019	COASTAL COAL-WEST VIRGINIA LLC	1/2 OF 7.75AC COG WOLF	HOLLY	SHEILA G BUTLER	74.70
045052 2019	COASTAL COAL-WEST VIRGINIA LLC	1/28 OF 110AC COAL WOLF		JOAN R. MAYSE	210.10
045053 2019	COASTAL COAL-WEST VIRGINIA LLC	1/3 OF 52.5AC COAL WOLF 1736A	HOLLY	PHYLLIS GROVES	200.00
045054 2019	COASTAL COAL-WEST VIRGINIA LLC	1/3 OF 25AC COAL WOLF CREEK 1701		CHARLOTTE MARPLE	249.45
045055 2019	COASTAL COAL-WEST VIRGINIA LLC	1/3 OF 7.5AC COAL WOLF 1736B	HOLLY	DYLAN JOHNSON	200.00
045056 2019	COASTAL COAL-WEST VIRGINIA LLC	72AC COAL BAKERS RUN 1719		FREDDIE R PARSONS	100.00
045057 2019	COASTAL COAL-WEST VIRGINIA LLC	5AC COAL WOLF 1723A	HOLLY	CINDY L. HALL	223.35
045058 2019	COASTAL COAL-WEST VIRGINIA LLC	80AC COAL CRITES MT 1716C	HOLLY	CHARLES FERBEE	100.00
045059 2019	COASTAL COAL-WEST VIRGINIA LLC	105 COAL SCOTTS MT 1734 & 1735	HOLLY	SHARON TURNER	200.00
045060 2019	COASTAL COAL-WEST VIRGINIA LLC	200AC COAL BIRCH 1759	HOLLY	PATTY A SNIFFIN	207.40
045061 2019	COASTAL COAL-WEST VIRGINIA LLC	70.02AC COAL SENG RUN 1747	HOLLY	JAMES R SHAW	224.25
045062 2019	COASTAL COAL-WEST VIRGINIA LLC	4AC COG TWO LICK 1752B	HOLLY	PHOEBA SHAW	200.00
045063 2019	COASTAL COAL-WEST VIRGINIA LLC	62.5AC COAL WOLF 1754	HOLLY	MAHILYN WILLIAMS	217.30
045064 2019	COASTAL COAL-WEST VIRGINIA LLC	6AC COAL LICK RUN 1756	HOLLY	RETHA JOAN MILLER	200.00
045065 2019 EIGG LAND LTE	LEE JAMES L 0 (2021)	1/2 OF 3AC O&G N S ELK CERT #042801	HOLLY	BETTY JU DAVIS LORETTA HUTCHISON	213.25 200.00
045067 2019 045068 2018	0 (2021) ONEIDA COAL CO INC ONEIDA COAL CO INC ONEIDA COAL CO INC	1/6 OF 5AC COAL BUCKEYE 6AC COAL WOLF CREEK 0302	HOLLY HOLLY	EDDIE WILLIAMS SUSAN L. WILLIAMS	200.00 200.00
045069 2018	ONEIDA COAL CO INC	75.5AC COAL TWO LICK 0328	HOLLY	RENDERI N. FLUYD	218.40
045070 2019	SMALLWOOD EDDIE DON &/OR ANGELA	STONY CREEK R/W 18 X 82 0.034 AC	HOLLY	STRANGE CREEK LODGE #130 AF & AM	100.00
045071 2019	STONE WILLIAM A HEIRS	90.85 ACRES COAL	HOLLY	ELECTION SYS & SOFTWARE INC	250.00
045072 2019	BISHOP ROBERT M	1/6 OF 40AC COAL BUFFALO	OTTER		14,076.05
045073 2019 045074 2019	BISHOP ROBERT M BISHOP ROBERT M	1/6 OF 65AC COAL BUFFALO 1/6 OF 45AC COAL BUFFALO	OTTER OTTER		100.00 200.00 204.70
045075 2019 045076 2019	BISHOP ROBERT M BISHOP ROBERT M	1/6 OF 68.25AC COAL BUFFALO 1/6 OF 12.6AC COAL BUFFALO	OTTER	CHARLOTTE COFFMAN	204.70 200.00 209.40
045077 2019 045078 2019	BISHOP ROBERT M BUXTON FANNY GRAY FRAME	1/6 OF 60AC COAL BUFFALO 1/2 OF 65AC COAL BUFFALO CK	OTTER		209.40 212.80 200.00
045079 2019 045080 2019	COASTAL COAL-WEST VIRGINIA LLC HOLCOMB HELEN S	75AG GOAL LAUREL RUN 1723-B 1/7 OF 11AC COG WINDY RUN	OTTER	KENNETH G GROVES	200.00 211.00 200.00
045081 2019 045082 2019 045082 2010	HOLCOMB HELEN S HOLCOMB HELEN S	1/7 OF 25AC COG WINDY HUN 1/7 OF 23.5AC COG WINDY RUN	OTTER		200.00 200.00 220.20
045083 2019 045084 2019 045085 2010	LAWRENCE LEONARD L LAWRENCE LEONARD L	1/4 OF 15AC OG CEDAR 6 1/4 OF 2.5AC OG CEDAR	OTTER		220.20 209.20 200.00
045085 2019 045086 2019 045087 2010		1/4 OF 24AC OG CEDAR 1/4 OF 18AC OG CEDAR	OTTER	RENNI R. SINGLETON	200.00 225.60 237.75
045087 2019 045088 2019 045089 2019		20AC COAL 20AC COAL MINED OUT OTTER	OTTER	KIMBERLY SUE ROLLYSON	200.00 200.00
045089 2019 045090 2019 045001 2019		4AC COAL BUFFALO CREEK 0342-A	OTTER	SHELBY COLENE CLIFTON MABJORIE FRIEND	200.00 200.00 200.00
045091 2019 045092 2019 045093 2019		4.53% OF 5AC OG O'BRIEN 4.53% OF 5AC OG O'BRIEN 4.53% OF 6AC OC O'BRIEN	OTTER	TIMOTHY EUGENE TOSTEN NICOLE JEAN COTTRE! I	200.00 200.00 205.60
045093 2019 045094 2019 045095 2019	SMALLWOOD EDDIE DON &/OR ANGELA STONE WILLIAM A HEIRS BISHOP ROBERT M BISHOP ROBERT M BUXTON FANNY GRAY FRAME COASTAL COAL-WEST VIRGINIA LLC HOLCOMB HELEN S HOLCOMB HELEN S HOLCOMB HELEN S HOLCOMB HELEN S HOLCOMB HELEN S LAWRENCE LEONARD L LAWRENCE LEONARD L MOYERS DAISY HRS MOYERS DAISY HRS MOYERS DAISY HRS MOYERS DAISY HRS	4.53% OF 1/8 OF 158.5AC COG O' 4.53% OF 158 OF 0 O'BDIEN	OTTER	STEVEN LEE ROLLINS TCM/VISA	200.00 200.00 396.00
045095 2019 045096 2019 045097 2019	MOYERS DAISY HRS MOYERS DAISY HRS MOYERS DAISY HRS	139.70AC COAL L BIRCH RIVER 0401 3955AC COAL LAUREL & KAN RUN 0807 100AC COAL LAUREL & KAN RUN 0820 6AC COAL WOLF 1213 1/14 OF 53.5AC COAL LITTLE BIR RIVER 40AC COAL BIRCH 70AC COAL PANTHER 1/2 OF 7.75AC COG WOLF 1/28 OF 110AC COAL WOLF 1736A 1/3 OF 52.5AC COAL WOLF 1736A 1/3 OF 25AC COAL WOLF 1736B 72AC COAL BAKERS RUN 1719 5AC COAL WOLF 1723A 80AC COAL CRITES MT 1716C 105 COAL SCOTTS MT 1734 & 1735 200AC COAL BIRCH 1759 70.02AC COAL SENG RUN 1747 4AC COG TWO LICK 1752B 62.5AC COAL WOLF 1754 6AC COAL LICK RUN 1756 1/2 OF 3AC 0&G N S ELK CERT #042801 1/6 OF 5AC COAL BUCKEYE 6AC COAL WOLF CREEK 0302 75.5AC COAL WOLF CREEK 0302 75.5AC COAL BUFFALO 1/6 OF 40AC COAL BUFFALO 1/6 OF 40AC COAL BUFFALO 1/6 OF 45AC COAL BUFFALO 1/6 OF 45AC COAL BUFFALO 1/6 OF 68.25AC COAL BUFFALO 1/6 OF 68.25AC COAL BUFFALO 1/6 OF 68.25AC COAL BUFFALO 1/6 OF 60AC COAL BUFFALO 1/6 OF 63AC COAL BUFFALO 1/6 OF 63AC COAL BUFFALO 1/6 OF 12.6AC COAL BUFFALO 1/6 OF 63AC COAL BUFFALO 1/6 OF 12.6AC COAL BUFFALO 1/7 OF 23.5AC COG WINDY RUN 1/7 OF 23.5AC COG WINDY RUN 1/7 OF 23.5AC COG WINDY RUN 1/7 OF 24AC OG CEDAR 1/4 OF 14AC OG O'BRIEN 4.53% OF 57AC OG O'BRIEN 4.53% OF 57AC OG O'BRIEN 4.53% OF 1/8 OF 1	OTTER OTTER OTTER	SUE A RUTHERFORD BONNIE M. RIFFLE ROBERTA A. BUTLER ARNOLD M. BENDER JR I.J. COTTRILL MARIA S. CUTLIP CAROL JAMES CHARLOTTE CHIDESTER SHEILA G BUTLER JOAN R. MAYSE PHYLLIS GROVES CHARLOTTE MARPLE DYLAN JOHNSON FREDDIE R PARSONS CINDY L. HALL CHARLES FERBEE SHARON TURNER PATTY A SNIFFIN JAMES R SHAW PHOEBA SHAW MARILYN WILLIAMS RETTA JOAN MILLER BETTY JO DAVIS LORETTA HUTCHISON EDDIE WILLIAMS SUSAN L. WILLIAMS HERBERT K. FLOYD STRANGE CREEK LODGE #130 AF & AM ROBERT D HAMIL ELECTION SYS & SOFTWARE INC DAVID L DOBBINS JOHNNA COFFMAN LINDA LOU UTT CHARLOTTE COFFMAN DONNA P BURKS GARY JARRELL JENNIFER D DOBBINS KENNETH G GROVES BRENDA K CONRAD NANCY KEENER TONYA RENEE PETERS ERICA LAUREN SAMPLES SUSAN M MOLLOHAN REINI R. SINGLETON JAMES H. SINGLETON MARJORIE FRIEND TIMOTHY EUGENE TOSTEN NICOLE JEAN COTTRELL STEVAN LEE ROLLINS TCM/VISA MELISSA KAY PATRICK DWAYNE A HALL SARAH REXROAD	200.00 200.00
045097 2019 045098 2019 045099 2019	MOYERS DAISY HRS MOYERS DAISY HRS MOYERS DAISY HRS	4.53% OF 2.74AC OG O BRIEN 4.53% OF 4.3AC GAS O'BRIEN 4.53% OF 1/2 OF 38.22AC GAS O'	OTTER	SARAH REXROAD	200.00
L013		Please turn to LEC		Please turn to NOTICE	on page 11

				DO	المرار	Continued from NOTICE page 10	
			TIC	ES		HAROLD M JOHNSON II PAMELA BOSTIC	200.00 213.25
		Citizens' News ctober 11, 202				LORIE BROWN SHARON GASTON	211.20 200.00
						FIFTH THIRD BANK TAMRA HOSEY	167.59 234.60
Continued from LEGALS page	e 10					CHELSIE D MCCUMBERS	200.00
045100 2019 MOYERS DAISY HR			1/4 OF 38.22AC OIL			DIANE RENAY GOODRICH BARBARA LEA DENNISON	200.00 200.00
045101 2019 MOYERS H W HRS 045102 2019 MOYERS H W HRS			21.45AC OIL O'BRIE 1/2 OF 36AC COG O			CUTLIP'S UNITED METHODIST CHURCH CONNIE R CARPENTER	100.00 200.00
045103 2019 MOYERS H W HRS		4.53% OF	1/2 OF 30.17AC OG	STE CREEK	OTTER	MILDRED RENEE ZIEGLER	200.00
045104 2019 MOYERS H W HRS 045105 2019 MOYERS H W HRS		4.53% OF	1/2 OF 77.03AC OG 9 1/4 OF 41.5AC OG 0	D'BR	OTTER	ANGELA RENEE LILLY JILL FOWLER	200.00 200.00
045106 2019 POWERS CARL O 045107 2019 POWERS CARL O			15AC COAL TRIPLET 38AC OG NICHOLAS			MARYETTA ABLES MICHAEL E NIDIFFER	200.00 200.00
045108 2019 POWERS CARL O 045109 2019 POWERS CARL O		1/30 OF 73	3AC COG GRASS LIC /2 OF 93.66AC OG CF	СК	OTTER	CINDY E TOSTEN GABRIELLE L COTTRELL	211.90 200.00
045110 2019 POWERS CARL O		1/30 OF 11	18AC OG TRIPLETT		OTTER	MARY CHARLENE BLAKE	200.00
045111 2019 POWERS CARL O 045112 2019 POWERS CARL O		1/30 OF 4.	5AC OG STEER CRE		OTTER	JEANETTE L HALLOCK TAMARA C MILLER	200.00 200.00
045113 2019 BROWN IRIS 045114 2019 BROWN IRIS			/2 3AC OG COPEN AC OG COPEN			HOLLEY A BALL DEVON J. BUTLER	200.00 224.50
045115 2019 BROWN IRIS		1/40 OF 1/	/4 137AC OG COPEN		SALT LICK	PAMELA CRAFT	200.00
045116 2019 BROWN IRIS 045117 2019 BROWN IRIS		1/40 OF 1/	/4 115.42AC OIL KAN /2 115.42AC GAS KAN		SALT LICK	SARAH ANNETTE BROOKS ROBERT J. PECORA	213.25 200.00
045118 2019 FORTNEY JOY 045119 2019 FORTNEY JOY			/2 3AC OG COPEN AC OG COPEN		SALT LICK SALT LICK		739.22 6,751.97
045120 2019 FORTNEY JOY 045121 2019 FORTNEY JOY		1/30 OF 1/	/4 137AC OG COPEN /4 115.42AC OIL KAN		SALT LICK SALT LICK	GENERAL FUND COURTHOUSE	15,341.02
045122 2019 FORTNEY JOY		1/30 OF 1/	/2 115.42AC GAS KAN	NAWHA	SALT LICK	WV-AMERICAN WATER	5,755.67
045123 2019 ROBINSON MELVIN 045124 2019 ROBINSON MELVIN	١E	1/15 47AC	2AC OG LAUREL RUI C OG LAUREL RUN			BRAXTON CITIZENS' NEWS CASTO & HARRIS INC	27,699.66 1,625.00
045125 2019 ROBINSON MELVIN Any of the aforesaid tracts or lots may b	IE	1/5 OF 1/1	18 OF 91AC COAL-OIL		SALT LICK	MON POWER	33,677.39 855.00
to the Deputy Commissioner of the total	I amount of taxes, in	terest, and charges	thereon up to the date	e of redemption. La	ands listed above as	QUALITY PRINTING	178.49
escheated or waste and unappropriated Given under my hands this 16th day of	l lands may not be r September 2022.	edeemed.				TK ELEVATOR MATTHEW BENDER & CO INC	7,199.73 2,533.08
G. Russell Rollyson, Jr. G. Russell Rollyson, Jr.						BREATHING AIR SYSTEMS DIV US POSTMASTER	451.00 160.00
Deputy Commissioner of Delinquent an	d Nonentered Land	s for Braxton County	y'		09-27 10-4 10-11	UNEMPLOYMENT COMP DIV	10,740.15
						PITNEY BOWES GLOBAL FIN SRV LLC QUILL CORP	1,368.60 10,522.70
	BRAXTO	ON COUNTY, WEST				PRECISION PRINTED PRODUCTS THE BRAXTON DEMOCRAT	151.93 25,361.72
		EMENT OF NET PO				WV DIVISION OF LABOR	450.00
	Primary	June 30, 2022 Government	Compone	ent Units		OFFICE DEPOT ADVANCED ALARM TECH INC	66.89 2,202.55
	Governmental Activities	Airport Authority	Board of Health	Development Authority	Emergency Squad	WASTE MANAGEMENT OF WV INC PROCOM	4,874.84 867.54
ASSETS	Activities	Autionty	Healui	Autionty	Oquau	BURNSVILLE PUBLIC LIBRARY	10,000.00
Current assets: Cash and cash equivalents	\$ 3,304,843	\$ 10,005	\$ 236,819	\$ 305,594	\$ 187,615	GASSAWAY PUBLIC LIBRARY SUTTON PUBLIC LIBRARY	5,000.00 5,000.00
Receivables: Taxes	156,667	Ŧ,-	Ŧ =,·	÷ = ,		LLOYD'S INC MARKL SUPPLY COMPANY	1,999.23 1,476.00
Accounts					451,107	REXROAD SUPPLY CO	2,628.96
Prepaid expenses Total current assets	3,461,510	10,005	<u></u> 236.819	305,594	<u>6.702</u> <u>645.424</u>	APPALACHIAN OFFICE PRODUCTS JOHNSON CONTROLS FIRE PROTECTION LP	362.25 8,090.88
Capital assets:	0,.0			000,22	<u>v</u>	PITNEY BOWES INC	595.90
Nondepreciable:						WV DEP SHERIFF'S RET SYSTEM HART OFFICE SOLUTIONS	64.51 1,211.18
Land Depreciable:	375,000					WV STATE AUDITOR J T MARTIN FIRE & SAFETY	26,505.00 181.80
Buildings Structures and improvements	3,495,810 377,681			4,946,934	7,561	FLATWOODS CANOE RUN PSD KOMAX BUSINESS SYSTEMS	2,233.47 4,499.39
Machinery and equipment	2,868,652				433,936	WV PERS	7,803.06
Less: accumulated depreciation Capital assets:	<u>(4,352,524)</u> 2,764,619	<u></u>	<u></u>	<u>(1,512,124)</u>	<u>(303.988)</u>	BRAXTON CO DEV AUTHORITY SCHINDLER ELEVATOR CORP	15,000.00 6,623.67
OPEB Asset	23,462					SOFTWARE SYSTEMS, INC BRAXTON CO HEALTH DEPT	20,561.39 1,727.10
Net Pension Asset	1,161,539	<u></u>	<u></u>	<u></u>	<u> </u>	RICH'S REFRIGERATION INC	540.00
Total noncurrent assets Total assets	<u>3,949,620</u> <u>\$ 7,411,130</u>	<u></u> <u>\$ 10,005</u>	<u></u> <u>\$ 236.819</u>	<u>3,434,810</u> <u>\$ 3,740,404</u>	<u>137,509</u> <u>\$ 782,933</u>	CO COMMISSION ASSOC OF WV XEROX CORP	2,400.00 1,833.12
DEFERRED OUTFLOWS	<u> </u>		<u> </u>	<u> </u>	<u> </u>	FLATWOODS CR PSD SEWER SUTTON AUTO PARTS	683.06 215.81
Changes in proportion and differences						EVANS AUTO LLC	178.29
between employer contributions and porportionate share of contributions	28,021					TAX FUND THOMAS E TICHNER, dba	399.29 4,895.00
Employer contributions subsequent to the measurement date	299,731					PITNEY BOWES BANK INC RESERVE ACCOUNT CCP INDUSTRIES INC	31,000.00 203.84
Difference between expected and						U SAVE PROPANE INC	5,884.09
actual experience Difference in assumptions	165,368 285,227					VERTICAL TRANSPORT CONSULTING LLC AJ-ALLEGHENY SYSTEMS LLC	1,190.00 650.00
Net difference between projected and actual investment earnings on pension						WV LABOR LAW POSTER SERVICE DOLLAR GENERAL-MSC 410526	99.50 389.91
plan investments	<u></u>	 	<u></u>	<u></u>	<u></u>	INTERNAL REVENUE SERVICE	472.90
Total deferred outflows of resources	778.347	<u></u>	<u></u>	<u></u>	<u></u>	WV ST TREASURER'S OFFICE ROBERT L PAINTER, II	4,200.00 5,000.00
LIABILITIES						GLOBAL SCIENCE & TECH INC GUTTMAN ENERGY	16,821.17
Current liabilities payable from current assets:						GENERAL APPLIANCE LLC	1,549.08 15,058.05
Accounts payable Noncurrent liabilities:	\$	\$	\$	\$ 15,989	\$ 10,404	WVCORP CENTRAL WV OUTREACH CENTER	148,503.00 3,500.00
Notes payable - due within one year	6,402			874,486	22,385	CAMEL TECHNOLOGIES	5,239.40
Leases payable - due within one year Leases payable - due in more than one	e year					TCM/VISA LEAF	4,335.42 3,816.32
Compensated absences payable Total liabilities	<u>142,735</u> <u>149,137</u>	 	 	890,475	<u>24,794</u> <u>57,583</u>	SAFE & SECURE LOCK SERVICE ELK CONSERVATION DISTRICT	386.00 11,561.00
	170,10.	_	_	000,1.0	01,000	STATE INDUSTRIAL PRODUCTS	2,447.14
DEFERRED INFLOWS Net difference between projected						BRENDA HINKLE CENTRAL WV PEST CONTROL	1,479.71 2,400.00
and actual investment earnings on pension plan investments	1,775,197					FREEDOM BANK JUST ONE GENERATION	8,303.74 382.33
Changes in proportion and differences	1,770,10.					FIFTH THIRD BANK	55,197.84
between employer contributions and proportionate share of contributions	86,283					QLABS,INC DE LAGE LANDEN FINANCIAL SERVICES, INC	4,895.75 4,091.13
Deffered difference in assumptions Ddifferences between expected and	367,719					COMPILED TECHNOLOGIES SUMMIT MEDIA BROADCASTING LLC	24,273.80 266.00
acutal experience	137,569					PROFESSIONAL BUSINESS PRODUCTS, INC	1,959.60
Total deferred inflows of resources	2,366,768					XEROX FINANCIAL SERVICES CM SERVICES LLC	1,595.88 1,353.86
NET POSITION Invested in capital assets,						ATLAS GEOGRAPHIC DATA, INC. CUSTOM ELEVATORS	5,000.00 6,679.50
net of related debt	<u>3.949,620</u>			<u>2.560.324</u>	<u>115,124</u>	SHERIFF'S EARNINGS	64.51
Unrestricted Total net position	<u>1,723,952</u> <u>\$ 5,673,572</u>	<u>10,005</u> <u>\$ 10,005</u>	<u>236.819</u> <u>\$ 236.819</u>	<u>289.605</u> <u>\$ 2.849.929</u>	<u>610,226</u> <u>\$ 725,350</u>	STANLEY STEEMER CHARLESTON OHIO VALLEY SECURITY LLC	5,225.00 62.00
Total liabilities and net position	<u>\$ 5,822,709</u>	<u>\$ 10.005</u>	<u>\$ 236.819</u>	<u>\$ 3,740,404</u>	<u>\$ 782,933</u>	ONE BEAT MEDICAL	71,080.00
						Diagon turn to NOTICE	

Please turn to NOTICE on page 12

BRAXTON COUNTY, WEST VIRGINIA STATEMENT OF ACTIVITIES For the Fiscal Year Ended June 30, 2022

			FOR	ine Fiscal Year End			and		
		Program Revenue	~		Net (Ex	(pense) Revenues			
		Charges	Operating	Capital	Primary Governm	Changes in Net	onent Units		
		for	Grants and	Grants and	Governmental	Airport	Board of	Development	Emergency
	Expenses	<u>Services</u>	Contributions	Contributions	Activities	Authority	Health	Authority	Squad
Functions / Programs	<u></u>		<u> </u>			<u></u>	<u></u>	<u></u>	<u></u>
Primary government:									
Governmental activities:	* 4 050 745	A 004 747	<u>.</u>	•	¢(1 000 000)				
General government Public safety	\$ 1,952,745 2,381,563	\$ 891,747 	\$	\$	\$(1,060,998) (2,381,563)				
Health and sanitation					(2,301,303)				
Culture and recreation	117,559				(117,559)				
Capital projects	<u>426,437</u>	<u></u>	<u></u>	<u></u>	(426,437)				
Total never was a stal a stivities	4 070 004	891,747							
Total governmental activities	4.878.304	<u>891,747</u>	<u></u>	<u></u>	<u>(3.986.557)</u>				
Total primary government	<u>\$ 4,878,304</u>	<u>\$ 891,747</u>	<u>\$</u>	<u>\$</u>	<u>(3,986,557)</u>				
Component units:									
Airport Authority	63,508					\$(63,508)	\$	\$	\$
Board of Health	366,577		172,103				(194,474)		
Development Authority	518,077	388,243	181,619					51,785	
Emergency Squad Total component units	<u>884,882</u> \$ 1,833,044	<u>809.268</u> <u>\$ 1.197.511</u>	<u>191,576</u> \$ 545,298	<u></u> \$ <u></u>	<u></u>	<u> </u>	<u></u> (194,474)	<u></u> 51,785	<u>115,962</u> 115,962
General revenues:	<u>\$ 1,033,044</u>	<u>\$1,197,311</u>	<u>\$ 343,290</u>	φ <u></u>		<u>(03,306)</u>	<u>(194,474)</u>	51,765	115,902
Ad valorem property taxes					3,509,049				
Alcoholic beverages tax					58,527				
Hotel occupancy tax Animal tax					132,784				
Gas and oil severance tax					5,692 24,167				
Other taxes					177,981				
Coal severance tax					33,043				
Licenses and permits					26,748				
Intergovernmental: Federal					1.549.775				
State					12,091				
Unrestricted investment earn	ings				1,025		1,134	106	504
Refunds	-				11,807				
Reimbursement					633,508				
Gain (loss) on sale of capital Miscellaneous	assets				 450,998	 <u>52,716</u>	 114,424		
Total general revenues					<u>450,998</u> <u>6,627,195</u>	<u>52,716</u>	<u>115,558</u>	<u></u> 106	<u></u> 504
Change in net position					2,640,638	(10,792)	(78,916)	51,891	116,466
Net position - beginning					3,032,934	20,797	315,735	2,798,038	608,884
Net position - ending					<u>\$ 5.673.572</u>	<u>\$ 10,005</u>	<u>\$ 236,819</u>	<u>\$ 2,849,929</u>	<u>\$ 725,350</u>



LEGAL NOTICES Braxton Citizens' News, Page 12 October 11, 2022

BRAXTON COUNTY, WEST VIRGINIA BALANCE SHEET - GOVERNMENTAL FUNDS

June 30, 2022

		June 30, A	2022			
	General	Coal Severance <u>Tax</u>	Emergency 911	American <u>Rescue Plan</u>	Other Nonmajor Governmental <u>Funds</u>	Total Governmental <u>Funds</u>
ASSETS AND DEFERRED OUTFLOWS	deneral	<u>-10X</u>	<u>011</u>	<u>Hebbue Hun</u>	<u>r unus</u>	<u>r unuo</u>
Assets:						
Current:						
Cash and cash equivalents	\$ 1,550,662	\$ 34,143	\$ 214,578	\$ 1,123,579	\$ 381,881	\$ 3,304,843
Receivables:	*))	+ -) -	+)	+ , -,	+ ,	* - , ,
Taxes	156,667	<u></u>	<u></u>	<u></u>	<u></u>	156,667
Total assets and deferred outflows of resources	<u>\$1,707,329</u>	\$ 34,143	<u>\$ 214,578</u>	<u>\$1,123,579</u>	<u>\$ 381,881</u>	<u>\$ 3,461,510</u>
LIABILITIES, DEFERRED INFLOWS AND FUND	BALANCES					
Liabilities:						
Accounts payable	<u></u>	<u></u>	<u></u>	<u></u>	<u></u>	
Total liabilities		<u></u>	<u></u>			<u></u>
Deferred Inflows:	100 715					100 715
Unavailable revenue - taxes	126,745					126,745
Total deferred inflows of resources	<u>126,745</u>	<u></u>	<u></u>	<u></u>	<u></u>	<u>126,745</u>
Total liabilities and deferred inflows of resources	126,745	<u></u>	<u></u>	<u></u>	<u></u>	<u>126,745</u>
Fund balances:						
Restricted			214,578	1,123,579	375,393	1,713,550
Committed	1,580,584	34,143			6,488	1,621,215
Assigned						
Unassigned						
Total fund balances	1,580,584	<u></u> <u>34,143</u>	214,578	1,123,579	<u>381,881</u>	3,334,765
Total liabilities, deferred inflows and fund balances		<u>\$ 34,143</u>	<u>\$ 214,578</u>	<u>\$ 1,123,579</u>	\$ 381,881	\$ 3,461,510
,						

BRAXTON COUNTY, WEST VIRGINIA RECONCILIATION OF THE BALANCE SHEET -GOVERNMENTAL FUNDS TO THE STATEMENT OF NET POSITION June 30, 2022

Total fund balances on the governmental fund's balance sheet

Amounts reported for governmental activities in the statement of net position are different because: Capital assets used in governmental activities are not financial resources and are there fore not reported in the funds. Certain revenues are not available to fund current year expenditures and therefore are deferred in the funds. Long-term liabilities are not due and payable in the current period and therefore are not reported in the funds. Deferred inflows and deferred outflows of resources are not reported in the funds

Net position of governmental activities

BRAXTON COUNTY, WEST VIRGINIA STATEMENT OF REVENUES. EXPENDITURES AND CHANGES IN FUND BALANCES -**GOVERNMENTAL FUNDS** For the Fiscal Year Ended June 30, 2022

	-	Coal	,,	_	Other Nonmajor	Total
		Severance	Emergency	American	Governmental	Governmental
	General	Tax	911	Rescue Plan	Funds	Funds
REVENUES						
Taxes:						
Ad valorem property taxes	\$3,319,973	\$	\$	\$	\$ 168,597	\$ 3,488,570
Alcoholic beverages tax	58,527					58,527
Hotel occupancy tax					132,784	132,784
Animal tax	620				5,072	5,692
Gas and oil severance tax	24,167					24,167
Other taxes	100,873					100,873
Coal severance tax		33,043				33,043
Licenses and permits	340				26,408	26,748
Intergovernmental:						
Federal	-			1,355,493	194,282	1,549,775
State	12,091					12,091
Charges for services	67,290		699,602		72,734	839,626
Fines and forfeits	520				51,601	52,121
Interest and investment earnings	637	14	36	241	97	1,025
Refunds	11,807					11,807
Reimbursements	633,508					633,508
Payments in lieu of taxes	77,108					77,108
Miscellaneous	399,802		17,378		<u>33,818</u>	450,998
Total revenues	4,707,263	33,057	717,016	1,355,734	685,393	7,498,463
EXPENDITURES						
Current:						
General government	2,532,487	5,914			177,155	2,715,556
Public safety	1,763,815	11,120	731,096		81,542	2,587,573
Culture and recreation					117,559	117,559
Capital outlay	<u></u>	<u></u>	<u></u>	232,155	<u>194,282</u>	426,437
Total expenditures	4,296,302	17,034	731,096	232,155	<u>570,538</u>	<u>5,847,125</u>
Excess (deficiency) of revenues						
over expenditures	<u>410,961</u>	<u>16,023</u>	<u>(14,080)</u>	<u>1,123,579</u>	<u>114,855</u>	<u>1,651,338</u>
OTHER FINANCING SOURCES (USES)						
Transfers in	74,565					74,565
Transfers (out)					(74,565)	(74,565)
Long-term debt issued (bonds/notes)	<u></u>	<u></u>	<u></u>	<u></u>		<u></u>
Total other financing		—		—		—

Heaters **CEOS Club** Community Dinner

The Heaters CEOS Club will be sponsoring a dinner at the Heaters Community Building on Friday, October 14, 2022 from 4:00 - 7:00 P.M. The money raised will be for the benefit of the Heaters Community Building.

The menu will consist of baked ham, fried chicken, meat-loaf, mashed potatoes, gravy, scalloped potatoes, sweet potato casserole, corn, peas, green beans, and baked beans along with hot rolls and a variety of salads and desserts. Bottled water, Sodas, and Coffee will be available to drink.

We appreciate the volunteers in our community that reach out to help supply food and drinks for these dinners.

Plan now to come out and join us for a good \$3,334,765 meal. We hope to see you there. 3,949,620

FUMC hosts Fall Fest

126,745

(149,137)

<u>(1,588,421)</u>

<u>\$5,673,572</u>

Come out and enjoy Trick or Treating and have some fun at Flatwoods United Methodist Church Pumpkin Fall Fest on October 29 from 4:00 to 8:00 P.M.

Trick or Treat with free snack bags from 5:30 to 7:00 P.M., free face painting, balloon animals and tattoos from 5:00 to 7:00 P.M.

There will be nachos and cheese, popcorn and drinks for a small fee.

Davis **Elementary** School Bingo

Davis Elementary School hosts 31 basket bingo on Saturday, October 15, 2022 at the Sutton Moose Lodge. Doors open at 10:30 A.M., games start at 11:00 A.M.

The cost will be \$20.00 for twenty games. Concessions and silent auction, games fun and prizes.

Call 304-364-5291

Total othor infarioning						
sources (uses)	74,565	<u></u>	<u></u>	<u></u>	<u>(74,565)</u>	<u></u>
Net change in fund balances	485,526	16,023	(14,080)	1,123,579	40,290	1,651,338
Fund balances - beginning	1,095,058	<u>18,120</u>	228,658	<u></u>	<u>341,591</u>	1,683,427
Fund balances - ending	<u>\$1,580,584</u>	<u>\$ 34,143</u>	<u>\$ 214,578</u>	<u>\$ 1,123,579</u>	<u>\$ 381,881</u>	<u>\$ 3,334,765</u>

BRAXTON COUNTY, WEST VIRGINIA RECONCILIATION OF THE STATEMENT OF REVENUES, EXPENDITURES AND CHANGES IN FUND BALANCES OF GOVERNMENTAL FUNDS TO THE STATEMENT OF ACTIVITIES

For the Fiscal Year Ended June 30, 2022

Amounts reported for governmental activities in the statement of activities are different because:

Net change in fund balances - total governmental funds

Capitaloutlaysarereportedasanexpenditureinthegovernmentalfunds. Inthestatementof activities the cost of those assets is allocated over the irestimated useful lives and reported as depreciation expense. This is the amount of depreciation expense charged during the year. 77.016

Revenues in the statement of activities that do not provide current financial resources are not reported as revenues in the funds. This is the difference between prior and current year deferred revenues 20,479

Prior year deferred revenues: 106,266

Current year deferred revenues: 126,745

Theissuanceoflong-termdebt(e.g.,bonds,leases)providescurrentfinancialresourcesto governmentalfunds,whiletherepaymentoftheprincipaloflong-termdebtconsumesthe currentfinancial resources of governmental funds. Neither transaction, however, has any effection net position. Also, governmental funds report the effect of issuance costs, premiums, discounts, an dsimilaritemswhendebtisfirstissued, whereasthese amounts are deferred and amortized in the statement of activities. This amount is then eterfiect of these differences in the treatment of long-term debt and related items 31,660

Someexpensesreported in the statement of activities do not require the use of current financial resources and, therefore, are not reported as expenditures in governmental funds. <u>860,145</u>

Change in net position of governmental activities

Continued from NOTICE page 11

ooninada non no no pago n					
STATE POLICE FUND	79.51	PAYROLL CLEARING A/C AGGREGATE	1,836.00	COAL SEVERANCE FUND FIRE	
SUMMERSVILLE GLASS	445.20	AGGREGATE GENERAL FUND REGIONAL WV DIVISION OF CORRECTIONS AND REHAB	23,999.89	CHAPEL VOL FIRE DEPT	1,160.00
PRO V TREE, LLC	6,600.00	GENERAL FUND REGIONAL	JAIL	GASSAWAY VOL FIRE DEPT	1,160.00
MID-OHIO VALLEY REGIONAL COUNCIL	250.00	WV DIVISION OF CORRECTIONS AND REHAB	ILITATION 387,109.75	FLATWOODS VOL FIRE DEPT	1,160.00
DALE A BALL, SR.	480.00	GENERAL FUND POLICE SPECI		FLUENT INFORMATION MANAGEMENT S	YSTEMS, INC 3,000.00
SUMMERSVILLE GLASS PRO V TREE, LLC MID-OHIO VALLEY REGIONAL COUNCIL DALE A BALL, SR. APPALACHIAN EPOXY ALVIN PHAN AMERICORPS SENIORS PAYROLL CLEARING A/C AGGREGATE GENERAL FUND REGIONAL DEVELOPMENT AL REGION VII PLANNING & DEV. COUNCIL GENERAL FUND STATE GOVERNMENT GRA	13,810.00	GALLS, AN ARAMARK COMPANY ALLY CITY NATIONAL BANK FIFTH THIRD BANK WILSON AMPLIFIERS PAYROLL CLEARING A/C AGGREGATE	1,674.16	Fund Total	<u>17,033.75</u>
ALVIN PHAN	600.00	ALLY	3,431.50	Fund 003	
AMERICORPS SENIORS	1,500.00	CITY NATIONAL BANK	1,191.10	DOG AND KENNEL DOG WARDEN/H	UMANE SOCIETY
PAYROLL CLEARING A/C	47,022.32	FIFTH THIRD BANK	3,322.08	REXROAD SUPPLY CO	99.23
AGGREGATE	121,988.95	WILSON AMPLIFIERS	2,799.93	CENTRAL WV ANIMAL HOSPITAL INC	18,437.43
GENERAL FUND REGIONAL DEVELOPMENT AU	JTHORITY	PAYROLL CLEARING A/C	10,526.11	EVANS AUTO LLC	1,426.65
REGION VII PLANNING & DEV. COUNCIL	16,701.00	AGGREGATE	50,974.00	NICHOLAS ANIMAL HOSPITAL	185.01
GENERAL FUND STATE GOVERNMENT GR	ANTS			IDEXX LABORATORIES INC	189.65
ADVANCED ALARM TECH INC LEPC	41,766.04	WV PERS	1,651.63	STATE INDUSTRIAL PRODUCTS	370.22
	3,000.00	WV ENHANCED 9-1-1 COUNCIL	125.00	DATAMARS INC	307.48
GENERAL FUND SHERIFF-LAW ENFORCE	MENT	GLOBAL SCIENCE & TECH INC	8,785.00	FIFTH THIRD BANK	7,824.46
QUILL CORP	3,034.07	BRAXTON COUNTY 911	8,853.00	AGGREGATE	141.32
SIRCHIE	108.22	CHERIE JENKINS	65.00	Fund Total	<u>28,981.45</u>
GALLS, AN ARAMARK COMPANY	4,012.52	WV PERS WV ENHANCED 9-1-1 COUNCIL GLOBAL SCIENCE & TECH INC BRAXTON COUNTY 911 CHERIE JENKINS FIFTH THIRD BANK PAYROLL CLEARING A/C AGGREGATE	2,279.17	DOG AND KENNEL DOG WARDEN/H REXROAD SUPPLY CO CENTRAL WV ANIMAL HOSPITAL INC EVANS AUTO LLC NICHOLAS ANIMAL HOSPITAL IDEXX LABORATORIES INC STATE INDUSTRIAL PRODUCTS DATAMARS INC FIFTH THIRD BANK AGGREGATE Fund Total Fund 004 GENERAL SCHOOL COUNTY C	
FRANKSTIRE	813.04	PAYROLL CLEARING A/C	3,523.58		
ALLY	10,792.46	AGGREGATE	29,321.11	WV STATE AUDITOR	11,890.00
QUILL CORP SIRCHIE GALLS, AN ARAMARK COMPANY FRANKS TIRE ALLY WV PERS MID STATE CHEVROLET-BUICK SUTTON AUTO PARTS EVANS AUTO LLC WV STATE POLICE ACADEMY THOMAS E TICHNER, dba SHELTEBED WORKSHOP OF NICHOLAS COUNTY	2,479.92	GENERAL FUND AMBULANCE AU	JTHORITY	GENERAL SCHOOL MAGISTR	
MID STATE CHEVROLET-BUICK	11,106.32	WV PERS		GENERAL COUNTY FUND	66,870.42
SUTTON AUTO PARTS	1,592.34	WV PERS PAYROLL CLEARING A/C AGGREGATE	134,976.05		78,760.42
EVANS AUTO LLC	4,232.70	AGGREGATE	438,608.97		
WV STATE POLICE ACADEMY	200.00	GENERAL FUND DOG WARDEN/HUM		MAGISTRATE COURT MAGIST	RATE COURT
THOMAS E TICHNER, dba	275.00	REXROAD SUPPLY CO WV PERS CENTRAL WV ANIMAL HOSPITAL INC RIVER SIDE FARM SUPPLY, LLC PAYROLL CLEARING A/C AGGREGATE	870.40	QUILL CORP LLOYD HOFF HOLDING CO GENERAL COUNTY FUND DAVID R. SINGLETON Fund Total	255.09
SHELTERED WORKSHOP OF NICHOLAS COUNTY	321.50	WV PERS	7,900.09	LLOYD HOFF HOLDING CO	132.00
CITY NATIONAL BANK	9,388.26	CENTRAL WV ANIMAL HOSPITAL INC	2,371.58	GENERAL COUNTY FUND	7,695.36
MID-STATE FORD	128.69	RIVER SIDE FARM SUPPLY, LLC	1,899.00	DAVID R. SINGLETON	983.76
PLETCHER MOTORS INC	3,453.60	PAYROLL CLEARING A/C	34,060.87	Fund Total	<u>9,066.21</u>
DIVISION OF JUSTICE AND COMMUNITY SERVICES	S 3,000.00	AGGREGATE	79,021.93	Fund 006	
DIVISION OF JUSTICE AND COMMUNITY SERVICES FIFTH THIRD BANK WEST COAST UNIFORMS AND ACCESSORIES TRI-ELECTRONICS, INC	39,903.34	GENERAL FUND ELK SOIL CONS	ERVATION	WORTHLESS CHECK WORTHL	ESS CHECK
WEST COAST UNIFORMS AND ACCESSORIES	572.05	ELK CONSERVATION DISTRICT	3.000.00		64.51
TRI-ELECTRONICS, INC	188.00	ELK CONSERVATION DISTRICT Fund Total	4.296.302.68	Fund Total	64.51
ALL AMERICAN UNIFORM	3,240.92	FUND 002		Fund 007	
PAYROLL CLEARING A/C	101,497.42	COAL SEVERANCE FUND AGRICULT	URAL AGENT	EMERGENCY COMM 911 EMERGE	NCY SERVICES
	295,035.12		5.913.75	SHELBY PRODUCTS, LLC	288.00
AGGREGATE GENERAL FUND SHERIFF-SERVICE OF PRO GALLS, AN ARAMARK COMPANY WV PERS EVANS AUTO LLC FIFTH THIRD BANK	DCESS	COAL SEVERANCE FUND FIRE DE	PARTMENT	EMERGENCY COMM 911 COMMUNI	
GALLS, AN ARAMARK COMPANY	102.00	SERVIA VOL FIRE DEPT SUTTON VOL FIRE DEPT BURNSVILLE VOL FIRE DEPT FRAMETOWN VOL FIRE DEPT	1.160.00	DOMINION HOPE	4,347.94
WV PERS	2,400.03	SUTTON VOL FIRE DEPT	1,160.00	MON POWER	11,825.26
EVANS AUTO LLC	86.86	BURNSVILLE VOL FIRE DEPT	1.160.00		,
FIFTH THIRD BANK	1,100.00	FRAMETOWN VOL FIRE DEPT	1.160.00	Please turn to N	IOTICE on page 13
	.,		.,		, , , , , , , , , , , , , , , , , , ,

for tickets and additional information. Seats are limited, tickets are sold first come first serve.

Halloween Bingo Oct 29

\$ 1,651,338

<u>\$ 2,640,638</u>

Sutton Moose Lodge #825 is hosting a Halloween Bingo for the Braxton County High School Careers in Education to raise money to fund a trip to an Educators Rising conference in November. The event will be held on Saturday, October 29, 2022. Games will be twenty for \$20.00.



- Youth
- Middle School
- High School

AA tenth-ranked Nicholas Grizzlies defeat Braxton Eagles

By Shirley Shuman From the start, to win 51-0. Friday night's foot-

Nicholas and Brax- in the first quarter tion return, and one offense. The Eagles' ton belonged to the and added two and in the third came on a defense was led by Grizzles. Nicholas, a 23-yard field goal blocked punt return. Bryce Leegan with 11 ranked tenth in AA by Johan Villesenor football, scored the in the second to go first touchdown mid- up 37-0 at halftime. way through the first Two touchdowns in

quarter and went on the third put them struggled against the Brandt with 7. at 51-0. One second- Grizzlies' strong de-

Braxton's offense tackles and Andrew

The Grizzlies quarter touchdown fense. The Eagles had his team's perfor- have made in previball game between scored three TDs came on an intercep- a total of 31 yards on mance, Coach De- ous quarters." andre Williams said, "We came out flat as a host Roane Counteam, and we couldn't ty. Their remaining recover from the games will also be mistakes we made. home games. Sometimes you have games in which the team can't recover

as a whole from the Commenting on mental mistakes they

Friday the Eagles

of Janet Six

Justin Bishop with a tackle



Tyler Cox looks for an opening.




Logan Bennett hands off to Bryce Leegan.



Logan Bennett trying for an interception.

Bryce Leegan pushes for another yard.



Eagles offense faces the Grizzlies defense. Photos courtesy of Janet Six.



Photos courtesy

Continued from NOTICE page 12

	FERRELLGAS	614.49
	QUILL CORP	4,568.06
	WASTE MANAGEMENT OF WV INC	1,411.32
	PTS SOLUTIONS, INC	6,640.00
	LLOYD'S INC	327.00
	REXROAD SUPPLY CO	128.97
	JOHNSON CONTROLS FIRE PROTECTION LP	3,722.43
	FRONTIER	20,961.55
	KOMAX BUSINESS SYSTEMS	4,379.94
	WV PERS	24,342.65
	SPORTS CONNECTION	170.00
	WV ENHANCED 9-1-1 COUNCIL	411.22
L	AT&T MOBILITY	2,086.67
	MID STATE CHEVROLET-BUICK	70.09
	SBM ELECTRONICS INC	2,761.58
	FLATWOODS CR PSD SEWER	2,132.88
	COMPUTER PROJECTS OF IL, INC	540.00
	THOMAS E TICHNER, dba	155.00
	SHENTEL	2,737.95
	SHELTERED WORKSHOP OF NICHOLAS COUNTY	104.50
	GLOBAL SCIENCE & TECH INC	4,507.35
	GENERAL APPLIANCE LLC	805.62
	MILLER COMMUNICATIONS INC	1,057.00
	IMPACT FIRE PROTECTION	443.00
	ANGIE SHORT	147.50
	APCO INTERNATIONAL INC	168.00
	BACKFLOW TECH INC	75.00
	US CELLULAR	977.68
	NETTLES EQUIPMENT	50.42
	STATE INDUSTRIAL PRODUCTS	192.60
	EVERBRIDGE	5,500.00
	CENTRAL WV PEST CONTROL	480.00
	BC EMERGENCY AMBULANCE SERVICE AUTHORITY	
	FIFTH THIRD BANK	5,736.08
	KS STATEBANK	21,126.57
	TRITECH SOFTWARE SYSTEMS	4,467.29
	BAY DIESEL & GENERATOR	2,384.86
	TRITECH SOFTWARE SYSTEMS	27,820.73
	A.V. LAUTTAMUS COMMUNICATIONS, INC	2,000.00
	SHELBY PRODUCTS, LLC	864.00
	AMERICAN GARAGE DOOR, LLC	9,956.82
	BONAZZO AND SUESLI INVESTIGATIVE SOLUTIONS	90.00
	FEDERAL LICENSING, INC	
	,	214.00
	DEER RUN ESTATES ROAD FUND	120.00
	PAYROLL CLEARING A/C	140,881.84
	AGGREGATE	406,032.77
	Fund Total	731.096.63
	Fund 008	
	HOME CONFINEMENT HOME CONFINEMEN	т
	BADZIK PRINTING SERVICE. INC	298.16
	ATTENTI	17,947.44
	PAYROLL CLEARING A/C	247.78
	AGGREGATE	1,264.51
	Fund Total	<u>19,757.89</u>
1	Fund 009	
	HOTEL/MOTEL FUND PARKS AND RECREAT	ON
	HOLLY GRAY PARK	15,000.00
	HOTEL/MOTEL FUND COMMUNITY CENTER	,
	COPEN COMMUNITY CENTER	1,519.52
		,
	BRAXTON CO SENIOR CENTER	2,000.00
	BURNSVILLE PARK & REC. BD.	1,000.00
	CHAPEL COMMUNITY CENTER	1,000.00
	HEATERS COMMUNITY BLDG	1 000 00

Lady Eagles XC team wins Frank **Young Memorial Invitational**

By Shirley Shuman

country girls' team Bethany Payne placed meet. gained another first sixth, and Teagan Huff place, this time in the eighth. Heidi Payne petition comes in the offer the Lady Eagles Frank Young Memorial crossed the finish line Little Kanawha Confer- the biggest challenges. Invitational last Tues- in 12th place, while day. The race included Lindsay Tetrick placed five teams and a total 15th. of 31 girls.

of the top 10 finishers boys who ran, finished in the race, and all six 18th out of 39 rungirls placed in the top ners. Stevens finished 20.Laura Cain placed the race in 21:41.4. second overall and first in her team's fin- Berry commented that ishes. Cain's time was she is "very proud of

in the race went to Ad- pecially since this was ence Meet Thursday. The BCHS cross- dison Lloyd at 21:14.8.

Jacob Stevens, the Braxton had four only one of Braxton's

Coach Jennifer 20:43.7. Third place everyone's efforts es-

their last invitational Coach Berry antici-

pates that Doddridge Braxton's next com- and Williamstown will

work better as a team."

Braxton XC runners' individual results in Frank Young Memorial Invitational					
Runner	Time	Place			
Laura Cain	20:43.7	2nd			
Addison Lloyd	21:14.8	3rd			
Bethany Payne	21:59.2	6th			
Teagan Huff	22:59.3	8th			
Heidi Payne	24:07.0	12th			
Lindsay Tetrick	24.42.4	15th			
Jacob Stevens	21;41.4	18th			

BCHS volleyball girls score their first win of season

By Shirley Shuman

varsity volleyball the Lady Hawks 3-1. team's first win came Last week went the Keener commented, team has three games against South Har- other way as Gilmer "The girls are begin- this week.

The Lady Eagles The girls outscored Braxton.

rison in recent play. won a 3-0 match over ning to talk more and

Coach Melissa She noted that the

Get the most up to date sports coverage. Check out the Citizens' News

for Braxton County High School Eagles **sports**

and the Democrat-Central for Braxton County Middle School Knights stories, stats, and photographic coverage!



FLATWOODS COMMUNITY CENTER	1,000.00
FRAMETOWN COMMUNITY CENTER	1,000.00
ROSEDALE SENIOR CITIZENS CENTER	2,000.00
BRAXTON CO LOCAL VISITORS BUREAU	66,801.69
BADZIK PRINTING SERVICE, INC	173.18
AGGREGATE	64.51

HEATERS COMMUNITY

BADZIK PRINTING SERVICE, INC	173.18
AGGREGATE	64.51
HOTEL/MOTEL FUND HOTEL-M	
BRAX CO FAIRS & FESTIVALS CE	,
MID STATE ARCHERS	2,250.00
WEST VIRGINIA BASS FEDERATI	
HOTEL/MOTEL FU	
BURNSVILLE PUBLIC LIBRARY	5,000.00
GASSAWAY PUBLIC LIBRARY	5,000.00
HOTEL/MOTEL FU	
SUTTON PUBLIC LIBRARY	5,000.00
Fund Total	<u>117,558.90</u>
Fund 037	
ENHANCED 911 EQUIPMENT	
MOTOROLA SOLUTIONS, INC	25,976.78
Fund Total	<u>25,976.78</u>
Fund 056 ASSESSOR'S VALUATION FUND A	SSESSOR'S VALUATION FUND
BRAXTON CITIZENS' NEWS	62.48
ASSOCIATION OF WV ASSESSOF	
QUILL CORP	633.12
OFFICE DEPOT	628.17
PTS SOLUTIONS, INC	144.00
WV PERS	3.841.74
EVANS AUTO LLC	1,501.97
GLOBAL SCIENCE & TECH INC	610.00
JESSICA HARPER	82.15
MARK LEROSE FORD	22,739.00
FIFTH THIRD BANK	2,445.94
DE LAGE LANDEN FINANCIAL SE	
BARKER LAND AND CONSULTING	
J.D. POWER	60.00
SHALEE NOTTINGHAM	94.64
PAYROLL CLEARING A/C	34,652.33
AGGREGATE	86,123.01
Fund Total	163,797.49
Fund 059	
CONCEALED WEAPONS O	ONCEALED WEAPONS
QUILL CORP	460.99
FIFTH THIRD BANK	137.80
JEFFERY S STARCHER	600.00
ID VILLE	2,779.43
AGGREGATE	2,454.51
Fund Total	<u>6,432.73</u>
Fund 73	
SPECIAL LAW ENFORCEMENT IN	VESTIGATION
INVESTIGATIVE SCELREVVIEC E	WSE S T FALL 200.00
AGGREGATE	64.51
Fund Total	<u>264.51</u>
Fund 207	
AMERICAN RESCUE PLAN ACT	
GRANMTSID - S TATE FORD	133,227.00
STRYKER SALES, LLC	39,887.70
GLOBAL EMERGENCY VEHICLES	
Fund Total	<u>232,154.70</u>
Fund 369	
DEPLITY SHERIFF PENSION SHE	RIFE-LAW ENFORCEMENT

DEPUTY SHERIFF PENSION SHERIFF-LAW ENFORCEMENT

WV DEP SHERIFF'S RET SYSTEM 1,368.00 **Fund Total** 1,368.00 Fund 371 HEALTH INSURANCE PREMIUM PROGRAM INSURANCE PROGRAM - SEPEIA HEALTH INSURANCE PREMIUM PE 523,108.24

7,136.00
0,685.01
0,929.25
9,545.90
0

BCHS girls' soccer team wins Little Kanawha Conference

By Shirley Shuman

Last Saturday, the Lady Eagles defeated Ravenswood 2-1 to win the LKC Championship. As Coach Nate Smarr pointed out, this is Braxton's first LKC championship.

Nicholson scored both Braxton goals, and Bailey Pritt had an assist on each. In goal, Lauren Pritt had 11 saves. Coach Smarr said that his team "didn't play a good first half against Ravenswood and were to coach." down 1-0 at the end of the half." He added, "At halftime I told them Eagles. Tuesday, they

make the right passes. second half."

On second-half play, the coach commented, rently ranked #2 in the "Bailey made a couple In the win, Erica really good passes and Erica worked to put part of the game, but them in the goal. Every girl stepped up and played a part in us winning the game. This is the first LKC champion- ton hosted Lewis, and ship, and I couldn't ask tonight they play at for a better group of girls Hoover. Thursday they

The week had not started well for the Lady

we had to get back to played at Elkins and our style of playing and lost 12-0. Coach Smarr said of that game, "Obvi-The girls played a great ously the game did not go well for us. Elkins is a very good team curstate. We played decent defensively for the first they created a ton of scoring opportunities and capitalized."

Last night Braxplay at Riverside.

> Photos courtesy of Heather Pritt and Jennifer Grindo





A Photographic Look at... Photos courtesy of Proud Parents

2022 Halloween Pageant held October 8th



Titles from all over West Virginia visited Braxton County dressed in their best costumes to take part in the 2022 Halloween Pageant held at the Landmark Studio for the Arts on Saturday, October 8, 2022.



LEGAL NOTICES

Braxton Citizens' News, Page 15 October 11, 2022

Notice is hereby given that the following described tracts or lots of land or undivided interests therein in the County of Braxton and the tax liens that encumber the same which are delinquent for the nonpayment of taxes for the year 2021, will be certified to the Auditor for disposition pursuant to West Virginia Code 11A-3-44 on the 31st day of October 2022.

Upon certification to the Auditor, tax liens on each unredeemed tract or lot, or each unredeemed part thereof or undivided. Interest therein, shall be sold at public auction to the highest bidder in an amount which shall not be less than the taxes, interest and charges which shall be due thereon to the date of sale, as set forth in the following table:

Name of Person	Quantity of land	Local Description	Total amount of taxes, interest
Charged with taxes			and charges due to date
of sale			

If any of said tracts or lots remain unsold following the auction, they shall be subject to sale by Auditor without additional advertising or public auction such terms as the Auditor deems appropriate pursuant to 11A-3-48 of this code.

Any of the aforesaid tracts or lots, or part thereof or an undivided interest therein, may be redeemed by the payment to the undersigned Sheriff (or collector) before certification to the Auditor, of the total amount of taxes, interest and charges due thereon up to the date of redemption by credit card, cashier's check, money order, certified check or Untied States currency. Payment must be received in the tax office by the close of business on the last business day prior to the certification.

After certification to the Auditor, any of the aforesaid tracts or lots may be redeemed by an person entitled to pay the taxes thereon at any time prior to the sale by payment to the Auditor of the total amount of taxes, interest, and charges due thereon up to the date of redemption.

Given under my hand this 26th day of September 2022

Louis Dellamea **Original Signed**

Sheriff (or collector)	10-04	, 10-11, 10-18
COUNTY-BRAXTON TAXPAYER NAME	TAX YEAR-2021 DISTRIC PROPERTY DESCRIPTION	T-01-BIRCH TOTAL DUE
BARNES MILDRED DOBBINS	28.5AC OG STEER CREEK	75.70
BEARESE MAURICE K		
BENNETT RICHARD H &/OR	21.4AC ROSEDALE	244.90
BOGGS LINDA LIFE &	15AC WEST FORK	251.44
BRUNER LAND CO INC	1/2 OF 6.19AC	130.30
BURGESS GEORGE	4.7AC STRANGE CREEK	350.45
CADLE RONALD &/OR ANGELA		421.80
CALLAGHAN HELEN KAY	11.11% OF 41AC ALL MINS STEER	72.02
CALLAHAN HELEN KAY		
CALLAHAN HELEN KAY	11.11% OF ALL MINS 50 AC STEER	72.02
CALLAHAN HELEN KAY	11.11% OF ALL MINS 56.75 AC ST	72.02
CALLAHAN HELEN KAY		
CARTER ORAL J &/OR BEVERLY ANN	1.873 AC	348.02
CHAPMAN CAROLYN E &/OR	59AC ELK & BIRCH	727.84
CHAPMAN PRUDENCE HRS	OG 1/3 OF 115AC WEST FORK	77.72
CHENOWETH MITCHELL	4.25AC WEST FORK	111.22
CHENOWETH MITCHELL A &/OR	35.3AC SLEITH	
COOK E S	COG 96 AC STEER CK	91.61
COOK JACK D	1/3 OF 23.2AC STEER CK	164.84
COOK JACK D	1/3 OF 43.87AC STEER CK	191.63
COOK JACK D &/OR MARY Y	12AC TWO MILE FORK	214.75
COOK NORMA FAYE		
COOK NORMA FAYE BRAKE	80AC OG STRANGE CREEK	78.88
CORLIS MICHAEL &/OR DEBORAH	3.1AC DIADDA	849.46
COTTRILL CARLOS J & COURTNEY &	3AC WEST FORK	401.21
COTTRILL COURTNEY		
COX BETTY L & DIANE B DIX &	FRAMETOWN LOT 14 1.2AC	298.81

COOK NORMA FAYE		
COOK NORMA FAYE BRAKE	80AC OG STRANGE CREEK	78.88
CORLIS MICHAEL &/OR DEBORAH	3.1AC DIADDA	849.46
COTTRILL CARLOS J & COURTNEY &		
COTTRILL COURTNEY	.35AC MILL RUN	144.89
COX BETTY L & DIANE B DIX &	FRAMETOWN LOT 14 1.2AC	298.81
CUTLIP SHIRLEE L	OG 1/10 OF 26.5 AC WEST FORK	70.99
CUTLIP SHIRLEE L	OG 1/10 OF 22.18 AC WEST FORK	70.99
CUTLIP SHIRLEE L	OG 1/2 OF 48.5 AC WEST FK	72.38
CYRUS ELIZABETH ANN	9.5AC WALNUT FORK OF WEST FK	308.74
DEAN BILL C	1/2 OF 73AC OG ELK	77.37
DEAN BILL C	1/2 OF 61AC OG STRANGE CREEK	76.21
DEAN BILL C	1/2 OF 60AC OG STRANGE CREEK	76.04
DEAN BILL C	1/2 OF 129.51AC OG BIRCH	83.07
DOBBINS E B		
DOBBINS RENA & BESSIE	STEER CREEK	140.86
DUFFIELD KENNETH DAVID	1/2 OF .25AC N S ELK	502.23
DUFFIELD KENNETH DAVID	1/2 OF 25 SQ RODS ELK	97.15
DUFFIELD KENNETH DAVID	1/2 OF 0.144AC (23 SQ RDS) N S	80.56
DUFFIELD KENNETH DAVID	1/2 OF .68 AC ELK	95.63
DUFFIELD KENNETH DAVID	1/2 OF 66 SQ RDS ELK	75.52
DUFFIELD MARIE	1/4 OF 4.5AC COG STRANGE CREEK	70.99
DUFFY JAMES M		
EDCO MINERALS LLC	OG 1/8 OF 1/2 OF 48 AC SLEITH	72.02
EDCO MINERALS LLC	1/96 OF 25AC COG BIRCH	72.02
ELEMENTAL RESOURCES LLC	1/3 OF 76 AC OTHER MINERALS	72.02
ELK VALLEY LAND CORP		
ELK VALLEY LAND CORP		
ELONIS TIMOTHY	8.5AC S S ELK RIVER	125.30
ELONIS TIMOTHY		
ELONIS TIMOTHY		
FLINT MICHAEL RAY &/OR		
FLINT MICHAEL RAY &/OR		
FOX CAMDEN HRS		
FOX CAMDEN HRS		
FOX CAMDEN HRS		
FRAME FRED D HRS		
ERAME ERED D HRS		73 18

PISAPIA DOTTIE L		
PISAPIA DOTTIE L		
R & R OIL & GAS LLC		
SAMPLES IRVIN M & DARLENA		
SEARS DARRELL A &/OR	. 15AC MIDDLE RUN	831.88
SEXTON SARAH MARSHALL &	. 1/2 OF DIATTER RUN	342.40
SEXTON SARAH MARSHALL &		
SHACKLEFORD CIJA		
STALEY CHRIS &/OR		
STEELE MARCUS DEAN		
STEELE MARCUS DEAN		
STUMP JOHN S P O		
TANNER LISA R &/OR THOMAS N		
TANNER LISA R &/OR THOMAS N		
TEN-A-COAL COMPANY		
TEN-A-COAL COMPANY		
HARP RALPH &/OR PATTY		
THOMAS CATHERINE		
TYREE JAMES GORDON &/OR	. STRANGE CREEK	436.90
VILLERS NEDA K	. 2.21AC TATE	137.35
VILLERS NEDA KAY	. 51.85AC TATE	495.18
VILLERS NEDA KAY	. 31.45AC TATE	257.97
VILLERS NEDA KAY	. 31.45AC TATE	375.90
VILLERS NEDA KAY	. COG 1/8 OF 20 AC STEER CK	72.02
VILLERS NEDA KAY	. 1/8 OF 175AC COG STEER CREEK	77.05
WASYLYK DEBORAH ANN	. 35AC STEER CREEK	743.75
WATSON TABITHA L	. 64.5AC MIDDLE RUN	345.18
WATSON TABITHA L	. 5.35AC BIRCH	96.15
WATSON TABITHA L &	. 1.22AC MIDDLE RUN BIRCH RIVER	569.58
WATSON TABITHA L &	. 84.99AC MIDDLERUN-BIRCH RIVER	401.70
WATSON TABITHA L &	. 451.023AC MIDDLE RUN	2444.20
WATSON TABITHA L &		
WHITE TWILA	. 53.63AC INCL 7/8 OG ALL COAL	1618.22
WHITNEY CHARLES T &/OR	1/2 OF .25AC STRANGE CREEK	179.82
WHITNEY CHARLES T &/OR		
WHITNEY ERICA		
WOODS JACKIE D.		
WOODS JACKIE D.		

COUNTY-BRAXTON	TAX VEAR-2021	DISTRICT-02-BURNSVILLE
	TAX YEAR-2021 PROPERTY DESCRIPTION	TOTAL DUE
BALL JAMES W	PT OF LOT 4 W	VEST COBERLY ADD 736 51
	LOT 20 H&S A	
FRITZ DOBOTHY SHOLES		/IIIF 443.74
	PT LT 17 & 18 E	
	LOTS 17 & 18 E	
	LT 32 BROSIUS	
	LT 31 BROSIUS	
	LT 30 BROSIUS	
JOHNSON JACKIE L &/OR	LTS 4 AND PT	LTS 5 & 28572.57
JOHNSON JACKIE L &/OR	LOT 29 BROSI	US ADD114.53
	LT 3 BROSIUS	
	LT 2 BROSIUS	
	PT LT 1 BROSI	
KING CARLA		BERLY ADD256.21
MCPHERSON JOHN W		6 & 57 H&S ADD
WINE DAVID M &/OR SUZANN	E C PT LOT 2 HEFT	NER ADD85.93
WINE DAVID M &/OR SUZANN	E GPT LOT 2 HEFI	NER ADD
COUNTY-BRAXTON TAXPAYER NAME CONANT VALERIE K &/OR	TAX YEAR-202	1 DISTRICT-03-FLATWOODS
TAXPAYER NAME	PROPERTY DE	ESCRIPTION TOTAL DUE
CONANT VALERIE K &/OR	0.35 A SHAVEF	RSVILLE 346.55
KNIGHT SUSAN	P/O LOTS 28 &	48 343.50
LOCKARD JASON DAVID	1.03AC GY JUN	NCTION 2711.45
RADER WOODROW L &/OR	1.25AC GRANN	NY'S JUNCTION 1020.62
KNIGHT SUSAN LOCKARD JASON DAVID RADER WOODROW L &/OR SOLIS RAMON GARCIA &/OR	GRANNYS JUN	NCTION 0.39 AC 1079.10
TAVAREZ ANDRES LOPEZ	SALT LICK 0.47	SCRIPTION TOTAL DUE RSVILLE 346.55 48 343.50 NCTION 2711.45 NY'S JUNCTION 1020.62 NCTION 0.39 AC 1079.10 72AC 131.79
	TAX VEAR-202	1 DISTRICT-04-GASSAWAY
	PROPERTY DE	DISTRICT-04-GASSAWAY SSCRIPTION TOTAL DUE 27 BLK 29
BONAZZO JOHN W JB	PART OF LOT	27 BLK 29 328 03
CITY NATIONAL BANK	LOTS 17 & 18 I	BIK 20 682 78
COOL LESTER A &/OB ALBEI	RTA J LOT 30 BLK 20) 283 75
		25 BLOCK 4 1269.60
DOBBINS TERBY I	I OT 21 BLK 4 (GASSAWAY 1111.61
		BLK 6 1454.77
	LOT 26 BLK 25	
	JE G L CO ADDN	
	LOT 16 BLK 23	
	LOTS 24 & 25	
HOFFMAN CHARLES M & JUI	DITHN S ELK LOT 1	00 X 281 X 110 X 267.61
JARVIS WYONETTA J LIFE &	LOT 6 BLK 22.	
JONES NANCY		43 ELK
KENTON MEADOWS CO INC.		
		& PT LOT 17 BLK 411.22
		K
BADER JACK L & WOODROW	L G L CO ADD L	OTS 86 PT LOTS 87 1325.99
	RA JO 89 & 90 (G L CO ADD 1167.36
RADER JACK L &/OR BARBAR		ART LOT 56 234.63
RADER JACK L &/OR BARBA RATLIFF SHERRY L LIFE & JU	ILIE LOT 57 AND PA	
RADER JACK L &/OR BARBA RATLIFF SHERRY L LIFE & JU SLC OF BRAXTON CO INC	ILIE LOT 57 AND PA	ART LOT 56234.63 DT 23 BLK 6
RADER JACK L &/OR BARBAH RATLIFF SHERRY L LIFE & JU SLC OF BRAXTON CO INC SMARR LARRY JOE &/OR	ILIE LOT 57 AND P/ LOT 24 P/O LC	ART LOT 56234.63 DT 23 BLK 6
RADER JACK L &/OR BARBAH RATLIFF SHERRY L LIFE & JU SLC OF BRAXTON CO INC SMARR LARRY JOE &/OR STOUT TAFFEY ANN	ILIE LOT 57 AND P/ LOT 24 P/O LO LOT 17 AND P/	ART LOT 56234.63 DT 23 BLK 6

FRAME FRED D HRS			STOUT TAFFEY ANN	LOT 13 BLK 7	
FRAME FRED D HRS	OG 1/7 OF 107 AC DUCK	73.18	STOUT TAFFEY ANN	LOT 12 BLK 7	
FRAME FRED D HRS					
FRAME FRED D HRS			COUNTY-BRAXTON TAXPAYER NAME	TAX YEAR-2021	DISTRICT-05-HOLLY
FRAME FRED D HRS			TAXPAYER NAME	PROPERTY DESCRIPTION	TOTAL DUE
FRAME FRED D HRS				ALL MINERALS 30.05 AC	
FULKS JOHNNY &/OR PATRICIA			BALDWIN LARRY &/OR JANET	1.5AC BENS RUN	
GIBSON MICHAEL D ET AL				13.68AC BENS RUN	
GIBSON MICHAEL DAVID WOLFGANG			BALDWIN LARRY &/OR JANET	1AC BENS RUN	77.05
GIBSON SAMUEL J &/OR SANDRA L			BALDWIN LARRY &/OR JANET		73.03
GREENLIEF SUSAN ANNIE DOBBINS			BARNETTE TIMOTHY &/OR	BENS RUN 3.0 AC	
HERSMAN ELVA & CLYDE					
HERSMAN ELVA & CLYDE				3A GRANNYS CREEK	
HOWELL CAROL SEE &/OR WILLIAM			BONAZZO JOHN W JR&/OR	2AC SALT LICK CK	601.43
JONES JAY &					
JONES JAY & LACY				1.40AC CARPENTERS FOR	
KEENER RALPH EDWARD ET AL			BROOKS RUN MINING		RCH138.35
KENTON MEADOWS	14.768 SQ FT ELK	241.90	BROOKS RUN MINING COMPANY LLC	C 44/1584 OF 235AC LITTLE E	SIRCH117.41
KENTON MEADOWS	OG 2 AC. DUCK	72.02			
KENTON MEADOWS					
KENTON MEADOWS					
KENTON MEADOWS	OG 18 AC. STEER CK	73.70			
KENTON MEADOWS CO INC		834.95			
KENTON MEADOWS CO INC KENTON MEADOWS CO INC		2233.14		11% OF 21AC COAL WTS S 12.10% OF 60AC COAL	TONET OK /2.02
KENTON MEADOWS CO INC KENTON MEADOWS CO INC		0/0.12		GRANNYS CREEK P/O LOT GRANNYS CREEK LOTS 12	0 17
KENTON MEADOWS CO INC				GRANNYS CREEK LOTS 12	
KENTON MEADOWS CO INC				GRANNYS CREEK LOT 11.	102 10 102 17
KENTON MEADOWS CO INC				GRANNYS CREEK LOT 7	
KENTON MEADOWS COMPANY INC		04.70		GRANNYS CREEK LOT 7	
KENTON MEADOWS COMPANY INC		0/0.10			2 3 4 5 & 125.30 72 94
KING BERNICE M		72.02			
KING TIMOTHY E &/OR		673 10			AIT 72.02
LEGG IONA LIFE& RICHARD T &					
LEMON LENNIE D & CARR AMANDA &					
LEWIS MARJORIE	1/7 OF OG 7 75 AC MUL CK	72 02			
LEWIS MARJORIE	1/7 OF OG 27 AC MILL CK	72.02			
LOCKARD RICHARD A	10 57AC SUBVEY FRAMETOWN	829 92			
MARSHALL TABITHA & SARAH E					
MARSHALL TABITHA L & SARAH E		425.83			
MCCUMBERS VIRGINIA GAIL	25AC WEST FORK	268 02			
MCCUMBERS VIRGINIA GAIL					
MCCUMBERS VIRGINIA GAIL					
MCCUMBERS WILLIAM R & LOIS A					
MEADOWS CHARLES KENTON II				LITTLE BIRCH RIVER	
MEADOWS CHARLES KENTON II					
MEADOWS CHARLES KENTON II	19AC L BOCK CAMP	85.59		LITTLE BIRCH RIVER 83.16	
MEADOWS CHARLES KENTON II	1/2 OF 85AC COG STEER CREEK				
MEADOWS CHARLES KENTON II					
MEADOWS CHARLES KENTON II				591/960 71.8AC LITTLE BIR	
MEADOWS FAMILY			COASTAL COAL-WEST VIRGINIA LLC	120/960 71.8AC LITTLE BIR	CH163.31
MINNEY RODNEY T	P/O LOT 17 DEER RUN EST	100.17	COASTAL COAL-WEST VIRGINIA LLC	105/960 71.8AC LITTLE BIR	CH151.59
MITCHELL STEVEN HUGH			COASTAL COAL-WEST VIRGINIA LLC	CARPENTERS FORK 69.0A	C512.28
MITCHELL STEVEN HUGH	16.88AC TWO MILE RUN	216.26		40AC LITTLE BIRCH RIVER	
MITCHELL STEVEN HUGH			COASTAL COAL-WEST VIRGINIA LLC	9.5AC BIRCH	165.50
MITCHELL STEVEN HUGH			COASTAL COAL-WEST VIRGINIA LLC	WOLF CREEK 85.13AC 176	2724.38
NETTLES BRENT				WOLF RIDGE 70.34 AC 177	
NICHOLAS DARRELL			COASTAL COAL-WEST VIRGINIA LLC	1.98C WOLF 1779	608.77
NICKELL BARBARA LOSCH			COASTAL COAL-WEST VIRGINIA LLC	WOLF CREEK 59.28 AC 174	81003.81
OHIO VALLEY UNIVERSITY INC			COASTAL COAL-WEST VIRGINIA LLC	21.96AC WOLF CREEK	250.95
OHIO VALLEY UNIVERSITY INC				191.84AC WOLF & LICK RU	
ORNDORFF HELEN				22.21AC WOLF CREEK 178	
ORNDORFF HELEN			COASTAL COAL-WEST VIRGINIA LLC	4AC SPRUCE FORK OF WC	LF CREEK140.37
AINTIFF ELIZABETH G			COASTAL COAL-WEST VIRGINIA LLC	LITTLE BIRCH RIVER	294.16
PAINTIFF RICHARD JR			COASTAL COAL-WEST VIRGINIA LLC	2AC LITTLE BIRCH	101.17
PETTY BONNIE L & NORMAN R &			COASTAL COAL-WEST VIRGINIA LLC	10AC LITTLE BIRCH	212.74
PETTY BONNIE L & NORMAN R &			COASTAL COAL-WEST VIRGINIA LLC	LITTLE BIRCH 25.0 AC	256.97
PETTY BONNIE L & NORMAN R &	COAL 35 AC STEER CK	72.02			
PISAPIA DOTTIE L				10AC CRITES MT	
PISAPIA DOTTIE L	OG 1/2 OF 125 AC N S ELK	82.58		WTS LITTLE BIRCH RIVER	
PISAPIA DOTTIE L					
PISAPIA DOTTIE L	UG 1/3 UF 1/4 UF 19.5 AC SLEIT	72.02			
PISAPIA DOTTIE L			CUGAR LUKETTA N & SANDRA D	6.91AC GRANNYS CREEK.	858.24
	1/3 OF 1/2 19.25AC OG L SLETTH			Please continue to	LEGALS name 16
PISAPIA DOTTIE L	1/3 OF 1/2 125.93AC OG L SLETT	/4.19			



LEGAL NOTICES

Citizens' News, Page 16 ctober 11, 2022



		Braxton Citize: Octobe:
		LEGALS page 15
COOK JOHN	L	
COOK JOHN	L	
		GHAM &/OR
COX DARIUS	6 K	
COX SUMME	RS H &/	OR JOANNE W
		WN
ELK VALLEY	LAND	
FLOYD CHRI	STOPHE	R 0
		AVID
		&/OR &
		α
GREGORY		ANE
GROVES TR	۵۱/IS ۶/۵	PR
HOLLAND JC	0 M N M &	OR MALIA D
		YANT
KENCHIOVA	CHRIST	INA LARAE
KENTON ME	ADOWS	CO INC
KENTON ME	ADOWS	CO INC
I FMON NFA		
MARSH CHE	STER	
		PR
		R
MEADOWS K	ENTON	CO INC
PETTIT MAR	TIN M H	RS
RADER WOO	DROW L	_ANTA
RATLIFF HEF	RBERT L	EE
ROBEY CHA	RLES H	
ROWAN HUF	SEL JR	
ROWAN HUF	SHEL G	JR
		٦
		٦
		٦
		R &/OR
		;
		;
UTT JERRY		
WALTON FLC	DRENCE	E
WEDOTED O		Е
		ER CO
	DREU	
WTALL JEFF		
COUNTY-BR		
TAXPAYER N		
		LLC
ATCO LLC		

TAXPAYER NAME ASHTON REALTY CO LLC	PROPERTY DESCRIPTION	TOTALDUE
ASHTON REALTY CO LLC	2 03AC N S ENTERPRISE DRIVE	72.02
ATCO LLC	1.88 AC ELK	212.74
BAKER JESSE F		
BAKER JESSE F BAKER PAMELA		
BOLLINGER RICHARD D &/OR	N S ELK 0.625 AC (OR 2/5 AC)	677.08
BOSTIC TIMOTHY PAUL		
BOSTIC TIMOTHY PAUL BOTLEY E J		
BRAMBLE RUSSELL &/OR	10.44AC CEDAR	350.45
BROOKS RUN MINING CO LLC		
BROWN BRYAN K &/OR BROWN GLADYS		
BROWN GLADYS	1/4 OF 4/5 121AC OG LITTLE	74.86
BROWN GLADYS	1/4 OF 4/5 26AC OG LITTLE	72.02
BURNS PAUL S CALLAHAN HELEN KAY		
CARPENTER JOYCE A & KENNETH	EA SHAVERS FORK	325.31
CARR KIMBERLY G	17.10AC SUGAR CREEK	914.35
CARR WILLIAM ALLEN CLAWSEY MARY CRAWFORD		
CLAWSEY MARY CRAWFORD		
CLAWSEY MARY CRAWFORD		
CLAWSEY MARY CRAWFORD CLAWSEY MARY CRAWFORD		
CLAWSEY MARY CRAWFORD		
CLAWSEY MARY CRAWFORD		
CLAWSEY MARY CRAWFORD CLAWSEY MARY CRAWFORD		
CLAWSEY MARY CRAWFORD	1/2 OF 1/3 OF 1/2 115AC COG	73.03
COASTAL COAL-WEST VIRGINIA LLC	42.5AC 1764 BUFFALO	387.64
COASTAL COAL-WEST VIRGINIA LLC COASTAL COAL-WEST VIRGINIA LLC		
CONLEY CONNIE L	CARROLL ADDITION LOTS 17 18 19	237.87
CONSTRUCTION MANAGERS INC	2.05AC ELK RIVER	6389.39
COOK AMY		
COOK AMY		
COOK AMY	STUART ADD LOTS 172 173 174	129.81
DEAN DARRELL N ET AL DEAN DARRELL N ET AL		
DOLECEK QUENTIN &/OR PATRICIA	GRASS LICK 13.5 AC	183.55
DOLECEK QUENTIN &/OR PATRICIA	GRASS LICK 3.12 AC	110.17
DOLECEK QUENTIN &/OR PATRICIA ELEMENTAL RESOURCES LLC	GRASS LICK	210.68
FIELDS MICHAEL D &/OR	50 ALL MINS EXCEPT COG CEDAR . 	
FRAME JOSEPH GREGG	1/3 OF 42AC OG CROOKED FORK	72.86
FRAME JOSEPH M & MELISSA FRAME MARSHALL	1/3 OF 61.87AC OG BIRCH	74.19
FRAME MARSHALL FRAME MARSHALL	STUART ADD LOT 198 STUART ADD I OT 199	89.12 269.37
FRAME MARSHALL A	LOT 200 STUART ADD	138.35
FRAME MARSHALL A		
FRAME MARSHALL M &/OR FRAME RICK		
FRAME RICK	2/3 OF 1.8AC OG CROOKED FORK	72.02
FRAME RICK		
FRAME RICK FRAME RICK		
FRAME RICK	2/3 OF 4.5AC OG CROOKED FORK	72.02
FRAME RICKY WAYNE		
FRAME RICKY WAYNE FRAME TERESA A &/OR		
GASSAWAY GLENVILLE PT	0.65 AC & RW	3353.85
GERWIG JEROD R		
GILLESPIE DOLLIE HRS GILLESPIE W S		
GIVEN BOBBY LEE	10.05 ACRES	196.65
GUNTER MARK ALLEN	0.20 ACRES	105.20
HACKER BARBARA A &/OR KENNETH HALL KENNETH &/OR LINDA SUE		
HANKS HERBERT S &/OR IDA ELLEN	4AC N S ELK	85.09
HARRIS JAMES A	1/14 OF 32.25AC BIRCH	74.54
HARRIS JAMES A HARRIS JAMES A		
HARRIS ROBERT M	1/14 OF 32.25AC BIRCH	74.54
HARRIS ROBERT M	LAUREL RUN	106.36
HARRIS ROBERT M HAYES ANTHONY DAVID &/OR		
HAYS JOHN NOLAN	1/6 OF 60AC OG BIG BULL RUN	72.02
HAYS JOHN NOLAN	1/12 OF 101AC OG BIG BULL RUN	72.02
HAYS JOHN NOLAN HOYLMAN LARRY R		
JENKINS GLENNA LOUISE	2AC STEER CREEK	445.93
JOHNSON JACKIE L &/OR	STUART ADD LOT 21	135.70
KEATON CHARLES ESTATE ET AL KENDALL LESLIE MARSHALL		
KENTON MEADOWS	29AC PLANTATION FORK	289.13
KENTON MEADOWS	NS ELK 68.0 AC	582.65
KENTON MEADOWS KENTON MEADOWS	P/O LOT 11 FRAME LOTS	133.34
KENTON MEADOWS	85.5AC COAL STEER CREEK	74.37
KENTON MEADOWS CO INC	ELK 7.90 AC	154.43
KENTON MEADOWS CO INC		
KENTON MEADOWS CO INC KENTON MEADOWS CO INC		
KENTON MEADOWS CO INC	25AC S S ELK	95.13
KENTON MEADOWS CO INC		
KENTON MEADOWS CO INC KENTON MEADOWS CO INC		
KENTON MEADOWS CO INC	P/O LOT 11 FRAME LOTS 35 X 100	83.07
KENTON MEADOWS CO INC	1.73AC N S ELK	148.41

COUNTY-BRAXTON	TAX YEAR-2021 DISTRICT	
TAXPAYER NAME ASHTON REALTY CO LLC	PROPERTY DESCRIPTION	72 02
ATCO LLC	2.03AC N S ENTERPRISE DRIVE	260.95
ATCO LLC		
BAKER JESSE F BAKER JESSE F		
BAKER PAMELA		
BOLLINGER RICHARD D &/OR		
BOSTIC TIMOTHY PAUL BOSTIC TIMOTHY PAUL		
BOTLEY E J	GRANNYS CREEK	294.16
BRAMBLE RUSSELL &/OR	10.44AC CEDAR	350.45
BROOKS RUN MINING CO LLC BROWN BRYAN K &/OR	1.03 AC TRACT A LITTLE	422.82
BROWN GLADYS		
BROWN GLADYS	1/4 OF 4/5 121AC OG LITTLE	74.86
BROWN GLADYS		
BURNS PAUL S CALLAHAN HELEN KAY		
CARPENTER JOYCE A & KENNETH	EA SHAVERS FORK	325.31
CARR KIMBERLY G	17.10AC SUGAR CREEK	914.35
CARR WILLIAM ALLEN CLAWSEY MARY CRAWFORD		
CLAWSEY MARY CRAWFORD		
CLAWSEY MARY CRAWFORD		
CLAWSEY MARY CRAWFORD		
CLAWSET MART CRAWFORD		
CLAWSEY MARY CRAWFORD	1/2 OF 1/3 OF 1/2 OF 87AC OG	72.02
CLAWSEY MARY CRAWFORD		
CLAWSEY MARY CRAWFORD CLAWSEY MARY CRAWFORD		
COASTAL COAL-WEST VIRGINIA LLC	42.5AC 1764 BUFFALO	387.64
COASTAL COAL-WEST VIRGINIA LLC		
COASTAL COAL-WEST VIRGINIA LLC CONLEY CONNIE L		108.20
CONSTRUCTION MANAGERS INC		
COOK AMY	STUART ADD LOT 179 25.0X120.0	82.06
COOK AMY		
DEAN DARRELL N ET AL	1/2 OF 12.5AC OG CEDAR	72.02
DEAN DARRELL N ET AL		
DOLECEK QUENTIN &/OR PATRICIA DOLECEK QUENTIN &/OR PATRICIA		
DOI ECEK QUENTIN &/OB PATRICIA	GBASSLICK	210.68
ELEMENTAL RESOURCES LLC		
FIELDS MICHAEL D &/OR FRAME JOSEPH GREGG		
FRAME JOSEPH GREGG		
FRAME MARSHALL	STUART ADD LOT 198	89.12
FRAME MARSHALL FRAME MARSHALL A		
FRAME MARSHALL A		
FRAME MARSHALL M &/OR	7.04 AC STUMBO RUN	362.47
FRAME RICK		
FRAME RICK		
FRAME RICK	2/3 OF 4.16AC OG CROOKED FORK	72.02
FRAME RICK		
FRAME RICK FRAME RICKY WAYNE		
FRAME RICKY WAYNE	1/3 OF 42AC OG CROOKED FORK	72.86
FRAME TERESA A &/OR		102.17
GASSAWAY GLENVILLE PT GERWIG JEROD R	0.65 AC & RW 17 09 AC TWO LICK BUN	3353.85
GILLESPIE DOLLIE HRS		
GILLESPIE W S		
GIVEN BOBBY LEE		
HACKER BARBARA A &/OR KENNETH		
HALL KENNETH &/OR LINDA SUE	34AC O'BRIEN	235.25
HANKS HERBERT S &/OR IDA ELLEN HARRIS JAMES A		85.09
HARRIS JAMES A HARRIS JAMES A		
HARRIS JAMES A	5/112 OF 170AC OG BEAR RUN	72.02
HARRIS ROBERT M HARRIS ROBERT M		
HARRIS ROBERT M		
HAYES ANTHONY DAVID &/OR	33.50AC LAUREL RUN	542.38
HAYS JOHN NOLAN HAYS JOHN NOLAN		
HOYLMAN LARRY R	278.99 AC CEDAR	1285.85
JENKINS GLENNA LOUISE		
JOHNSON JACKIE L &/OR KEATON CHARLES ESTATE ET AL		
KENDALL LESLIE MARSHALL	10.38AC LITTLE BUFFALO	312.25
KENTON MEADOWS	29AC PLANTATION FORK	289.13
KENTON MEADOWS KENTON MEADOWS	NS ELK 68.0 AC P/O L OT 11 FRAME L OTS	582.65
KENTON MEADOWS	2AC COG ELK RIVER	72.02
KENTON MEADOWS	85.5AC COAL STEER CREEK	74.37
KENTON MEADOWS CO INC KENTON MEADOWS CO INC		
KENTON MEADOWS CO INC KENTON MEADOWS CO INC		
KENTON MEADOWS CO INC	3.52AC N S ELK	873.13
KENTON MEADOWS CO INC		
KENTON MEADOWS CO INC KENTON MEADOWS CO INC		
KENTON MEADOWS CO INC	LOT 9 FRAME LOTS	117.25
KENTON MEADOWS CO INC		
KENTON MEADOWS CO INC	1.73AC N S ELK	148.41

	KENTON MEADOWS CO INC	. 2.24AC ALL MINS TIMBER	. 72.02
١	KENTON MEADOWS CO INC	5.59AC ALL MINS TIMBER	. 72.02
	KENTON MEADOWS CO INC	40AC OG BUFFALO	. 78.04
	KENTON MEADOWS COMPANY KENTON MEADOWS INC	1.10AC N S ELK	. 119.25
	KNIGHT KELLY LEON LAFFERTY CHRISTOPHER P	BUTCHERS RUN	. 450.68
	LEMON LUCINDA & JAMES A SMITH MATTHEWS PHYLLIS &	OTTER 1/3 OF .33AC CHEMICAL TOWN	. 1324.46 . 106.36
9	MEADOWS C K II MEADOWS C K II		
	MEADOWS C K II MEADOWS C K II		
	MEADOWS C K II MEADOWS CHARLES K II	1.37AC S S ELK	. 252.28
	MEADOWS CHARLES K II MEADOWS CHARLES K II &/OR	2.2AC N S ELK	. 733.43
,	MEADOWS CHARLES KENTON II MEADOWS CHARLES KENTON II	PIDGEON RESTAURANT NO T INCLUD.	. 3442.34
	MEADOWS CHARLES KENTON II MEADOWS CHARLES KENTON II	2.95AC N S ELK	. 99.15
	MEADOWS CHARLES KENTON II	2.24AC RACCOON	. 118.25
	MEADOWS CHARLES KENTON II MEADOWS CHARLES KENTON II	6.06AC BUFFALO	. 1295.31
	MEADOWS CHARLES KENTON II MEADOWS CHARLES KENTON II	3AC BUFFALO CREEK	. 91.12
	MEADOWS CHARLES KENTON II MEADOWS CHARLES KENTON II	LOT 19 FRAME LOTS 150X87.5	. 243.90
	MEADOWS CHARLES KENTON II MEADOWS CHARLES KENTON II	LOT 15 FRAME LOTS 150.87.5	. 313.25
	MEADOWS CHARLES KENTON II MEADOWS CHARLES KENTON II	1.12AC N S ELK-FRAME LOTS	. 170.51
	MEADOWS CHARLES KENTON II MEADOWS CHARLES KENTON II	P/O LOT 7 FRAME LOTS OR 1.73AC	. 224.80
	MEADOWS CHARLES KENTON II MEADOWS CHARLES KENTON II	P/O LOT 7 FRAME LOTS 185.2X180	. 74.02
1 9	MEADOWS CHARLES KENTON II	LOT FRAME LOTS 20X230	. 80.07
9	MEADOWS CHARLES KENTON II	7AC N S ELK	. 295.17
	MEADOWS CHARLES KENTON II	2.12AC N S ELK	. 390.65
	MEADOWS CHARLES KENTON II MEADOWS CHARLES KENTON II	73AC COAL STEER CREEK MINED OU.	. 81.40
	MEADOWS CHARLES KENTON II MEADOWS CHARLES KENTON II	5AC COAL STEER CREEK	. 72.02
	MEADOWS CHARLES KENTON II MEADOWS CHARLES KENTON II	105.44AC COAL MINED OUT OTTER	. 79.89
	MEADOWS CHARLES KENTON II MEADOWS CHARLES KENTON II	&/OR 48AC N S ELK RIVER	. 2538.20
	MEADOWS CHARLES KENTON II MEADOWS CHARLES KENTON II		
4	MEADOWS CHARLES KENTON II MEADOWS FAMILY LLC	ET A LOT 17 FRAME LOTS	. 594.70
+ 6	MICHELL STEVEN HUGH MOLLOHAN JANE C HRS	90AC O'BRIEN FORK	. 416.28
	MOLLOHAN JANE C HRS MOLLOHAN JANE C HRS MOORE DONNA	4/5 OF 1/2 308AC OG SYCAMORE	. 94.79
D	MOORE DONNA MOORE DONNA MOORE DONNA	1/3 OF 1/2 108.25AC COAL STEER	. 72.02
J	MOORE DONNA	1/3 OF 44AC OG STEER CREEK	. 72.86
	MOYERS RICHARD D OLDER PEGGY ET AL	1/7 OF 267.72AC ALL MINS	. 80.07
	OLDER PEGGY S ORNDORFF HELEN	1/7 OF 87/528 OF 1808AC COAL	. 72.51
	PAINTIFF ELIZABETH G PETRO LINDO LLC	1/3 OF 76AC COAL SUGAR CREEK	. 72.51
R E	PETTY BONNIE L & NORMAN R & PETTY BONNIE L & NORMAN R &		
	PETTY BONNIE L & NORMAN R & PIERSON RICKIE LEE	1/6 OF 58.80AC OG	. 72.02
	POSEY BETTY. RADER JACK L	3/5 OF 107AC CEDAR	. 89.43
	RADER JACK LEE RADER WOODROW L	15.50AC RACCOON CREEK	. 422.32
	RADER WOODROW L	LITTLE OTTER 83.89 AC OAS	. 520.75
	RADER WOODROW L	OTTER 2 LOTS 150.0X82.0X150.0X	. 232.84
	RADER WOODROW LANTA RATLIFF HERBERT LEE	PEIFFERS FORK	. 2095.36
	RATLIFF HERBERT LEE &/OR REGAN FAYE P ET AL	1/5 OF 88.94AC ALL MINS EXCEPT	. 73.84
	REID WANDA UTT REXROAD MARGARET ANN	1/3 OF 112AC MINERALS PEIFFERS	. 79.72
	RIFFLE CRAIG LEE RIFFLE CRAIG LEE	1/6 OF 139.1AC ALL MINS EXCEPT	. 74.86
	ROBBINS TIMOTHY A &/OR ROBINSON KEVIN		
	SCHNIDER STEVEN MICHAEL		
	SCHNIEDER STEVEN MICHAEL	1/4 OF 53.52AC OG CEDAR	. 72.69
	SETTERS RICHARD CLAYTON		. 188.62
	SHACKLEFORD CIJA SHAFER BARBARA SILITCH PETER	1.92AC POLEMIC	. 224.80
	SINGLETON WILLIAM CHASE	SUGAR CRK	. 445.44
	SMALLWOOD JAMES W	1/5 OF 19.52AC OG CEDAR	. 72.02
_	SMITH BETTY S	1/5 OF 75AC OG CEDAR	. 73.03
2	SMITH BETTY S SMITH BETTY S	1/3 OF 32AC OG CEDAR	. 72.19
9	SMITH BETTY S SMITH BETTY S	1/3 OF 5AC OG CEDAR	. 72.02
	SMITH BETTY S STALNAKER CLARA ET AL		
	STALNAKER CLARA M ET AL TETER BRANDON LEE	72.75AC OG CROOKED FORK	. 84.75 . 172.84
	TETER BRANDON LEE THOMPSON HARRY SAMUEL LEE THOMPSON HARRY SAMUEL LEE &	72.75AC OG CROOKED FORK LOT B CHEMICAL TOWN CEDAR PERKINS FORK OF CEDAR	. 84.75 . 172.84 . 780.66 . 82.58
	TETER BRANDON LEE THOMPSON HARRY SAMUEL LEE THOMPSON HARRY SAMUEL LEE & TOLER MARTY THOMAS TOMEY LINDA	. 72.75AC OG CROOKED FORK LOT B CHEMICAL TOWN CEDAR PERKINS FORK OF CEDAR 2.67 AC CEDAR CREEK BIRCH.	. 84.75 . 172.84 . 780.66 . 82.58 . 1171.62 . 144.39
	TETER BRANDON LEE THOMPSON HARRY SAMUEL LEE THOMPSON HARRY SAMUEL LEE & TOLER MARTY THOMAS TOMEY LINDA TOMEY LINDA	72.75AC OG CROOKED FORK LOT B CHEMICAL TOWN CEDAR PERKINS FORK OF CEDAR 2.67 AC CEDAR CREEK BIRCH WTS LITTLE BIRCH RIVER	.84.75 .172.84 .780.66 .82.58 .1171.62 .144.39 .85.91
	TETER BRANDON LEE THOMPSON HARRY SAMUEL LEE THOMPSON HARRY SAMUEL LEE & TOLER MARTY THOMAS TOMEY LINDA UMANETZ STEPHEN VILLERS DONZELLA	72.75AC OG CROOKED FORK LOT B CHEMICAL TOWN CEDAR PERKINS FORK OF CEDAR 2.67 AC CEDAR CREEK BIRCH WTS LITTLE BIRCH RIVER 1/2 OF 5.09AC CEDAR 1/10 OF .5AC COON CREEK	.84.75 .172.84 .780.66 .82.58 .1171.62 .144.39 .85.91 .354.96 .72.02
	TETER BRANDON LEE THOMPSON HARRY SAMUEL LEE THOMPSON HARRY SAMUEL LEE & TOLER MARTY THOMAS. TOMEY LINDA UMANETZ STEPHEN VILLERS DONZELLA. VILLERS DONZELLA. WESTFALL JAMES WILLIAM &/OR	. 72.75AC OG CROOKED FORK LOT B CHEMICAL TOWN CEDAR PERKINS FORK OF CEDAR 2.67 AC CEDAR CREEK BIRCH WTS LITTLE BIRCH RIVER 1/2 OF 5.09AC CEDAR 1/10 OF .5AC COON CREEK 1/10 OF 7.25AC OG COON CREEK 2.61AC CEDAR CREEK	.84.75 .172.84 .780.66 .82.58 .1171.62 .144.39 .85.91 .354.96 .72.02 .72.02 .334.62
	TETER BRANDON LEE THOMPSON HARRY SAMUEL LEE THOMPSON HARRY SAMUEL LEE & TOLER MARTY THOMAS TOMEY LINDA UMANETZ STEPHEN VILLERS DONZELLA VILLERS DONZELLA WESTFALL JAMES WILLIAM &/OR WHITESEL JONATHAN D &/OR WICKETT IBIS J &/OR.	. 72.75AC OG CROOKED FORK LOT B CHEMICAL TOWN CEDAR PERKINS FORK OF CEDAR 2.67 AC CEDAR CREEK BIRCH WTS LITTLE BIRCH RIVER 1/2 OF 5.09AC CEDAR 1/10 OF 5.09AC CEDAR 1/10 OF 7.25AC OG COON CREEK 2.61AC CEDAR CREEK 0.659AC N S ELK 1.94AC NEW SURVEY RUSH FORK	.84.75 .172.84 .780.66 .82.58 .1171.62 .144.39 .85.91 .354.96 .72.02 .334.62 .289.09 .382.61
	TETER BRANDON LEE THOMPSON HARRY SAMUEL LEE THOMPSON HARRY SAMUEL LEE & TOLER MARTY THOMAS TOMEY LINDA UMANETZ STEPHEN VILLERS DONZELLA VILLERS DONZELLA WESTFALL JAMES WILLIAM &/OR WHITESEL JONATHAN D &/OR WICKETT IRIS J &/OR WILKERSON CHARLES &/OR ROBERT WILKERSON CHARLES &/OR ROBERT	. 72.75AC OG CROOKED FORK LOT B CHEMICAL TOWN CEDAR PERKINS FORK OF CEDAR 2.67 AC CEDAR CREEK BIRCH WTS LITTLE BIRCH RIVER 1/2 OF 5.09AC CEDAR 1/10 OF .5AC COON CREEK 1/10 OF 7.25AC OG COON CREEK 2.61AC CEDAR CREEK 0.659AC N S ELK 1.94AC NEW SURVEY RUSH FORK 5AC O'BRIEN FORK 20AC OBRIEN CREEK	.84.75 .172.84 .780.66 .82.58 .1171.62 .144.39 .85.91 .354.96 .72.02 .72.02 .334.62 .289.09 .382.61 .178.90 .122.27
	TETER BRANDON LEE THOMPSON HARRY SAMUEL LEE THOMPSON HARRY SAMUEL LEE & TOLER MARTY THOMAS TOMEY LINDA UMANETZ STEPHEN VILLERS DONZELLA VILLERS DONZELLA VILLERS DONZELLA WESTFALL JAMES WILLIAM &/OR WHITESEL JONATHAN D &/OR WICKETT IRIS J &/OR WICKETT IRIS J &/OR WILKERSON CHARLES &/OR ROBERT WILKERSON CHARLES &/OR ROBERT WILLIAMS MARY L WILLIAMS TERRY &/OR JENNY.	. 72.75AC OG CROOKED FORK . LOT B CHEMICAL TOWN . CEDAR . PERKINS FORK OF CEDAR . 2.67 AC CEDAR CREEK . BIRCH . WTS LITTLE BIRCH RIVER . 1/2 OF 5.09AC CEDAR . 1/10 OF 5.4C COON CREEK . 2.61AC CEDAR CREEK . 2.61AC CEDAR CREEK . 0.659AC N S ELK . 1.94AC NEW SURVEY RUSH FORK . 5AC O'BRIEN FORK . 20AC OBRIEN CREEK . 58AC S S ELK . 3.98AC POLEMIC RUN	.84.75 .172.84 .780.66 .82.58 .1171.62 .144.39 .85.91 .354.96 .72.02 .334.62 .289.09 .382.61 .178.90 .122.27 .260.32 .227.81
	TETER BRANDON LEE THOMPSON HARRY SAMUEL LEE THOMPSON HARRY SAMUEL LEE & TOLER MARTY THOMAS TOMEY LINDA UMANETZ STEPHEN VILLERS DONZELLA VILLERS DONZELLA WESTFALL JAMES WILLIAM &/OR WITESEL JONATHAN D &/OR WICKETT IRIS J &/OR WICKETT IRIS J &/OR WILKERSON CHARLES &/OR ROBERT WILLIAMS MARY L	. 72.75AC OG CROOKED FORK . LOT B CHEMICAL TOWN . CEDAR . PERKINS FORK OF CEDAR . 2.67 AC CEDAR CREEK . BIRCH . WTS LITTLE BIRCH RIVER . 1/2 OF 5.09AC CEDAR . 1/10 OF 5.4C COON CREEK . 2.61AC CEDAR CREEK . 2.61AC CEDAR CREEK . 0.659AC N S ELK . 1.94AC NEW SURVEY RUSH FORK . 5AC O'BRIEN FORK . 20AC OBRIEN FORK . 3.98AC POLEMIC RUN . OTTER	.84.75 .172.84 .780.66 .82.58 .1171.62 .144.39 .85.91 .354.96 .72.02 .334.62 .289.09 .382.61 .178.90 .122.27 .260.32 .227.81 .526.45
	TETER BRANDON LEE THOMPSON HARRY SAMUEL LEE THOMPSON HARRY SAMUEL LEE & TOLER MARTY THOMAS TOMEY LINDA TOMEY LINDA UMANETZ STEPHEN VILLERS DONZELLA. VILLERS DONZELLA. VILLERS DONZELLA. WESTFALL JAMES WILLIAM &/OR WHITESEL JONATHAN D &/OR WICKETT IRIS J &/OR. WICKETT IRIS J &/OR. WILKERSON CHARLES &/OR ROBERT WILKERSON CHARLES &/OR ROBERT WILLIAMS MARY L WILLIAMS TERRY &/OR JENNY YATES DANA M YOUNG BRADLEY G.	. 72.75AC OG CROOKED FORK . LOT B CHEMICAL TOWN . CEDAR . PERKINS FORK OF CEDAR . 2.67 AC CEDAR CREEK . BIRCH . WTS LITTLE BIRCH RIVER . 1/2 OF 5.09AC CEDAR . 1/10 OF .5AC COON CREEK . 2.61AC CEDAR CREEK . 2.61AC CEDAR CREEK . 2.61AC CEDAR CREEK . 0.659AC N S ELK . 1.94AC NEW SURVEY RUSH FORK . 5AC O'BRIEN FORK . 20AC OBRIEN FORK . 3.98AC POLEMIC RUN . 58AC S S ELK . 3.98AC POLEMIC RUN . OTTER . LOT 6 OR 38537 SQ FT ROAD RUN 	.84.75 .172.84 .780.66 .82.58 .1171.62 .144.39 .85.91 .354.96 .72.02 .334.62 .289.09 .382.61 .178.90 .122.27 .260.32 .227.81 .526.45 .248.92 CALT LICK
	TETER BRANDON LEE THOMPSON HARRY SAMUEL LEE THOMPSON HARRY SAMUEL LEE & TOLER MARTY THOMAS TOMEY LINDA TOMEY LINDA UMANETZ STEPHEN VILLERS DONZELLA. VILLERS DONZELLA. VILLERS DONZELLA. WESTFALL JAMES WILLIAM &/OR WHITESEL JONATHAN D &/OR WICKETT IRIS J &/OR. WICKETT IRIS J &/OR. WILKERSON CHARLES &/OR ROBERT WILKERSON CHARLES &/OR ROBERT WILLIAMS MARY L WILLIAMS TERRY &/OR JENNY YATES DANA M YOUNG BRADLEY G.	. 72.75AC OG CROOKED FORK LOT B CHEMICAL TOWN CEDAR	.84.75 .172.84 .780.66 .82.58 .1171.62 .144.39 .85.91 .354.96 .72.02 .72.02 .334.62 .289.09 .382.61 .178.90 .122.27 .260.32 .227.81 .526.45 .248.92 .248.92
	TETER BRANDON LEE THOMPSON HARRY SAMUEL LEE THOMPSON HARRY SAMUEL LEE & TOLER MARTY THOMAS TOMEY LINDA UMANETZ STEPHEN VILLERS DONZELLA VILLERS DONZELLA WESTFALL JAMES WILLIAM &/OR WHITESEL JONATHAN D &/OR WICKETT IRIS J &/OR WICKETT IRIS J &/OR WILKERSON CHARLES &/OR ROBERT WILKERSON CHARLES &/OR ROBERT WILLIAMS MARY L WILLIAMS TERRY &/OR JENNY YATES DANA M YOUNG BRADLEY G COUNTY-BRAXTON TAXPAYER NAME	. 72.75AC OG CROOKED FORK LOT B CHEMICAL TOWN	.84.75 .172.84 .780.66 .82.58 .1171.62 .144.39 .85.91 .354.96 .72.02 .334.62 .289.09 .382.61 .178.90 .382.61 .178.90 .122.27 .260.32 .227.81 .526.45 .248.92 ALT LICK OTAL DUE .72.02 .87.26
5	TETER BRANDON LEE THOMPSON HARRY SAMUEL LEE THOMPSON HARRY SAMUEL LEE & TOLER MARTY THOMAS TOMEY LINDA UMANETZ STEPHEN VILLERS DONZELLA VILLERS DONZELLA WESTFALL JAMES WILLIAM &/OR WHITESEL JONATHAN D &/OR WICKETT IRIS J &/OR WICKETT IRIS J &/OR WICKETT IRIS J &/OR WILKERSON CHARLES &/OR ROBERT WILKERSON CHARLES &/OR ROBERT WILLIAMS MARY L WILLIAMS TERRY &/OR JENNY YATES DANA M YOUNG BRADLEY G COUNTY-BRAXTON TAXPAYER NAME BAILEY LESTER PAUL & JOHN STAN BAKER JOHN C ESTATE	. 72.75AC OG CROOKED FORK LOT B CHEMICAL TOWN	.84.75 .172.84 .780.66 .82.58 .1171.62 .144.39 .85.91 .354.96 .72.02 .334.62 .289.09 .382.61 .178.90 .122.27 .260.32 .227.81 .526.45 .248.92 CALT LICK OTAL DUE .72.02 .87.26 .355.21 .592.65
5	TETER BRANDON LEE THOMPSON HARRY SAMUEL LEE THOMPSON HARRY SAMUEL LEE & TOLER MARTY THOMAS. TOMEY LINDA UMANETZ STEPHEN VILLERS DONZELLA. VILLERS DONZELLA. VILLERS DONZELLA. WESTFALL JAMES WILLIAM &/OR WHITESEL JONATHAN D &/OR WICKETT IRIS J &/OR WICKETT IRIS J &/OR WILKERSON CHARLES &/OR ROBERT WILKERSON CHARLES &/OR ROBERT WILKERSON CHARLES &/OR ROBERT WILLIAMS TERRY &/OR JENNY. YATES DANA M. YOUNG BRADLEY G. COUNTY-BRAXTON TAXPAYER NAME BAILEY LESTER PAUL & JOHN STAN BAKER JOHN C ESTATE BARRETT EMILIE. BAZZARRE SCOTT &/OR. BAZZARRE SCOTT &/OR.	. 72.75AC OG CROOKED FORK . LOT B CHEMICAL TOWN . CEDAR . PERKINS FORK OF CEDAR . PERKINS FORK OF CEDAR . PERKINS FORK OF CEDAR . PERKINS FORK OF CEDAR . 2.67 AC CEDAR CREEK . 3.1/2 OF 5.09AC CEDAR . 1/2 OF 5.09AC CEDAR . 1/10 OF 7.25AC OG COON CREEK . 2.61AC CEDAR CREEK . 3.94AC NEW SURVEY RUSH FORK . 20AC OBRIEN FORK . 20AC OBRIEN FORK . 20AC OBRIEN CREEK . 58AC S S ELK . 3.98AC POLEMIC RUN . OTTER . LOT 6 OR 38537 SQ FT ROAD RUN . TAX YEAR-2021 DISTRICT-07-S PROPERTY DESCRIPTION TO . 3/20 OF 80AC OG TOMS FORK . 86AC OG FALL RUN . 30.125 AC KEITHS RUN & FALL . 71.04AC NEAR BURNSVILLE . 4.41AC NEAR BURNSVILLE . 10AC NEAR BURNSVILLE	.84.75 .172.84 .780.66 .82.58 .1171.62 .144.39 .85.91 .354.96 .72.02 .334.62 .289.09 .382.61 .178.90 .122.27 .260.32 .227.81 .526.45 .248.92 FALT LICK OTAL DUE .72.02 .87.26 .355.21 .592.65 .118.20 .150.37
5	TETER BRANDON LEE THOMPSON HARRY SAMUEL LEE. THOMPSON HARRY SAMUEL LEE & TOLER MARTY THOMAS TOMEY LINDA UMANETZ STEPHEN VILLERS DONZELLA VILLERS DONZELLA WESTFALL JAMES WILLIAM &/OR WILLERS DONZELLA. WESTFALL JAMES WILLIAM &/OR WILLERS DONZELLA. WESTFALL JAMES WILLIAM &/OR WILKERSON CHARLES &/OR ROBERT WILKERSON CHARLES &/OR ROBERT WILLIAMS MARY L. WILLIAMS TERRY &/OR JENNY. YATES DANA M. YOUNG BRADLEY G. COUNTY-BRAXTON TAXPAYER NAME BAILEY LESTER PAUL & JOHN STAN BAKER JOHN C ESTATE BARRETT EMILIE. BAZZARRE SCOTT &/OR BAZZARRE SCOTT &/OR BAZZARE SCOTT &/OR BAZZARRE SCOTT &/OR BAZZARE SCOTT	. 72.75AC OG CROOKED FORK LOT B CHEMICAL TOWN	.84.75 .172.84 .780.66 .82.58 .1171.62 .144.39 .85.91 .354.96 .72.02 .72.02 .334.62 .289.09 .382.61 .178.90 .122.27 .260.32 .227.81 .526.45 .248.92 ALT LICK OTAL DUE .72.02 .87.26 .355.21 .592.65 .118.20 .150.37 .351.40 .72.86
5	TETER BRANDON LEE THOMPSON HARRY SAMUEL LEE THOMPSON HARRY SAMUEL LEE & TOLER MARTY THOMAS TOMEY LINDA UMANETZ STEPHEN VILLERS DONZELLA VILLERS DONZELLA WESTFALL JAMES WILLIAM &/OR WHITESEL JONATHAN D &/OR WICKETT IRIS J &/OR WICKETT IRIS J &/OR WILKERSON CHARLES &/OR ROBERT WILKERSON CHARLES &/OR ROBERT WILLIAMS MARY L WILLIAMS TERRY &/OR JENNY YATES DANA M YOUNG BRADLEY G COUNTY-BRAXTON TAXPAYER NAME BAILEY LESTER PAUL & JOHN STAN BAKER JOHN C ESTATE BARRETT EMILIE BAZZARRE SCOTT &/OR BAZZARRE SCOTT &/OR BARDEN H HRS BROWN DONNA J	. 72.75AC OG CROOKED FORK	.84.75 .172.84 .780.66 .82.58 .1171.62 .144.39 .85.91 .354.96 .72.02 .334.62 .289.09 .382.61 .178.90 .382.61 .178.90 .3227.81 .526.45 .248.92 CALT LICK CALT LI
5	TETER BRANDON LEE THOMPSON HARRY SAMUEL LEE THOMPSON HARRY SAMUEL LEE & TOLER MARTY THOMAS TOMEY LINDA UMANETZ STEPHEN VILLERS DONZELLA VILLERS DONZELLA VILLERS DONZELLA WESTFALL JAMES WILLIAM &/OR WHITESEL JONATHAN D &/OR WICKETT IRIS J &/OR WICKETT IRIS J &/OR WILKERSON CHARLES &/OR ROBERT WILKERSON CHARLES &/OR ROBERT WILLIAMS MARY L WILLIAMS TERRY &/OR JENNY YATES DANA M YOUNG BRADLEY G COUNTY-BRAXTON TAXPAYER NAME BAILEY LESTER PAUL & JOHN STAN BAKER JOHN C ESTATE BARRETT EMILIE BAZZARRE SCOTT &/OR BAZZARRE SCOTT &/OR BAZZARRE SCOTT &/OR BAZZARRE SCOTT &/OR BAZZARRE SCOTT &/OR BAZZARRE SCOTT &/OR BROWN DONNA J BROWN IRIS L BROWN IRIS L	. 72.75AC OG CROOKED FORK	.84.75 .172.84 .780.66 .82.58 .1171.62 .144.39 .85.91 .354.96 .72.02 .334.62 .289.09 .382.61 .178.90 .122.27 .260.32 .227.81 .526.45 .248.92 CALT LICK OTAL DUE .72.02 .87.26 .355.21 .592.65 .118.20 .150.37 .351.40 .75.03 .1070.14 .72.02 .72.02
5	TETER BRANDON LEE THOMPSON HARRY SAMUEL LEE THOMPSON HARRY SAMUEL LEE & TOLER MARTY THOMAS. TOMEY LINDA. UMANETZ STEPHEN. VILLERS DONZELLA. VILLERS DONZELLA. VILLERS DONZELLA. WESTFALL JAMES WILLIAM &/OR WHITESEL JONATHAN D &/OR. WICKETT IRIS J &/OR WICKETT IRIS J &/OR WILKERSON CHARLES &/OR ROBERT WILKERSON CHARLES &/OR ROBERT WILLIAMS MARY L WILLIAMS TERRY &/OR JENNY. YATES DANA M. YOUNG BRADLEY G. COUNTY-BRAXTON TAXPAYER NAME BAILEY LESTER PAUL & JOHN STAN. BAKER JOHN C ESTATE. BARRETT EMILIE. BAZZARRE SCOTT &/OR. BAZZARRE SCOTT &/OR. BAZXARE SCOTT &/OR. BAZXARE SCOTT &/OR. BAZXARE SCOTT &/OR. BAZYARE SCOTT &/OR. BAYYARE SCOTT &/OR. BAYYARE SCOTT &/OR. BAYYARE SCOTT &/OR. BAYYARE SCONT SC. BAYYARE SC. BAYYA	. 72.75AC OG CROOKED FORK LOT B CHEMICAL TOWN	.84.75 .172.84 .780.66 .82.58 .1171.62 .144.39 .85.91 .354.96 .72.02 .72.02 .334.62 .289.09 .382.61 .178.90 .122.27 .260.32 .227.81 .526.45 .248.92 CALT LICK OTAL DUE .72.02 .87.26 .355.21 .592.65 .118.20 .150.37 .351.40 .72.86 .75.03 .1070.14 .72.02 .72.86 .72.02
5	TETER BRANDON LEE THOMPSON HARRY SAMUEL LEE. THOMPSON HARRY SAMUEL LEE & TOLER MARTY THOMAS. TOMEY LINDA. UMANETZ STEPHEN. VILLERS DONZELLA. VILLERS DONZELLA. WESTFALL JAMES WILLIAM &/OR WHITESEL JONATHAN D &/OR. WICKETT IRIS J &/OR. WICKETT IRIS J &/OR. WILKERSON CHARLES &/OR ROBERT WILLIAMS MARY L. WILLIAMS MARY L. WILLIAMS TERRY &/OR JENNY. YATES DANA M. YOUNG BRADLEY G. COUNTY-BRAXTON TAXPAYER NAME BAILEY LESTER PAUL & JOHN STAN. BAKER JOHN C ESTATE BARRETT EMILIE. BAZZARRE SCOTT &/OR. BAZZARRE SCOTT &/OR. BAZZARE SCOTT &/OR. BAZZARE SCOTT &/OR. BAZZARE SCOTT &/OR. BAZZARE SCOTT &/OR. BARDEN HRS. BROWN IRIS L. BROWN IRIS L. BROW	. 72.75AC OG CROOKED FORK	.84.75 .172.84 .780.66 .82.58 .1171.62 .144.39 .85.91 .354.96 .72.02 .72.02 .334.62 .289.09 .382.61 .178.90 .382.61 .178.90 .3227.81 .526.45 .248.92 ALT LICK CTAL DUE .72.02 .87.26 .355.21 .592.65 .118.20 .150.37 .351.40 .72.86 .75.03 .1070.14 .72.02 .72.02 .72.02 .72.02 .72.02 .355.21 .592.65 .118.20 .150.37 .351.40 .72.86 .75.03 .1070.14 .72.02 .72.02 .438.41 .75.52
5	TETER BRANDON LEE THOMPSON HARRY SAMUEL LEE THOMPSON HARRY SAMUEL LEE & TOLER MARTY THOMAS. TOMEY LINDA. UMANETZ STEPHEN. VILLERS DONZELLA. VILLERS DONZELLA. WESTFALL JAMES WILLIAM &/OR WHITESEL JONATHAN D &/OR. WICKETT IRIS J &/OR. WICKETT IRIS J &/OR. WILKERSON CHARLES &/OR ROBERT WILLIAMS MARY L WILLIAMS TERRY &/OR JENNY YATES DANA M. YOUNG BRADLEY G. COUNTY-BRAXTON TAXPAYER NAME BAILEY LESTER PAUL & JOHN STAN. BAKER JOHN C ESTATE. BARRETT EMILIE. BAZZARRE SCOTT &/OR. BAZZARRE SCOTT &/OR. BAROWN IRIS L BROWN IRIS L	. 72.75AC OG CROOKED FORK	.84.75 .172.84 .780.66 .82.58 .1171.62 .144.39 .85.91 .354.96 .72.02 .334.62 .289.09 .382.61 .178.90 .122.27 .260.32 .227.81 .526.45 .248.92 CALT LICK OTAL DUE .72.02 .87.26 .355.21 .592.65 .118.20 .150.37 .355.21 .592.65 .118.20 .150.37 .351.40 .72.86 .72.02 .1070.14 .72.02 .72.86 .72.02 .438.41 .75.52 .72.02 .438.41 .75.02 .72.02 .1169.45
5	TETER BRANDON LEE THOMPSON HARRY SAMUEL LEE THOMPSON HARRY SAMUEL LEE & TOLER MARTY THOMAS. TOMEY LINDA. UMANETZ STEPHEN. VILLERS DONZELLA. VILLERS DONZELLA. WESTFALL JAMES WILLIAM &/OR. WHITESEL JONATHAN D &/OR. WICKETT IRIS J &/OR. WICKETT IRIS J &/OR. WILKERSON CHARLES &/OR ROBERT. WILKERSON CHARLES &/OR ROBERT. WILLIAMS MARY L WILLIAMS TERRY &/OR JENNY YATES DANA M. YOUNG BRADLEY G. COUNTY-BRAXTON TAXPAYER NAME BAILEY LESTER PAUL & JOHN STAN BAKER JOHN C ESTATE. BARRETT EMILIE. BAZZARRE SCOTT &/OR. BAZZARRE SCOTT &/OR. BAZXARE SCOTT &/OR. BAXEN SILLE SCONT &/OR. BAXEN SILLE S	. 72.75AC OG CROOKED FORK	.84.75 .172.84 .780.66 .82.58 .1171.62 .144.39 .85.91 .354.96 .72.02 .334.62 .289.09 .382.61 .178.90 .122.27 .260.32 .227.81 .526.45 .248.92 CALT LICK OTAL DUE .72.02 .87.26 .355.21 .592.65 .118.20 .150.37 .355.21 .592.65 .118.20 .150.37 .355.21 .592.65 .118.20 .150.37 .355.21 .592.65 .118.20 .72.02 .72.02 .72.86 .75.03 .1070.14 .72.02 .72.86 .75.03 .1070.14 .72.02 .72.86 .72.02 .1169.45 .72.02 .1169.45 .72.02 .77.39
5	TETER BRANDON LEE THOMPSON HARRY SAMUEL LEE. THOMPSON HARRY SAMUEL LEE & TOLER MARTY THOMAS. TOMEY LINDA. UMANETZ STEPHEN. VILLERS DONZELLA. WILLERS DONZELLA. WESTFALL JAMES WILLIAM &/OR WHITESEL JONATHAN D &/OR. WICKETT IRIS J &/OR. WICKETT IRIS J &/OR. WILKERSON CHARLES &/OR ROBERT WILLIAMS MARY L. WILLIAMS TERRY &/OR JENNY. YATES DANA M. YOUNG BRADLEY G. COUNTY-BRAXTON TAXPAYER NAME BAILEY LESTER PAUL & JOHN STAN. BAKER JOHN C ESTATE. BARRETT EMILIE BAZZARRE SCOTT &/OR. BAZZARRE SCOTT &/OR. BAZZARE SCOTT &/OR. BAXEN JANN J. BOWN IRIS L. BROWN I	. 72.75AC OG CROOKED FORK LOT B CHEMICAL TOWN	.84.75 .172.84 .780.66 .82.58 .1171.62 .144.39 .85.91 .354.96 .72.02 .72.02 .334.62 .289.09 .382.61 .178.90 .122.27 .260.32 .227.81 .526.45 .248.92 ALT LICK OTAL DUE .72.02 .87.26 .355.21 .592.65 .118.20 .150.37 .351.40 .72.86 .75.03 .1070.14 .72.02 .72.86 .75.03 .1070.14 .72.02 .72.86 .72.02 .438.41 .75.52 .72.02 .438.41 .75.52 .72.02 .438.41 .75.52 .72.02 .72.02 .77.39 .72.02 .77.39 .72.02 .72.02 .72.02 .72.02 .72.02 .72.02 .72.02 .72.02 .72.02 .72.02 .72.02 .72.02 .72.02
5	TETER BRANDON LEE THOMPSON HARRY SAMUEL LEE. THOMPSON HARRY SAMUEL LEE & TOLER MARTY THOMAS. TOMEY LINDA. UMANETZ STEPHEN. VILLERS DONZELLA. WILLERS DONZELLA. WESTFALL JAMES WILLIAM &/OR WITESEL JONATHAN D &/OR WICKETT IRIS J &/OR. WICKETT IRIS J &/OR. WILKERSON CHARLES &/OR ROBERT WILLIAMS MARY L WILLIAMS TERRY &/OR JENNY. YATES DANA M. YOUNG BRADLEY G. COUNTY-BRAXTON TAXPAYER NAME BAILEY LESTER PAUL & JOHN STAN. BAKER JOHN C ESTATE. BARRETT EMILIE. BAZZARRE SCOTT &/OR. BAZZARRE SCOTT &/OR. BAZZARE SCOTT &/OR. BARENT H HRS. BROWN IRIS L BROWN MAC TRAVIS & BURNSVILLE ENTERPRISES. CANT ANDREW T. CARROW GEORGE RAYMOND. CHANG CANDACE S. CLARK MORRISON L &/OR JEAN M. CLAWSEY MARY CRAWFORD. CLAWSEY MARY CRAWFORD. CL	. 72.75AC OG CROOKED FORK LOT B CHEMICAL TOWN	.84.75 .172.84 .780.66 .82.58 .1171.62 .144.39 .85.91 .354.96 .72.02 .72.02 .334.62 .289.09 .382.61 .178.90 .122.27 .260.32 .227.81 .526.45 .248.92 FALT LICK OTAL DUE .72.02 .87.26 .355.21 .592.65 .118.20 .150.37 .351.40 .72.02 .75.03 .1070.14 .72.02 .72.86 .72.02 .72.86 .72.02 .72.86 .72.02 .72.86 .72.02 .72.86 .72.02 .72.86 .72.02
5	TETER BRANDON LEE THOMPSON HARRY SAMUEL LEE. THOMPSON HARRY SAMUEL LEE & TOLER MARTY THOMAS. TOMEY LINDA. UMANETZ STEPHEN. VILLERS DONZELLA. WILLERS DONZELLA. WESTFALL JAMES WILLIAM &/OR WHITESEL JONATHAN D &/OR. WICKETT IRIS J &/OR. WICKETT IRIS J &/OR. WILKERSON CHARLES &/OR ROBERT WILLIAMS MARY L. WILLIAMS MARY L. WILLIAMS TERRY &/OR JENNY. YATES DANA M. YOUNG BRADLEY G. COUNTY-BRAXTON TAXPAYER NAME BAILEY LESTER PAUL & JOHN STAN. BAKER JOHN C ESTATE. BARRETT EMILIE. BAZZARRE SCOTT &/OR. BAZZARRE SCOTT &/OR. BAZZARE SCOTT &/OR. BAXEN SIN S S S S S S S S S S S S S S S S S	. 72.75AC OG CROOKED FORK LOT B CHEMICAL TOWN	.84.75 .172.84 .780.66 .82.58 .1171.62 .144.39 .85.91 .354.96 .72.02 .334.62 .289.09 .382.61 .178.90 .382.61 .178.90 .322.7.81 .526.45 .248.92 ALT LICK OTAL DUE .72.02 .87.26 .355.21 .592.65 .118.20 .150.37 .351.40 .72.86 .75.03 .1070.14 .72.02 .72.02 .72.02 .72.02 .72.02 .72.02 .72.02 .1169.45 .72.02
5	TETER BRANDON LEE THOMPSON HARRY SAMUEL LEE. THOMPSON HARRY SAMUEL LEE & TOLER MARTY THOMAS TOMEY LINDA UMANETZ STEPHEN VILLERS DONZELLA. WESTFALL JAMES WILLIAM &/OR WHITESEL JONATHAN D &/OR WICKETT IRIS J &/OR WILKERSON CHARLES &/OR ROBERT WILKERSON CHARLES &/OR ROBERT WILKERSON CHARLES &/OR ROBERT WILKERSON CHARLES &/OR ROBERT WILLIAMS MARY L WILLIAMS TERRY &/OR JENNY. YATES DANA M. YOUNG BRADLEY G COUNTY-BRAXTON TAXPAYER NAME BAILEY LESTER PAUL & JOHN STAN BAKER JOHN C ESTATE BARRETT EMILIE BAZZARRE SCOTT &/OR BAZZARRE SCOTT &/OR CLAWSEY MARY CRAWFORD CLAWSEY MARY CRA	. 72.75AC OG CROOKED FORK . LOT B CHEMICAL TOWN . CEDAR . PERKINS FORK OF CEDAR . 2.67 AC CEDAR CREEK . BIRCH . WTS LITTLE BIRCH RIVER . 1/2 OF 5.09AC CEDAR . 1/10 OF 7.25AC OG COON CREEK . 1/10 OF 7.25AC OG COON CREEK . 2.61AC CEDAR CREEK . 3.98AC POLEMIC RUN . 5AC O'BRIEN FORK . 20AC OBRIEN CREEK . 58AC S S ELK . 3.98AC POLEMIC RUN . OTTER . LOT 6 OR 38537 SQ FT ROAD RUN . TAX YEAR-2021 DISTRICT-07-S PROPERTY DESCRIPTION TO . 3/20 OF 80AC OG TOMS FORK . 86AC OG FALL RUN . 30.125 AC KEITHS RUN & FALL . 71.04AC NEAR BURNSVILLE . 4.41AC NEAR BURNSVILLE . 4.41AC NEAR BURNSVILLE . 10AC NEAR . 1/4 OF 1/3 OF 20.32AC OG KANAWHA . 1/4 OF 1/4 OF 1.58AC GAS . 1/4 OF 1/3 OF 10AC COG ENGLAND . 1/12 OF 1/3 OF 58AC COAL . 1/2 OF 1/3 OF 50AC COAL SALT . 1/2 OF 1/3 OF 50AC COAL SALT . 1/2 OF 1/3 OF 50AC COAL WTS . 1/2	.84.75 .172.84 .780.66 .82.58 .1171.62 .144.39 .85.91 .354.96 .72.02 .334.62 .289.09 .382.61 .178.90 .122.27 .260.32 .227.81 .526.45 .248.92 CALT LICK OTAL DUE .72.02 .87.26 .355.21 .592.65 .118.20 .150.37 .355.21 .592.65 .118.20 .72.02 .87.26 .355.21 .592.65 .118.20 .72.02
5	TETER BRANDON LEE THOMPSON HARRY SAMUEL LEE. THOMPSON HARRY SAMUEL LEE & TOLER MARTY THOMAS. TOMEY LINDA. UMANETZ STEPHEN. VILLERS DONZELLA. VILLERS DONZELLA. WESTFALL JAMES WILLIAM &/OR WHITESEL JONATHAN D &/OR. WICKETT IRIS J &/OR WICKETT IRIS J &/OR WILKERSON CHARLES &/OR ROBERT WILLIAMS MARY L WILLIAMS MARY L WILLIAMS TERRY &/OR JENNY. YATES DANA M. YOUNG BRADLEY G. COUNTY-BRAXTON TAXPAYER NAME BAILEY LESTER PAUL & JOHN STAN. BAKER JOHN C ESTATE. BARRETT EMILIE. BAZZARRE SCOTT &/OR. BAZZARRE SCOTT &/OR. BAZZARE SCOTT &	. 72.75AC OG CROOKED FORK LOT B CHEMICAL TOWN	84.75 172.84 780.66 82.58 1171.62 144.39 85.91 354.96 72.02 72.02 334.62 289.09 382.61 178.90 122.27 260.32 227.81 526.45 248.92 ALT LICK 07AL DUE 72.02 87.26 355.21 592.65 118.20 150.37 355.21 592.65 118.20 72.02 87.26 355.21 592.65 118.20 72.02 72.02 72.02 72.02 72.02 72.02 1169.45 72.02
5	TETER BRANDON LEE THOMPSON HARRY SAMUEL LEE. THOMPSON HARRY SAMUEL LEE & TOLER MARTY THOMAS TOMEY LINDA UMANETZ STEPHEN VILLERS DONZELLA WESTFALL JAMES WILLIAM &/OR WILLERS DONZELLA WESTFALL JAMES WILLIAM &/OR WILLERS DONZELLA WILLERS DONZELLA WESTFALL JAMES WILLIAM &/OR WILKERSON CHARLES &/OR ROBERT WILKERSON CHARLES &/OR ROBERT WILKERSON CHARLES &/OR ROBERT WILLIAMS MARY L WILLIAMS MARY L WILLIAMS TERRY &/OR JENNY YATES DANA M YOUNG BRADLEY G COUNTY-BRAXTON TAXPAYER NAME BAILEY LESTER PAUL & JOHN STAN BAKER JOHN C ESTATE BARRETT EMILIE BAZZARRE SCOTT &/OR BAZZARRE SCOTT &/OR BAZYARE SCOTT &/OR BAZYARE SCOTT &/OR BAZZARRE SCOTT &/OR BAZYARE SCOTT &/OR BAYYARE SCOTT &/OR CLAWSEY MARY CRAWFORD CLAWSEY MARY CRAWFORD CLAWSEY MARY CRAWFORD CLAWSEY MARY CRAWFORD	. 72.75AC OG CROOKED FORK LOT B CHEMICAL TOWN	.84.75 .172.84 .780.66 .82.58 .1171.62 .144.39 .85.91 .354.96 .72.02 .72.02 .334.62 .289.09 .382.61 .178.90 .122.27 .260.32 .227.81 .526.45 .248.92 .248.92 .227.81 .526.45 .248.92 .72.02 .355.21 .592.65 .118.20 .150.37 .351.40 .72.02
5	TETER BRANDON LEE THOMPSON HARRY SAMUEL LEE. THOMPSON HARRY SAMUEL LEE & TOLER MARTY THOMAS. TOMEY LINDA. UMANETZ STEPHEN VILLERS DONZELLA. VILLERS DONZELLA. VILLERS DONZELLA. WESTFALL JAMES WILLIAM &/OR WHITESEL JONATHAN D &/OR WICKETT IRIS J &/OR WICKETT IRIS J &/OR WILKERSON CHARLES &/OR ROBERT WILKERSON CHARLES &/OR ROBERT WILLIAMS MARY L WILLIAMS MARY L WILLIAMS TERRY &/OR JENNY. YATES DANA M. YOUNG BRADLEY G. COUNTY-BRAXTON TAXPAYER NAME BAILEY LESTER PAUL & JOHN STAN. BAKER JOHN C ESTATE. BARRETT EMILIE. BAZZARRE SCOTT &/OR. BAZZARRE SCOTT &/OR. BAZZARE SCOTT &/OR. CLAWSEY MARY CRAWFORD. CLAWSEY MARY CRAWFORD. CLAWSEY MARY CRAWFORD. CLAWSEY MARY CRAWFORD. CLAWSEY MARY CRAWFORD. CLA	. 72.75AC OG CROOKED FORK LOT B CHEMICAL TOWN	.84.75 .172.84 .780.66 .82.58 .1171.62 .144.39 .85.91 .354.96 .72.02 .334.62 .289.09 .382.61 .178.90 .122.27 .260.32 .227.81 .526.45 .248.92 ALT LICK OTAL DUE .72.02 .87.26 .355.21 .592.65 .118.20 .150.37 .351.40 .72.02 .87.26 .355.21 .592.65 .118.20 .150.37 .351.40 .72.02
5	TETER BRANDON LEE. THOMPSON HARRY SAMUEL LEE THOMPSON HARRY SAMUEL LEE & TOLER MARTY THOMAS. TOMEY LINDA. UMANETZ STEPHEN. VILLERS DONZELLA. WESTFALL JAMES WILLIAM &/OR. WILKERS DONZELLA. WESTFALL JAMES WILLIAM &/OR. WILKERSON CHARLES &/OR ROBERT. WILKERSON CHARLES &/OR ROBERT. WILKERSON CHARLES &/OR ROBERT. WILLIAMS MARY L. WILLIAMS TERRY &/OR JENNY. YATES DANA M. YOUNG BRADLEY G. COUNTY-BRAXTON TAXPAYER NAME BAILEY LESTER PAUL & JOHN STAN. BAKER JOHN C ESTATE. BARRETT EMILIE. BAZZARRE SCOTT &/OR. BAZZARRE SCOTT &/OR. BAZZARE SCOTT &/OR. BAXE SCON SCONT &/OR. CLAWSEY MARY CRAWFORD. CLAWSEY MARY CRAWFORD. CLAWSEY MARY CRAWFORD. CLAWSEY MARY CRAWF	. 72.75AC OG CROOKED FORK LOT B CHEMICAL TOWN	.84.75 .172.84 .780.66 .82.58 .1171.62 .144.39 .85.91 .354.96 .72.02 .334.62 .289.09 .382.61 .178.90 .122.27 .260.32 .227.81 .526.45 .248.92 CALT LICK OTAL DUE .72.02 .87.26 .355.21 .592.65 .118.20 .150.37 .355.21 .592.65 .118.20 .150.37 .355.21 .592.65 .118.20 .150.37 .355.21 .592.65 .118.20 .150.37 .355.21 .592.65 .118.20 .150.37 .355.21 .592.65 .118.20 .150.37 .355.21 .592.65 .118.20 .72.02
5	TETER BRANDON LEE. THOMPSON HARRY SAMUEL LEE THOMPSON HARRY SAMUEL LEE & TOLER MARTY THOMAS. TOMEY LINDA. UMANETZ STEPHEN. VILLERS DONZELLA. WILKERS DONZELLA. WESTFALL JAMES WILLIAM &/OR. WILKERS DONZELLA. WESTFALL JAMES WILLIAM &/OR. WILKERSON CHARLES &/OR ROBERT. WILKERSON CHARLES &/OR ROBERT. WILKERSON CHARLES &/OR ROBERT. WILKERSON CHARLES &/OR ROBERT. WILLIAMS TERRY &/OR JENNY. YATES DANA M. YOUNG BRADLEY G. COUNTY-BRAXTON TAXPAYER NAME BALEY LESTER PAUL & JOHN STAN. BAKER JOHN C ESTATE. BARRETT EMILIE. BAZZARRE SCOTT &/OR. BAZZARRE SCOTT &/OR. BAXEN NAC TRAVIS &. BOWN NONNA J. BROWN IRIS L. BROWN MAC TRAVIS &. BROWN MAC TRAVIS & A. BROWN MAC TRAVIS CRAWFORD. CLAWSEY MARY CRAWFORD. CLAWSEY MARY CRAWFORD. CLAWSEY MARY CRAWFORD. CLAWSEY MARY CRAWFORD. CLAWSEY MARY C	. 72.75AC OG CROOKED FORK LOT B CHEMICAL TOWN	84.75 172.84 780.66 82.58 1171.62 144.39 85.91 354.96 72.02 72.02 334.62 289.09 382.61 178.90 122.27 260.32 227.81 526.45 248.92 FALT LICK OTAL DUE 72.02 87.26 355.21 592.65 118.20 150.37 351.40 72.02 87.26 355.21 592.65 118.20 150.37 351.40 72.02 72.02 72.02 150.37 351.40 72.02 72.02 150.37 351.40 72.02 72.02 1169.45 72.02 1169.45 72.02 72.02 126.37 1070.14 72.02 72.02 1169.45 72.02 126.37 1070.14 72.02 72.02 1169.45 72.02 126.32 72.02 72.02 126.32 72.02 126.45 72.02 126.37 1070.14 72.02 72.02 126.45 72.02 126.37 1070.14 72.02 72.02 126.45 72.02 126.45 72.02 126.45 72.02 126.45 72.02 126.45 72.02 72.
5	TETER BRANDON LEE. THOMPSON HARRY SAMUEL LEE. THOMPSON HARRY SAMUEL LEE. THOMPSON HARRY SAMUEL LEE & TOLER MARTY THOMAS. TOMEY LINDA. UMANETZ STEPHEN. VILLERS DONZELLA. VILLERS DONZELLA. VILLERS DONZELLA. WESTFALL JAMES WILLIAM &/OR WHITESEL JONATHAN D &/OR. WICKETT IRIS J &/OR WILKERSON CHARLES &/OR ROBERT WILKERSON CHARLES &/OR ROBERT WILLIAMS MARY L. VILLIAMS TERRY &/OR JENNY YATES DANA M. YOUNG BRADLEY G. COUNTY-BRAXTON TAXPAYER NAME BAILEY LESTER PAUL & JOHN STAN. BAKER JOHN C ESTATE. BARRETT EMILIE. BAZZARRE SCOTT &/OR. BAZZARRE SCOTT &/OR. BAZYARE SCOTT &/OR. BAXEN JONNA J. BOWN IRIS L. BROWN	. 72.75AC OG CROOKED FORK LOT B CHEMICAL TOWN 	84.75 172.84 780.66 82.58 1171.62 144.39 85.91 354.96 72.02 334.62 289.09 382.61 178.90 3227.81 526.45 248.92 ALT LICK OTAL DUE 72.02 87.26 355.21 592.65 118.20 150.37 355.21 592.65 118.20 150.37 355.21 592.65 118.20 150.37 351.40 172.02 72.02 87.26 72.02 1070.14 72.02 72.02 1070.14 72.02 72.02 1169.45 72.02 1169.45 72.02 1169.45 72.02 1169.45 72.02 1169.45 72.02 1169.45 72.02 1169.45 72.02 1169.45 72.02 1169.45 72.02 1169.45 72.02 122.72 221.62 122.72 72.02
5	TETER BRANDON LEE. THOMPSON HARRY SAMUEL LEE THOMPSON HARRY SAMUEL LEE & TOLER MARTY THOMAS. TOMEY LINDA. UMANETZ STEPHEN. VILLERS DONZELLA. VILLERS DONZELLA. WESTFALL JAMES WILLIAM &/OR WHITESEL JONATHAN D &/OR. WICKETT IRIS J &/OR WILKERSON CHARLES &/OR ROBERT WILKERSON CHARLES &/OR ROBERT WILKERSON CHARLES &/OR ROBERT WILLIAMS TERRY &/OR JENNY. YATES DANA M. YOUNG BRADLEY G. COUNTY-BRAXTON TAXPAYER NAME BAILEY LESTER PAUL & JOHN STAN. BAKER JOHN C ESTATE. BARRETT EMILIE. BAZZARRE SCOTT &/OR. BAZZARRE SCOTT &/OR. BAZZARE SCOTT &/OR. BAZZARE SCOTT &/OR. BAZZARE SCOTT &/OR. BAZZARE SCOTT &/OR. BAXENTARY CRAWFORD. CLAWSEY MARY CRA	. 72.75AC OG CROOKED FORK LOT B CHEMICAL TOWN 	84.75 172.84 780.66 82.58 1171.62 144.39 85.91 354.96 72.02 72.02 334.62 289.09 382.61 178.90 122.27 260.32 227.81 526.45 248.92 FALT LICK OTAL DUE 72.02 87.26 355.21 592.65 118.20 150.37 351.40 72.02 87.26 355.21 592.65 118.20 150.37 351.40 72.02 72.02 72.02 150.37 351.40 72.02 72.02 150.37 351.40 72.02 72.02 150.37 351.40 72.02 72.02 150.37 351.40 72.02

	KENTON MEADOWS CO INC KENTON MEADOWS CO INC	. 10.32AC ALL MINS TIMBER RACCOO	72.86
7	KENTON MEADOWS CO INC KENTON MEADOWS CO INC	. 3.5AC ALL MINS TIMBER RACCOON	72.02
	KENTON MEADOWS CO INC KENTON MEADOWS COMPANY	. 400AC TIMBER	72.02
	KENTON MEADOWS INC KNIGHT KELLY LEON	. P/O TRACT #3 .633AC PERRY ADD	267.52
	LAFFERTY CHRISTOPHER P LEMON LUCINDA & JAMES A SMITH	. BUTCHERS RUN	. 450.68
9	MATTHEWS PHYLLIS & MEADOWS C K II	. 1/3 OF .33AC CHEMICAL TOWN	. 106.36
	MEADOWS C K II MEADOWS C K II	. 5.06AC S S ELK	2804.07
	MEADOWS C K II	. 3.42AC S S ELK RIVER	1048.03
	MEADOWS C K II MEADOWS CHARLES K II	. 3.15AC N S ELK	101.17
)	MEADOWS CHARLES K II MEADOWS CHARLES K II &/OR	. 2.46AC ELK	. 1956.65
	MEADOWS CHARLES KENTON II MEADOWS CHARLES KENTON II		
	MEADOWS CHARLES KENTON II MEADOWS CHARLES KENTON II	. 2.95AC N S ELK	99.15
	MEADOWS CHARLES KENTON II MEADOWS CHARLES KENTON II	2.24AC RACCOON	. 118.25
	MEADOWS CHARLES KENTON II MEADOWS CHARLES KENTON II MEADOWS CHARLES KENTON II	. 6.06AC BUFFALO	1295.31
	MEADOWS CHARLES KENTON II	. 3AC BUFFALO CREEK	91.12
	MEADOWS CHARLES KENTON II MEADOWS CHARLES KENTON II	LOT 19 FRAME LOTS 150X87.5	. 243.90
	MEADOWS CHARLES KENTON II MEADOWS CHARLES KENTON II		
	MEADOWS CHARLES KENTON II MEADOWS CHARLES KENTON II		
	MEADOWS CHARLES KENTON II MEADOWS CHARLES KENTON II	. P/O LOT 7 FRAME LOTS OR 1.73AC	. 224.80
	MEADOWS CHARLES KENTON II MEADOWS CHARLES KENTON II	. P/O LOT 7 FRAME LOTS 185.2X180	74.02
1	MEADOWS CHARLES KENTON II	LOT FRAME LOTS 20X230	80.07
9	MEADOWS CHARLES KENTON II MEADOWS CHARLES KENTON II	. 7AC N S ELK	. 295.17
	MEADOWS CHARLES KENTON II MEADOWS CHARLES KENTON II	. 2.12AC N S ELK	390.65
	MEADOWS CHARLES KENTON II MEADOWS CHARLES KENTON II	62AC N S ELK . 73AC COAL STEER CREEK MINED OU	163.48 81.40
	MEADOWS CHARLES KENTON II MEADOWS CHARLES KENTON II	. 3AC COAL STEER CREEK	72.02
	MEADOWS CHARLES KENTON II MEADOWS CHARLES KENTON II	. 10AC COAL STEER CREEK	72.02
	MEADOWS CHARLES KENTON II	. 4AC COAL STEER CREEK	72.02
	MEADOWS CHARLES KENTON II MEADOWS CHARLES KENTON II	. ET A 3.5AC RACCOON & BUFFALO	88.10
	MEADOWS CHARLES KENTON II MEADOWS CHARLES KENTON II	. ET A LOT 17 FRAME LOTS	. 594.70
4 5	MEADOWS FAMILY LLC MITCHELL STEVEN HUGH	58 AC N S OF ELK . 90AC O'BRIEN FORK	642.95 416.28
	MOLLOHAN JANE C HRS MOLLOHAN JANE C HRS	. 4/5 OF 1/2 33AC OG SYCAMORE	. 72.69
	MOORE DONNA	. 1/3 OF 2RDS 30 POLES 1/3 OF	73.70
C	MOORE DONNA MOORE DONNA MOORE DONNA	. 1/3 OF 66AC OG STEER CREEK	74.37
	MOYERS RICHARD D	. 1/4 OF 104AC COAL O'BRIEN	76.54
	OLDER PEGGY ET AL OLDER PEGGY S	. 1/7 OF 267.72AC OG WTS STEER C	77.72
	ORNDORFF HELEN PAINTIFF ELIZABETH G	. N S ELK	. 533.20
R	PETRO LINDO LLC PETTY BONNIE L & NORMAN R &	. 1/3 OF 76AC COAL SUGAR CREEK . 1/6 OF 75.5AC OG	72.51 72.51
Е	PETTY BONNIE L & NORMAN R & PETTY BONNIE L & NORMAN R &	. 1/6 OF 52.69AC OG	72.02
	PIERSON RICKIE LEE POSEY BETTY	125AC WTS BIRCH	. 106.82
	RADER JACK L	. 100AC PERKINS FORK	. 138.35
	RADER JACK LEE RADER WOODROW L	. 63.45AC PERKINS FORK	537.41
	RADER WOODROW L RADER WOODROW L	. LITTLE OTTER 15772 SQ FT (.36	487.66
	RADER WOODROW LANTA RADER WOODROW LANTA	. 2 LOTS L OTTER	. 149.42
	RATLIFF HERBERT LEE RATLIFF HERBERT LEE &/OR	. PEIFFERS FORK	. 2095.36
	REGAN FAYE P ET AL	1/5 OF 88 94AC ALL MINS EXCEPT	73.84
			Q1 00
	REID WANDA UTT REXROAD MARGARET ANN	. 56AC OG STEER CREEK	81.22 79.72
	REID WANDA UTT REXROAD MARGARET ANN RIFFLE CRAIG LEE RIFFLE CRAIG LEE	. 56AC OG STEER CREEK . 1/3 OF 112AC MINERALS PEIFFERS . 1/6 OF 102AC ALL MINS EXCEPT . 1/6 OF 139.1AC ALL MINS EXCEPT	81.22 79.72 73.35 74.86
	REID WANDA UTT REXROAD MARGARET ANN RIFFLE CRAIG LEE RIFFLE CRAIG LEE ROBBINS TIMOTHY A &/OR ROBINSON KEVIN	. 56AC OG STEER CREEK 1/3 OF 112AC MINERALS PEIFFERS 1/6 OF 102AC ALL MINS EXCEPT 1/6 OF 139.1AC ALL MINS EXCEPT LOT 24 OR .73AC FOREST .35AC OTTER	81.22 79.72 73.35 74.86 3329.19 232.34
	REID WANDA UTT REXROAD MARGARET ANN RIFFLE CRAIG LEE ROBBINS TIMOTHY A &/OR ROBINSON KEVIN. SCHNIDER STEVEN MICHAEL SCHNIEDER STEVEN MICHAEL	56AC OG STEER CREEK 1/3 OF 112AC MINERALS PEIFFERS 1/6 OF 102AC ALL MINS EXCEPT 1/6 OF 139.1AC ALL MINS EXCEPT LOT 24 OR .73AC FOREST .35AC OTTER 1/4 OF 4AC COG RACCOON 1/4 OF 15AC COG RACCOON	81.22 79.72 73.35 74.86 3329.19 232.34 72.02 72.02
	REID WANDA UTT REXROAD MARGARET ANN RIFFLE CRAIG LEE ROBBINS TIMOTHY A &/OR ROBINSON KEVIN. SCHNIDER STEVEN MICHAEL SCHNIEDER STEVEN MICHAEL SCHNIEDER STEVEN MICHAEL	56AC OG STEER CREEK 1/3 OF 112AC MINERALS PEIFFERS 1/6 OF 102AC ALL MINS EXCEPT 1/6 OF 139.1AC ALL MINS EXCEPT LOT 24 OR .73AC FOREST 35AC OTTER 1/4 OF 4AC COG RACCOON 1/4 OF 15AC COG RACCOON 1/4 OF 53.52AC OG CEDAR	81.22 79.72 73.35 74.86 3329.19 232.34 72.02 72.02 72.69
	REID WANDA UTT REXROAD MARGARET ANN RIFFLE CRAIG LEE. RIFFLE CRAIG LEE. ROBBINS TIMOTHY A &/OR ROBINSON KEVIN SCHNIEDER STEVEN MICHAEL SCHNIEDER STEVEN MICHAEL SCHNIEDER STEVEN MICHAEL SCHNIEDER STEVEN MICHAEL SCHNIEDER STEVEN MICHAEL SETTERS RICHARD CLAYTON	56AC OG STEER CREEK 1/3 OF 112AC MINERALS PEIFFERS 1/6 OF 102AC ALL MINS EXCEPT 1/6 OF 139.1AC ALL MINS EXCEPT 1/6 OF 139.1AC ALL MINS EXCEPT 35AC OTTER 1/4 OF 4AC COG RACCOON 1/4 OF 4AC COG RACCOON 1/4 OF 53.52AC OG CEDAR 1/4 OF 1/3 OF 60AC OG BIRCH 33AC EXCHANGE.	81.22 79.72 73.35 74.86 3329.19 232.34 72.02 72.02 72.69 72.02 72.02 188.62
	REID WANDA UTT REXROAD MARGARET ANN RIFFLE CRAIG LEE ROBBINS TIMOTHY A &/OR ROBINSON KEVIN SCHNIDER STEVEN MICHAEL SCHNIEDER STEVEN MICHAEL SCHNIEDER STEVEN MICHAEL SCHNIEDER STEVEN MICHAEL SCHNIEDER STEVEN MICHAEL SETTERS RICHARD CLAYTON SHACKLEFORD CIJA SHAFER BARBARA	56AC OG STEER CREEK 1/3 OF 112AC MINERALS PEIFFERS 1/6 OF 102AC ALL MINS EXCEPT 1/6 OF 139.1AC ALL MINS EXCEPT 1/4 OF 4AC COG RACCOON 1/4 OF 15AC COG RACCOON 1/4 OF 1/3 OF 60AC OG BIRCH 33AC EXCHANGE PLANTATION FORK 1.92AC POLEMIC.	81.22 79.72 73.35 74.86 3329.19 232.34 72.02 72.02 72.69 72.02 188.62 188.62 611.29 224.80
	REID WANDA UTT REXROAD MARGARET ANN RIFFLE CRAIG LEE ROBBINS TIMOTHY A &/OR ROBINSON KEVIN SCHNIDER STEVEN MICHAEL SCHNIEDER STEVEN MICHAEL	56AC OG STEER CREEK 1/3 OF 112AC MINERALS PEIFFERS 1/6 OF 102AC ALL MINS EXCEPT 1/6 OF 139.1AC ALL MINS EXCEPT LOT 24 OR .73AC FOREST 35AC OTTER 1/4 OF 4AC COG RACCOON 1/4 OF 15AC COG RACCOON 1/4 OF 15AC COG RACCOON 1/4 OF 53.52AC OG CEDAR 1/4 OF 1/3 OF 60AC OG BIRCH 33AC EXCHANGE. PLANTATION FORK 1.92AC POLEMIC. 66.124AC LITTLE BIRCH RIVER SUGAR CRK	81.22 79.72 73.35 74.86 3329.19 232.34 72.02 72.02 72.02 72.02 188.62 611.29 2589.63 589.63 544.4
	REID WANDA UTT REXROAD MARGARET ANN RIFFLE CRAIG LEE ROBBINS TIMOTHY A &/OR ROBINSON KEVIN. SCHNIDER STEVEN MICHAEL SCHNIEDER STEVE	56AC OG STEER CREEK 1/3 OF 112AC MINERALS PEIFFERS 1/6 OF 102AC ALL MINS EXCEPT 1/6 OF 139.1AC ALL MINS EXCEPT LOT 24 OR .73AC FOREST 35AC OTTER 1/4 OF 4AC COG RACCOON 1/4 OF 15AC COG RACCOON 1/4 OF 15AC COG RACCOON 1/4 OF 53.52AC OG CEDAR 1/4 OF 1/3 OF 60AC OG BIRCH 33AC EXCHANGE PLANTATION FORK 1.92AC POLEMIC 66.124AC LITTLE BIRCH RIVER SUGAR CRK 1AC LITTLE BIRCH 1/5 OF 19.52AC OG CEDAR	81.22 79.72 73.35 74.86 3329.19 232.34 72.02 72.02 72.02 72.02 188.62 611.29 224.80 589.63 445.44 284.10 72.02
	REID WANDA UTT REXROAD MARGARET ANN RIFFLE CRAIG LEE. RIFFLE CRAIG LEE. ROBBINS TIMOTHY A &/OR ROBINSON KEVIN. SCHNIDER STEVEN MICHAEL SCHNIEDER STEVEN MICHAEL SCHN	56AC OG STEER CREEK 1/3 OF 112AC MINERALS PEIFFERS 1/6 OF 102AC ALL MINS EXCEPT 1/6 OF 139.1AC ALL MINS EXCEPT 1/6 OF 139.1AC ALL MINS EXCEPT 1/0 OF 139.1AC ALL MINS EXCEPT 35AC OTTER 1/4 OF 4AC COG RACCOON 1/4 OF 4AC COG RACCOON 1/4 OF 15AC COG RACCOON 1/4 OF 53.52AC OG CEDAR 1/4 OF 1/3 OF 60AC OG BIRCH 33AC EXCHANGE PLANTATION FORK 1.92AC POLEMIC 66.124AC LITTLE BIRCH RIVER SUGAR CRK 1AC LITTLE BIRCH 1/5 OF 19.52AC OG CEDAR 1/5 OF 75AC OG CEDAR 1/5 OF 75AC OG CEDAR	81.22 79.72 73.35 74.86 3329.19 232.34 72.02 72.02 72.69 72.02 72.69 72.02 188.62 611.29 224.80 589.63 445.44 284.10 72.02 73.70 73.03
2	REID WANDA UTT REXROAD MARGARET ANN RIFFLE CRAIG LEE. RIFFLE CRAIG LEE. ROBBINS TIMOTHY A &/OR ROBINSON KEVIN SCHNIEDER STEVEN MICHAEL SCHNIEDER STEVEN MICHAEL	 56AC OG STEER CREEK	81.22 79.72 73.35 74.86 3329.19 2329.19 232.34 72.02 72.02 72.69 72.02 188.62 611.29 224.80 589.63 445.44 284.10 72.02 73.70 73.03 72.69 72.19
2	REID WANDA UTT REXROAD MARGARET ANN RIFFLE CRAIG LEE ROBBINS TIMOTHY A &/OR ROBINSON KEVIN SCHNIDER STEVEN MICHAEL SCHNIEDER STEVEN MICHAEL SHITH BETTY S SMITH BETTY S	56AC OG STEER CREEK 1/3 OF 112AC MINERALS PEIFFERS 1/6 OF 102AC ALL MINS EXCEPT 1/6 OF 139.1AC ALL MINS EXCEPT LOT 24 OR .73AC FOREST 35AC OTTER 1/4 OF 4AC COG RACCOON 1/4 OF 15AC COG RACCOON 1/4 OF 53.52AC OG CEDAR 1/4 OF 1/3 OF 60AC OG BIRCH 33AC EXCHANGE PLANTATION FORK 1.92AC POLEMIC 66.124AC LITTLE BIRCH RIVER SUGAR CRK 1AC LITTLE BIRCH 1/5 OF 19.52AC OG CEDAR 1/5 OF 75AC OG CEDAR 1/3 OF 38.5AC OG CEDAR 1/3 OF 3.62AC OG CEDAR 1/3 OF 5AC	81.22 79.72 73.35 74.86 3329.19 232.34 72.02 72.02 72.02 72.02 188.62 611.29 224.80 589.63 445.44 284.10 72.02 73.70 73.70 72.69 72.19 72.02 72.02 72.02
	REID WANDA UTT REXROAD MARGARET ANN RIFFLE CRAIG LEE ROBBINS TIMOTHY A &/OR ROBINS TIMOTHY A &/OR ROBINSON KEVIN. SCHNIEDER STEVEN MICHAEL SCHNIEDER ST	 56AC OG STEER CREEK	81.22 79.72 73.35 74.86 3329.19 232.34 72.02 72.02 72.02 72.02 72.02 188.62 611.29 224.80 589.63 445.44 284.10 72.02 73.70 73.03 72.69 72.02 72.02 72.02 72.02 72.02 72.02 72.02 72.69 72.02 72.69 72.69 72.69 72.69 72.69 72.69 72.69 72.69 72.69 72.69 72.69 72.69
	REID WANDA UTT REXROAD MARGARET ANN RIFFLE CRAIG LEE. ROBBINS TIMOTHY A &/OR ROBINSON KEVIN. SCHNIDER STEVEN MICHAEL SCHNIEDER STEVEN MICHAEL STALNAKER CLARA M ET AL TETER BRANDON LEE	56AC OG STEER CREEK 1/3 OF 112AC MINERALS PEIFFERS 1/6 OF 102AC ALL MINS EXCEPT 1/6 OF 139.1AC ALL MINS EXCEPT 1/6 OF 139.1AC ALL MINS EXCEPT 1/0 OF 139.1AC ALL MINS EXCEPT 35AC OTTER 1/4 OF 4AC COG RACCOON 1/4 OF 4AC COG RACCOON 1/4 OF 53.52AC OG CEDAR 1/4 OF 1/3 OF 60AC OG BIRCH 33AC EXCHANGE PLANTATION FORK. 1.92AC POLEMIC 66.124AC LITTLE BIRCH RIVER SUGAR CRK 1AC LITTLE BIRCH 1/5 OF 19.52AC OG CEDAR 1/5 OF 90AC OG CEDAR 1/5 OF 75AC OG CEDAR 1/3 OF 38.5AC OG CEDAR 1/3 OF 32AC OG CEDAR 1/3 OF 32AC OG CEDAR 1/3 OF 3.62AC OG CEDAR 1/3 OF 5AC OG CEDAR 1/3 OF 5AC OG CEDAR 1/3 OF 5AC COG SEER CREEK 72.75AC OG CROOKED FORK LOT B CHEMICAL TOWN.	81.22 79.72 73.35 74.86 3329.19 232.34 72.02 72.02 72.69 72.02 72.69 72.02 188.62 611.29 224.80 589.63 445.44 284.10 72.02 73.03 72.69 72.02 72.9 72.9 72.02 72.02 72.69 83.42 84.75 84.75 172.84
	REID WANDA UTT REXROAD MARGARET ANN RIFFLE CRAIG LEE ROBBINS TIMOTHY A &/OR ROBINSON KEVIN SCHNIDER STEVEN MICHAEL SCHNIEDER STEVEN MICHAEL STAFER BARBARA. SILITCH PETER SINGLETON WILLIAM CHASE SMITH BETTY S SMITH BETTY S STALNAKER CLARA M ET AL TETER BRANDON LEE THOMPSON HARRY SAMUEL LEE	56AC OG STEER CREEK 1/3 OF 112AC MINERALS PEIFFERS 1/6 OF 102AC ALL MINS EXCEPT 1/6 OF 139.1AC ALL MINS EXCEPT LOT 24 OR .73AC FOREST 35AC OTTER 1/4 OF 4AC COG RACCOON 1/4 OF 15AC COG RACCOON 1/4 OF 15AC COG RACCOON 1/4 OF 53.52AC OG CEDAR 1/4 OF 1/3 OF 60AC OG BIRCH 33AC EXCHANGE PLANTATION FORK 1.92AC POLEMIC 66.124AC LITTLE BIRCH RIVER SUGAR CRK 1AC LITTLE BIRCH 1/5 OF 19.52AC OG CEDAR 1/5 OF 90AC OG CEDAR 1/3 OF 38.5AC OG CEDAR 1/3 OF 38.5AC OG CEDAR 1/3 OF 362AC OG CEDAR 1/3 OF 362AC OG CEDAR 1/3 OF 362AC OG CEDAR 1/3 OF 5AC OG CEDAR 1/4 OF 5AC OG CEDAR 1/5 OF 90AC COAL CEDAR 1/	81.22 79.72 73.35 74.86 3329.19 232.34 72.02 72.02 72.02 72.02 72.02 188.62 611.29 224.80 589.63 445.44 284.10 72.02 73.03 72.09 72.09 72.09 72.09 72.09 72.69 72.69 83.42 84.75 172.84 780.66
	REID WANDA UTT REXROAD MARGARET ANN RIFFLE CRAIG LEE ROBBINS TIMOTHY A &/OR ROBINSON KEVIN SCHNIDER STEVEN MICHAEL SCHNIEDER STEVEN MICHAEL STALNAKER CLARA ET AL STALNAKER CLARA MET AL TETER BRANDON LEE THOMPSON HARRY SAMUEL LEE THOMPSON HARRY SAMUEL LEE & TOLER MARTY THOMAS	56AC OG STEER CREEK 1/3 OF 112AC MINERALS PEIFFERS 1/6 OF 102AC ALL MINS EXCEPT LOT 24 OR .73AC FOREST 35AC OTTER 1/4 OF 4AC COG RACCOON 1/4 OF 15AC COG RACCOON 1/4 OF 15AC COG RACCOON 1/4 OF 53.52AC OG CEDAR 1/4 OF 1/3 OF 60AC OG BIRCH 33AC EXCHANGE PLANTATION FORK 1.92AC POLEMIC 66.124AC LITTLE BIRCH RIVER SUGAR CRK 1AC LITTLE BIRCH 1/5 OF 19.52AC OG CEDAR 1/5 OF 75AC OG CEDAR 1/3 OF 38.5AC OG CEDAR 1/3 OF 362AC OG CEDAR 1/3 OF 32AC OG CEDAR 1/3 OF 3.62AC OG CEDAR 2.67 AC CEDAR CREEK	81.22 79.72 73.35 74.86 3329.19 232.34 72.02 72.02 72.02 72.02 72.02 188.62 611.29 224.80 589.63 445.44 284.10 72.02 73.70 72.02 72.03 72.69 72.02 72.02 72.02 72.02 72.02 72.02 72.02 72.02 72.02 72.02 72.02 72.69 83.42 84.75 172.84 780.66 82.58 1171.62
	REID WANDA UTT REXROAD MARGARET ANN RIFFLE CRAIG LEE ROBBINS TIMOTHY A &/OR ROBINS TIMOTHY A &/OR ROBINSON KEVIN. SCHNIDER STEVEN MICHAEL SCHNIEDER STEVEN MICHAEL STALNAKER CLARA CHAEN SAUTH BETTY S STALNAKER CLARA MET AL TETER BRANDON LEE THOMPSON HARRY SAMUEL LEE & TOMPSON HARRY SAMUEL LEE & TOMPSON HARRY SAMUEL LEE & TOMEY LINDA	56AC OG STEER CREEK 1/3 OF 112AC MINERALS PEIFFERS 1/6 OF 102AC ALL MINS EXCEPT 1/6 OF 139.1AC ALL MINS EXCEPT LOT 24 OR .73AC FOREST 35AC OTTER 1/4 OF 4AC COG RACCOON 1/4 OF 15AC COG RACCOON 1/4 OF 15AC COG RACCOON 1/4 OF 53.52AC OG CEDAR 1/4 OF 1/3 OF 60AC OG BIRCH 33AC EXCHANGE. PLANTATION FORK 1.92AC POLEMIC 66.124AC LITTLE BIRCH RIVER SUGAR CRK 1AC LITTLE BIRCH 1/5 OF 19.52AC OG CEDAR 1/5 OF 90AC OG CEDAR 1/5 OF 75AC OG CEDAR 1/3 OF 38.5AC OG CEDAR 1/3 OF 38.5AC OG CEDAR 1/3 OF 38.5AC OG CEDAR 1/3 OF 38.5AC OG CEDAR 1/3 OF 3ACOG CEDAR 1/3 OF 3ACOG CEDAR 1/3 OF 3ACOG CEDAR 1/3 OF 3ACOG CEDAR 1/3 OF 90AC COAL CEDAR 1/3 OF 90AC COAL CEDAR 1/5 OF 90AC CEDAR	81.22 79.72 73.35 74.86 3329.19 232.34 72.02 72.02 72.02 72.02 72.02 611.29 224.80 589.63 445.44 284.10 72.02 73.70 73.03 72.69 72.19 72.02 72.69 72.02 72.69 72.02 72.69 72.02 72.69 72.02 72.69 83.42 83.42 84.75 172.84 82.58 1171.62 144.39 85.91
	REID WANDA UTT REXROAD MARGARET ANN RIFFLE CRAIG LEE ROBBINS TIMOTHY A &/OR ROBINS TIMOTHY A &/OR ROBINSON KEVIN SCHNIDER STEVEN MICHAEL SCHNIEDER STEVEN MICHAEL STALVACHTY S SMITH BETTY S STALNAKER CLARA ET AL STALNAKER CLARA MET AL TETER BRANDON LEE THOMPSON HARRY SAMUEL LEE THOMPSON HARRY SAMUEL LEE THOMPSON HARRY SAMUEL LEE & TOLER MARTY THOMAS TOMEY LINDA UMANETZ STEPHEN. VILLERS DONZELLA	56AC OG STEER CREEK 1/3 OF 112AC MINERALS PEIFFERS 1/6 OF 102AC ALL MINS EXCEPT 1/6 OF 139.1AC ALL MINS EXCEPT LOT 24 OR .73AC FOREST 35AC OTTER 1/4 OF 4AC COG RACCOON 1/4 OF 15AC COG RACCOON 1/4 OF 53.52AC OG CEDAR 1/4 OF 1/3 OF 60AC OG BIRCH 33AC EXCHANGE PLANTATION FORK 1.92AC POLEMIC 66.124AC LITTLE BIRCH RIVER SUGAR CRK 1AC LITTLE BIRCH 1/5 OF 19.52AC OG CEDAR 1/5 OF 90AC OG CEDAR 1/5 OF 75AC OG CEDAR 1/3 OF 38.5AC OG CEDAR 1/3 OF 38.5AC OG CEDAR 1/3 OF 362AC OG CEDAR 1/3 OF 5AC OG CEDAR 1/3 OF 5AC OG CEDAR 1/3 OF 90AC COAL CEDAR 1/3 OF 50AC COAL CEDAR 1/5 OF 90AC CEDAR CREEK 1/5 OF 90AC CEDAR CREEK 1/5 OF 90AC CEDAR CREEK 1/2 OF 5.09AC CEDAR CREEK 1/2 OF 5.09AC CEDAR CREEK 1/10 OF .5AC COON CREEK 1/10 OF .5AC COON CREEK	81.22 79.72 73.35 74.86 3329.19 232.34 72.02 72.02 72.02 72.02 188.62 611.29 224.80 589.63 445.44 284.10 72.02 73.70 73.03 72.69 72.19 72.02 72.69 72.19 72.02 72.02 72.02 72.02 72.02 72.02 72.02 72.02 72.02 72.02 72.02 72.02 72.02 72.02 72.02 72.02 72.03 72.69 83.42 84.75 172.84 780.66 82.58 1171.62 144.39 85.91 354.96 72.02
	REID WANDA UTT REXROAD MARGARET ANN RIFFLE CRAIG LEE ROBBINS TIMOTHY A &/OR ROBINS TIMOTHY A &/OR ROBINSON KEVIN SCHNIDER STEVEN MICHAEL SCHNIEDER STEVEN MICHAEL STALWACHTY S SMITH BETTY S	56AC OG STEER CREEK	81.22 79.72 73.35 74.86 3329.19 232.34 72.02 72.02 72.02 72.02 188.62 611.29 224.80 224.80 284.10 72.02 73.70 73.03 72.69 72.02 72.19 72.02 72.02 72.69 72.02 72.69 83.42 84.75 172.84 780.66 82.58 1171.62 72.02 780.66 82.58 1171.62 72.02 72.02 78.91 354.96 72.02 72.02 72.02 72.02 78.66 82.58 1171.62 144.39 85.91 354.96
	REID WANDA UTT REXROAD MARGARET ANN RIFFLE CRAIG LEE ROBBINS TIMOTHY A &/OR ROBINSON KEVIN SCHNIDER STEVEN MICHAEL SCHNIEDER STEVEN MICHAEL STALWOOD JAMES W SMITH BETTY S SMITH BETTY S STALNAKER CLARA ET AL STALNAKER CLARA M ET AL TETER BRANDON LEE THOMPSON HARRY SAMUEL LEE THOMPSON HARRY SAMUEL LEE & TOLER MARTY THOMAS TOMEY LINDA UMANETZ STEPHEN VILLERS DONZELLA WESTFALL JAMES WILLIAM &/OR WHITESEL JONATHAN D &/OR	56AC OG STEER CREEK 1/3 OF 112AC MINERALS PEIFFERS 1/6 OF 102AC ALL MINS EXCEPT LOT 24 OR .73AC FOREST 35AC OTTER 1/4 OF 4AC COG RACCOON 1/4 OF 15AC COG RACCOON 1/4 OF 15AC COG RACCOON 1/4 OF 53.52AC OG CEDAR 1/4 OF 1/3 OF 60AC OG BIRCH 33AC EXCHANGE. PLANTATION FORK 1.92AC POLEMIC. 66.124AC LITTLE BIRCH RIVER SUGAR CRK 1AC LITTLE BIRCH 1/5 OF 19.52AC OG CEDAR 1/5 OF 75AC OG CEDAR 1/3 OF 38.5AC OG CEDAR 1/3 OF 362AC OG CEDAR 1/4 OF 7.25AC OG CON CREEK 2.61AC CEDAR CREEK 0.659AC N S ELK	81.22 79.72 73.35 74.86 3329.19 232.34 72.02 72.02 72.02 72.02 72.02 188.62 611.29 224.80 589.63 445.44 284.10 72.02 73.70 73.70 73.03 72.69 72.19 72.02 72.02 72.02 72.02 72.02 72.69 83.42 84.75 172.84 780.66 82.58 1171.62 144.39 85.91 354.96 72.02 334.62 334.62 289.09
	REID WANDA UTT REXROAD MARGARET ANN RIFFLE CRAIG LEE ROBBINS TIMOTHY A &/OR ROBINS TIMOTHY A &/OR ROBINSON KEVIN SCHNIDER STEVEN MICHAEL SCHNIEDER STEVEN MICHAEL STALKER OLARA METAL TETER BRANDON LEE THOMPSON HARRY SAMUEL LEE & TOLER MARTY THOMAS TOMEY LINDA UMANETZ STEPHEN VILLERS DONZELLA WESTFALL JAMES WILLIAM &/OR WHITESEL JONATHAN D &/OR WICKETT IRIS J &/OR	56AC OG STEER CREEK 1/3 OF 112AC MINERALS PEIFFERS 1/6 OF 102AC ALL MINS EXCEPT LOT 24 OR .73AC FOREST 35AC OTTER 1/4 OF 4AC COG RACCOON 1/4 OF 15AC COG RACCOON 1/4 OF 15AC COG RACCOON 1/4 OF 53.52AC OG CEDAR 1/4 OF 1/3 OF 60AC OG BIRCH 33AC EXCHANGE. PLANTATION FORK 1.92AC POLEMIC 66.124AC LITTLE BIRCH RIVER SUGAR CRK 1AC LITTLE BIRCH 1/5 OF 19.52AC OG CEDAR 1/5 OF 90AC OG CEDAR 1/3 OF 38.5AC OG CEDAR 1/3 OF 38.5AC OG CEDAR 1/3 OF 38.5AC OG CEDAR 1/3 OF 3.62AC COG CEDAR 1/3 OF 5AC OG CEDAR 1/3 OF 5AC COG CEDAR 1/10 OF 5AC COON CREEK 1/10 OF 7.25AC OG COON CREEK 2.61AC CEDAR CREEK 1.94AC NEW SURVEY RUSH FORK 5AC O'BRIEN FORK	81.22 79.72 73.35 74.86 3329.19 232.34 72.02 72.02 72.02 72.02 72.02 72.02 611.29 224.80 589.63 445.44 284.10 72.02 73.70 73.03 72.69 72.19 72.02 72.02 72.02 72.02 72.02 72.02 72.69 83.42 83.42 84.75 1171.62 1171.62 114.39 85.91 354.96 354.96 72.02 334.62 382.61 382.61 178.90
	REID WANDA UTT REXROAD MARGARET ANN RIFFLE CRAIG LEE ROBBINS TIMOTHY A &/OR ROBINS TIMOTHY A &/OR ROBINSON KEVIN. SCHNIDER STEVEN MICHAEL SCHNIEDER STEVEN MICHAEL STALVACHTY S SMITH BETTY S SMITH BETTY S SMITH BETTY S SMITH BETTY S STALNAKER CLARA ET AL STALNAKER CLARA MET AL TETER BRANDON LEE THOMPSON HARRY SAMUEL LEE THOMPSON HARRY SAMUEL LEE & TOLER MARTY THOMAS TOMEY LINDA UMANETZ STEPHEN VILLERS DONZELLA. WESTFALL JAMES WILLIAM &/OR WHITESEL JONATHAN D &/OR WICKETT IRIS J &/OR. WILKERSON CHARLES &/OR ROBERT WILLIAMS MARY L	56AC OG STEER CREEK. 1/3 OF 112AC MINERALS PEIFFERS. 1/6 OF 102AC ALL MINS EXCEPT. 1/6 OF 139.1AC ALL MINS EXCEPT. LOT 24 OR .73AC FOREST. 35AC OTTER. 1/4 OF 4AC COG RACCOON. 1/4 OF 15AC COG RACCOON. 1/4 OF 15AC COG RACCOON. 1/4 OF 53.52AC OG CEDAR. 1/4 OF 1/3 OF 60AC OG BIRCH. 33AC EXCHANGE. PLANTATION FORK. 1.92AC POLEMIC. 66.124AC LITTLE BIRCH RIVER. SUGAR CRK. 1/5 OF 19.52AC OG CEDAR. 1/5 OF 90AC OG CEDAR. 1/5 OF 90AC OG CEDAR. 1/5 OF 75AC OG CEDAR. 1/3 OF 38.5AC OG CEDAR. 1/3 OF 38.5AC OG CEDAR. 1/3 OF 32AC OG CEDAR. 1/3 OF 32AC OG CEDAR. 1/3 OF 32AC OG CEDAR. 1/3 OF 362AC OG CEDAR. 1/3 OF 362AC OG CEDAR. 1/3 OF 5AC COG CEDAR. 1/4 OF 7.25AC OG CEDAR. 1/10 OF 7.25AC OG COON CREEK. 2.61AC CEDAR CREEK. 3.62AC OBRIEN CREEK. 3.62AC OBRIEN CREEK. 3.64AC OBRIEN CREEK. 3.65AC S ELK.	81.22 79.72 73.35 74.86 3329.19 232.34 72.02 72.02 72.02 72.02 72.02 188.62 611.29 224.80 589.63 445.44 284.10 72.02 73.70 73.03 72.69 72.19 72.02 72.69 72.02 72.69 72.02 72.02 72.02 72.02 72.03 72.69 83.42 83.42 84.75 172.84 82.58 1171.62 144.39 85.91 354.96 72.02 334.62 289.09 334.62 289.09 332.61 178.90 322.61 178.90 322.71
	REID WANDA UTT REXROAD MARGARET ANN RIFFLE CRAIG LEE RIFFLE CRAIG LEE ROBBINS TIMOTHY A &/OR ROBINSON KEVIN SCHNIDER STEVEN MICHAEL SCHNIEDER STEVEN MICHAEL STACKLEFORD CIJA. SMITH BETTY S SMITH BETTY S S	56AC OG STEER CREEK. 1/3 OF 112AC MINERALS PEIFFERS. 1/6 OF 102AC ALL MINS EXCEPT. 1/6 OF 139.1AC ALL MINS EXCEPT. LOT 24 OR .73AC FOREST. 35AC OTTER. 1/4 OF 4AC COG RACCOON 1/4 OF 15AC COG RACCOON 1/4 OF 15AC COG RACCOON 1/4 OF 53.52AC OG CEDAR. 1/4 OF 1/3 OF 60AC OG BIRCH. 33AC EXCHANGE. PLANTATION FORK. 1.92AC POLEMIC. 66.124AC LITTLE BIRCH RIVER. SUGAR CRK. 1AC LITTLE BIRCH. 1/5 OF 19.52AC OG CEDAR. 1/5 OF 90AC OG CEDAR. 1/3 OF 38.5AC OG CEDAR. 1/3 OF 38.5AC OG CEDAR. 1/3 OF 38.5AC OG CEDAR. 1/3 OF 38.5AC OG CEDAR. 1/3 OF 362AC OG CEDAR. 1/3 OF 362AC OG CEDAR. 1/3 OF 362AC OG CEDAR. 1/3 OF 5AC OG CEDAR. 1/2 OF 509AC COAL CEDAR. 2.57AC COG STEER CREEK. 72.75AC OG CROOKED FORK. LOT B CHEMICAL TOWN. CEDAR. PERKINS FORK OF CEDAR. 1/10 OF 7.25AC OG COON CREEK. 1/10 OF 7.25AC OG COON CREEK. 3.98AC POLEMIC RUN. OTTER.	81.22 79.72 73.35 74.86 3329.19 232.34 72.02 72.02 72.02 72.02 72.02 188.62 611.29 224.80 224.80 284.10 72.02 73.70 73.03 72.69 72.02 72.02 72.02 72.02 72.02 72.02 72.02 72.02 72.02 72.02 72.69 83.42 84.75 172.84 780.66 82.58 1171.62 72.02 72.02 780.66 82.58 1171.62 72.02 72.02 72.02 73.46 85.91 354.96 72.02 72.02 73.46 72.02 72.02 73.46 85.91 354.96 72.02 72.02 334.62 72.02 334.62 72.02 334.62 72.02
	REID WANDA UTT REXROAD MARGARET ANN RIFFLE CRAIG LEE ROBBINS TIMOTHY A &/OR ROBINSON KEVIN SCHNIDER STEVEN MICHAEL SCHNIEDER STEVEN MICHAEL STACKLEFORD CIJA. SMITH BETTY S SMITH BETTY S STALNAKER CLARA ET AL STALNAKER CLARA MET AL TETER BRANDON LEE THOMPSON HARRY SAMUEL LEE THOMPSON HARRY SAMUEL LEE & TOLER MARTY THOMAS TOMEY LINDA UMANETZ STEPHEN VILLERS DONZELLA. WESTFALL JAMES WILLIAM &/OR WICKETT IRIS J &/OR WICKETT IRIS J &/OR WICKETT IRIS J &/OR WILKERSON CHARLES &/OR ROBERT WILLIAMS MARY L WILLIAMS MARY L WILLIAMS TERRY &/OR JENNY YATES DANA M YOUNG BRADLEY G	56AC OG STEER CREEK. 1/3 OF 112AC MINERALS PEIFFERS. 1/6 OF 102AC ALL MINS EXCEPT. LOT 24 OR .73AC FOREST. 35AC OTTER. 1/4 OF 4AC COG RACCOON 1/4 OF 15AC COG RACCOON 1/4 OF 15AC COG RACCOON 1/4 OF 53.52AC OG CEDAR. 1/4 OF 1/3 OF 60AC OG BIRCH. 33AC EXCHANGE. PLANTATION FORK. 1.92AC POLEMIC. 66.124AC LITTLE BIRCH RIVER. SUGAR CRK. 1AC LITTLE BIRCH. 1/5 OF 19.52AC OG CEDAR. 1/5 OF 90AC OG CEDAR. 1/3 OF 38.5AC OG CEDAR. 1/3 OF 38.5AC OG CEDAR. 1/3 OF 362AC OG CEDAR. 1/4 OF 7.25AC OG CEDAR. 2.67 AC CEDAR CREEK. 0.659AC N S ELK. 1.94AC NEW SURVEY RUSH FORK. 2.61AC CEDAR CREEK. 3.98AC POLEMIC RUN. 0TTER. LOT 6 OR 38537 SQ FT ROAD RUN.	81.22 79.72 73.35 74.86 3329.19 232.34 72.02 72.02 72.02 72.02 72.02 188.62 611.29 224.80 589.63 445.44 284.10 72.02 73.70 73.03 72.69 72.19 72.02 72.02 72.02 72.02 72.69 83.42 83.42 84.75 172.84 780.66 82.58 1171.62 354.96 72.02 334.62 334.62 334.62 332.61 72.84 334.62 334.62 332.61 72.02 334.62 332.61 72.02 332.61 72.02 332.61 72.02 332.61 72.02 332.61 72.02 332.61 72.02 332.61 72.02 332.61 72.02 332.61 72.02 332.61 72.02 332.61 72.02 332.61 72.02 332.61 72.02 332.61 72.02 332.61 72.02 334.62 227.81 526.45 248.92
	REID WANDA UTT REXROAD MARGARET ANN RIFFLE CRAIG LEE ROBBINS TIMOTHY A &/OR ROBINSON KEVIN SCHNIEDER STEVEN MICHAEL SCHNIEDER STEVEN MICHAEL SCHNIEDER STEVEN MICHAEL SCHNIEDER STEVEN MICHAEL SCHNIEDER STEVEN MICHAEL SETTERS RICHARD CLAYTON SHACKLEFORD CIJA SHACKLEFORD CIJA SHACKLEFORD OJA SHAFER BARBARA SILITCH PETER SINGLETON WILLIAM CHASE SMALLWOOD JAMES W SMITH BETTY S SMITH BETTY S.	56AC OG STEER CREEK. 1/3 OF 112AC MINERALS PEIFFERS. 1/6 OF 102AC ALL MINS EXCEPT LOT 24 OR .73AC FOREST 35AC OTTER. 1/4 OF 4AC COG RACCOON 1/4 OF 15AC COG RACCOON 1/4 OF 15AC COG RACCOON 1/4 OF 53.52AC OG CEDAR 1/4 OF 1/3 OF 60AC OG BIRCH. 33AC EXCHANGE. PLANTATION FORK. 1.92AC POLEMIC. 66.124AC LITTLE BIRCH RIVER. SUGAR CRK. 1AC LITTLE BIRCH. 1/5 OF 19.52AC OG CEDAR. 1/5 OF 90AC OG CEDAR. 1/5 OF 75AC OG CEDAR. 1/3 OF 38.5AC OG CEDAR. 1/3 OF 3AC COG CEDAR. 1/3 OF 5AC OG CEDAR. 1/3 OF 5AC OG CEDAR. 1/3 OF 5AC COG CEDAR. 1/3 OF 3AC COG CEDAR. 1/3 OF 5AC COG CEDAR. 1/3 OF 3AC COG CEDAR. 2.67 AC CEDAR CREEK. 1/10 OF .5AC COON CREEK. 1/10 OF .5AC COON CREEK. 1/10 OF .5AC COON CREEK. 1/10 OF .5AC COON CREEK. 2.61AC CEDAR CREEK. 0.659AC N S ELK. 1.94AC NEW SURVEY RUSH FORK. 20AC OBRIEN CREEK. .58AC S S ELK. 3.98AC POLEMIC RUN. OTTER. LOT 6 OR 38537 SQ FT ROAD RUN. TAX YEAR-2021 DISTRICT-07-S PROPERTY DESCRIPTION T	81.22 79.72 73.35 74.86 3329.19 232.34 72.02 72.02 72.02 72.02 72.02 72.02 188.62 611.29 224.80 589.63 445.44 284.10 72.02 73.70 73.03 72.69 72.19 72.02 72.02 72.69 72.02 72.69 83.42 84.75 172.84 72.02 72.69 83.42 84.75 172.84 85.91 354.96 72.02 334.62 178.90 382.61 385.91 384.92 384.62 289.09 384.62 289.09 384.62 289.09 384.62 289.09 384.62 289.09 382.61 178.90 122.27 260.32 227.81 526.45 248.92 SALT LICK
	REID WANDA UTT REXROAD MARGARET ANN RIFFLE CRAIG LEE ROBBINS TIMOTHY A &/OR. ROBINSON KEVIN SCHNIDER STEVEN MICHAEL SCHNIEDER STEVEN MICHAEL. SCHNIEDER STEVEN MICHAEL. STALVAKLEFORD CIJA. SMITH BETTY S SMITH BETTY S STALNAKER CLARA ET AL. STALNAKER CLARA ET AL. STALNAKER CLARA M ET AL. TETER BRANDON LEE. THOMPSON HARRY SAMUEL LEE. THOMPSON HARRY SAMUEL LEE &. TOLER MARTY THOMAS. TOMEY LINDA TOMEY LINDA TOMEY LINDA TOMEY LINDA. UMANETZ STEPHEN. VILLERS DONZELLA. WILLERS DONZELLA. WILLERS DONZELLA. WILKERSON CHARLES &/OR ROBERT. WILKERSON CHARLES &/OR ROBERT. WILKERSON CHARLES &/OR ROBERT. WILKERSON CHARLES &/OR ROBERT. WILKERSON CHARLES &/OR ROBERT. WILLIAMS TERRY &/OR JENNY. YATES DANA M YOUNG BRADLEY G.	56AC OG STEER CREEK. 1/3 OF 112AC MINERALS PEIFFERS. 1/6 OF 102AC ALL MINS EXCEPT. LOT 24 OR .73AC FOREST. 35AC OTTER. 1/4 OF 4AC COG RACCOON. 1/4 OF 15AC COG RACCOON. 1/4 OF 15AC COG RACCOON. 1/4 OF 15AC COG RACCOON. 1/4 OF 1/3 OF 60AC OG BIRCH. 33AC EXCHANGE. PLANTATION FORK. 1.92AC POLEMIC. 66.124AC LITTLE BIRCH RIVER. SUGAR CRK. 1AC LITTLE BIRCH. 1/5 OF 19.52AC OG CEDAR. 1/5 OF 90AC OG CEDAR. 1/5 OF 75AC OG CEDAR. 1/5 OF 75AC OG CEDAR. 1/3 OF 38.5AC OG CEDAR. 1/3 OF 3ACOG CEDAR. 1/3 OF 3ACOG CEDAR. 1/3 OF 90AC COAL CEDAR. 1/2 OF 90AC COAL CEDAR. 1/3 OF 3ACOG COON CREEK. 2.67 AC CEDAR CREEK. 1/10 OF .25AC OG COON CREEK. 1/10 OF .25AC OG COON CREEK. 1/10 OF .25AC OG COON CREEK. 1/10 OF .5AC COON CREEK. 2.61AC CEDAR CREEK. 0.659AC N S ELK. 1.94AC NEW SURVEY RUSH FORK. 20AC O'BRIEN FORK. 20AC O'BRIEN CREEK. 58AC S S ELK. 3.98AC POLEMIC RUN. OTTER. LOT 6 OR 38537 SQ FT ROAD RUN. TAX YEAR-2021 DISTRICT-07-S PROPERTY DESCRIPTION T 3/20 OF 80AC OG TOMS FORK.	81.22 79.72 73.35 74.86 3329.19 232.34 72.02 72.02 72.02 72.02 72.02 72.02 188.62 611.29 224.80 589.63 445.44 284.10 72.02 73.70 73.70 73.03 72.69 72.02 72.02 72.69 83.42 72.02 72.69 83.42 84.75 172.84 72.02 72.69 83.42 84.75 172.84 85.91 354.96 72.02 334.62 289.09 382.61 178.90 382.61 392.61 392.61 392.61 392.61 392.61 392.61 392.61 392.61 392.61 392.61 392.61 392.61 3
	REID WANDA UTT REXROAD MARGARET ANN RIFFLE CRAIG LEE RIFFLE CRAIG LEE ROBBINS TIMOTHY A &/OR. ROBINSON KEVIN SCHNIEDER STEVEN MICHAEL. SCHNIEDER STEVEN MICHAEL. STALVAKLEFORD CIJA. SMITH BETTY S SMITH BETTY S STALNAKER CLARA ET AL. STALNAKER CLARA MET AL. TETER BRANDON LEE. THOMPSON HARRY SAMUEL LEE. THOMPSON HARRY SAMUEL LEE &. TOLER MARTY THOMAS. TOMEY LINDA. UMANETZ STEPHEN. VILLERS DONZELLA. WILLERS DONZELLA. WILLERS DONZELLA. WILLERS DONZELLA. WILLERS DONZELLA. WILLERS DONZELLA. WILLERS ON CHARLES &/OR ROBERT. WILLIAMS MARY L WILLIAMS MARY L WILLIAMS MARY L WILLIAMS MARY L WILLIAMS MARY L WILLIAMS TERRY &/OR JENNY. YATES DANA M. YOUNG BRADLEY G. COUNTY-BRAXTON TAXPAYER NAME BAILEY LESTER PAUL & JOHN STAN BAKER JOHN C ESTATE. BARRETT EMILIE.	56AC OG STEER CREEK. 1/3 OF 112AC MINERALS PEIFFERS. 1/6 OF 102AC ALL MINS EXCEPT. LOT 24 OR .73AC FOREST. 35AC OTTER. 1/4 OF 4AC COG RACCOON 1/4 OF 15AC COG RACCOON 1/4 OF 15AC COG RACCOON 1/4 OF 1/3 OF 60AC OG BIRCH. 33AC EXCHANGE. PLANTATION FORK. 1.92AC POLEMIC. 66.124AC LITTLE BIRCH RIVER. SUGAR CRK. 1AC LITTLE BIRCH. 1/5 OF 19.52AC OG CEDAR. 1/5 OF 90AC OG CEDAR. 1/5 OF 90AC OG CEDAR. 1/3 OF 38.5AC OG CEDAR. 1/3 OF 38.5AC OG CEDAR. 1/3 OF 38.5AC OG CEDAR. 1/3 OF 38.5AC OG CEDAR. 1/3 OF 362AC OG CEDAR. 1/3 OF 362AC OG CEDAR. 1/3 OF 362AC OG CEDAR. 1/3 OF 3.62AC OG CEDAR. 1/3 OF 3.62AC OG CEDAR. 1/3 OF 5AC OG CEDAR. 1/3 OF 3.62AC OG CEDAR. 1/3 OF 5AC OG CEDAR. 1/3 OF 5AC OG CEDAR. 1/4 OF 90AC COAL CEDAR. 2.57AC COG STEER CREEK. 2.57AC COG CROOKED FORK. LOT B CHEMICAL TOWN. CEDAR. PERKINS FORK OF CEDAR. 2.67 AC CEDAR CREEK. BIRCH. WTS LITTLE BIRCH RIVER. 1/10 OF .7.25AC OG COON CREEK. 2.61AC CEDAR CREEK. 1.94AC NEW SURVEY RUSH FORK. 2.64AC CEDAR CREEK. 3.98AC POLEMIC RUN. OTTER. LOT 6 OR 38537 SQ FT ROAD RUN. TAX YEAR-2021 DISTRICT-07-S PROPERTY DESCRIPTION T 3/20 OF 80AC OG TOMS FORK. 86AC OG FALL RUN. 30.125 AC KEITHS RUN & FALL.	81.22 79.72 73.35 74.86 3329.19 232.34 72.02 72.02 72.02 72.02 72.02 188.62 611.29 224.80 224.80 224.80 224.80 72.02 73.03 72.02 73.03 72.02 73.03 72.09 72.02 72.02 72.02 72.02 72.03 72.69 83.42 84.75 172.84 772.02 780.66 82.58 1171.62 444.39 85.91 354.96 72.02 72.02 73.04 72.02 73.03 72.02 73.03 72.02 73.03 72.69 83.42 84.75 172.84 72.02 334.62 72.02 334.62 72.02 334.62 227.81 227.81 227.81 226.32 248.92 SALT LICK OTAL DUE 72.02 355.21
	REID WANDA UTT REXROAD MARGARET ANN RIFFLE CRAIG LEE	56AC OG STEER CREEK. 1/3 OF 112AC MINERALS PEIFFERS. 1/6 OF 102AC ALL MINS EXCEPT. LOT 24 OR .73AC FOREST. 35AC OTTER. 1/4 OF 4AC COG RACCOON 1/4 OF 15AC COG RACCOON 1/4 OF 15AC COG RACCOON 1/4 OF 53.52AC OG CEDAR 1/4 OF 1/3 OF 60AC OG BIRCH. 33AC EXCHANGE. PLANTATION FORK. 1.92AC POLEMIC. 66.124AC LITTLE BIRCH RIVER. SUGAR CRK. 1AC LITTLE BIRCH. 1/5 OF 19.52AC OG CEDAR 1/5 OF 90AC OG CEDAR. 1/5 OF 75AC OG CEDAR. 1/3 OF 38.5AC OG CEDAR. 1/3 OF 38.5AC OG CEDAR. 1/3 OF 362AC OG CEDAR. 1/3 OF 5AC OG COON CREEK. 2.67 AC CEDAR CREEK. BIRCH. WTS LITTLE BIRCH RIVER. 1/10 OF 7.25AC OG COON CREEK. 2.61AC CEDAR CREEK. 1/10 OF 7.25AC OG COON CREEK. 2.61AC CEDAR CREEK. 1.94AC NEW SURVEY RUSH FORK. 2.64 OC BRIEN FORK. 2.64 OC BRIEN FORK. 2.64 OBRIEN FORK. 2.64 OBRIEN FORK. 2.64 OBRIEN FORK. 3.98AC POLEMIC RUN. 0TTER. LOT 6 OR 38537 SQ FT ROAD RUN. TAX YEAR-2021 DISTRICT-07-S PROPERTY DESCRIPTION T 3./20 OF 80AC OG TOMS FORK. 86AC OG FALL RUN. 30.125 AC KEITHS RUN & FALL. 71.04AC NEAR BURNSVILLE. 4.41AC NEAR BURNSVILLE. 4.41AC NEAR BURNSVILLE. 3.41AC NEAR BURNSVIL	81.22 79.72 73.35 74.86 3329.19 232.34 72.02 72.02 72.02 72.02 72.02 72.02 188.62 611.29 224.80 589.63 445.44 284.10 72.02 73.70 73.03 72.69 72.19 72.02 72.02 72.02 72.02 72.02 72.02 72.02 72.02 72.02 72.02 72.02 72.02 72.02 72.02 334.62 354.96 72.02 334.62 3354.96 72.02 334.62 3354.96 72.02 334.62 3354.96 72.02 334.62 227.81 526.45 248.92 SALT LICK OTAL DUE 75.26 355.21 592.65 118.20
	REID WANDA UTT. REXROAD MARGARET ANN. RIFFLE CRAIG LEE. ROBBINS TIMOTHY A &/OR ROBINSON KEVIN. SCHNIEDER STEVEN MICHAEL SCHNIEDER STEVEN MICHAEL STALVAKER CLARD CLAYTON SMITH BETTY S SMITH BETY S SMITH BETY S SMITH BETY S SMITH BETY S SMITH BETY	56AC OG STEER CREEK. 1/3 OF 112AC MINERALS PEIFFERS. 1/6 OF 102AC ALL MINS EXCEPT. LOT 24 OR .73AC FOREST. 35AC OTTER. 1/4 OF 4AC COG RACCOON 1/4 OF 15AC COG RACCOON 1/4 OF 53.52AC OG CEDAR. 1/4 OF 1/3 OF 60AC OG BIRCH. 33AC EXCHANGE. PLANTATION FORK. 1.92AC POLEMIC. 66.124AC LITTLE BIRCH RIVER. SUGAR CRK. 1AC LITTLE BIRCH. 1/5 OF 19.52AC OG CEDAR. 1/5 OF 90AC OG CEDAR. 1/5 OF 90AC OG CEDAR. 1/3 OF 38.5AC OG CEDAR. 1/3 OF 38.5AC OG CEDAR. 1/3 OF 36.2AC OG CEDAR. 1/3 OF 3.62AC OG CEDAR. 1/3 OF 3.62AC OG CEDAR. 1/3 OF 3.62AC OG CEDAR. 1/3 OF 3.62AC OG CEDAR. 1/3 OF 5AC OG CEDAR. 1/3 OF 3.62AC OG CEDAR. 1/4 OF 7.25AC OG COON CREEK. 1/10 OF 7.25AC OG COON CREEK. 1/10 OF 7.25AC OG COON CREEK. 1.94AC NEW SURVEY RUSH FORK. 2.61AC CEDAR CREEK. 3.98AC POLEMIC RUN. OTTER. LOT 6 OR 38537 SQ FT ROAD RUN. TAX YEAR-2021 DISTRICT-07-S PROPERTY DESCRIPTION T 3/20 OF 80AC OG TOMS FORK. 86AC OG FALL RUN. 30.125 AC KEITHS RUN & FALL. 71.04AC NEAR BURNSVILLE. 30.43AC NE	81.22 79.72 73.35 74.86 3329.19 232.34 72.02 72.02 72.02 72.02 72.02 72.02 188.62 611.29 224.80 589.63 445.44 284.10 72.02 73.70 73.03 72.69 72.19 72.02 72.02 72.02 72.02 72.02 72.02 72.02 83.42 84.75 1171.62 144.39 82.58 1171.62 354.96 354.96 354.96 382.61 178.90 382.61 178.90 382.61 178.90 382.61 178.90 382.61 178.90 382.61 178.90 382.61 178.90 382.61 178.90 227.81 526.45 248.92 SALT LICK OTAL DUE 72.02 351.20
	REID WANDA UTT. REXROAD MARGARET ANN. RIFFLE CRAIG LEE. ROBBINS TIMOTHY A &/OR ROBINSON KEVIN. SCHNIEDER STEVEN MICHAEL SCHNIEDER STEVEN MICHAEL STHALWOOD JAMES W SMITH BETTY S SMITH BETY	56AC OG STEER CREEK. 1/3 OF 112AC MINERALS PEIFFERS. 1/6 OF 102AC ALL MINS EXCEPT. LOT 24 OR .73AC FOREST. 35AC OTTER. 1/4 OF 4AC COG RACCOON. 1/4 OF 4AC COG RACCOON. 1/4 OF 15AC COG RACCOON. 1/4 OF 53.52AC OG CEDAR. 1/4 OF 1/3 OF 60AC OG BIRCH. 33AC EXCHANGE. PLANTATION FORK. 1.92AC POLEMIC. 66.124AC LITTLE BIRCH RIVER. SUGAR CRK. 1AC LITTLE BIRCH. 1/5 OF 19.52AC OG CEDAR. 1/5 OF 75AC OG CEDAR. 1/5 OF 75AC OG CEDAR. 1/3 OF 38.5AC OG CEDAR. 1/3 OF 38.5AC OG CEDAR. 1/3 OF 38.5AC OG CEDAR. 1/3 OF 362AC OG CEDAR. 1/3 OF 5AC OG CEDAR. 1/3 OF 3.62AC OG CEDAR. 1/3 OF 3.62AC OG CEDAR. 1/3 OF 3.62AC OG CEDAR. 1/3 OF 3.62AC OG CEDAR. 1/3 OF 5AC OG CONKED FORK. LOT B CHEMICAL TOWN. CEDAR. PERKINS FORK OF CEDAR. 2.67 AC CEDAR CREEK. 1/10 OF 7.25AC OG COON CREEK. 2.61AC CEDAR CREEK. 3.98AC POLEMIC RUN. OTTER. LOT 6 OR 38537 SQ FT ROAD RUN. TAX YEAR-2021 DISTRICT-07-S PROPERTY DESCRIPTION T 3/20 OF 80AC OG TOMS FORK. 86AC OG FALL RUN. 30.125 AC KEITHS RUN & FALL. 71.04AC NEAR BURNSVILLE. 30.43AC BURNSVILLE. 30.43AC NEAR BURNSVILLE. 30.43AC NEAR BURNSVILLE. 30.43AC BURNSVILLE. 30.43AC BURNSVILLE. 30.43AC BURNSVILLE. 30.43AC BURNSVILLE. 30.4	81.22 79.72 73.35 74.86 3329.19 232.34 72.02 72.02 72.02 72.02 72.02 72.02 611.29 224.80 589.63 445.44 284.10 72.02 73.70 73.03 72.69 72.19 72.02 72.02 72.02 72.02 72.69 83.42 84.75 177.84 72.02 72.02 72.02 72.02 354.96 354.96 354.96 354.96 354.96 354.96 322.61 3354.62 289.09 3354.62 289.09 3354.62 3354.62 289.09 3354.62 289.09 322.781 352.645 227.81 526.45 248.92 227.81 526.45 248.92 355.21 592.65 118.20 351.40 351.40 72.03
	REID WANDA UTT. REXROAD MARGARET ANN. RIFFLE CRAIG LEE. ROBBINS TIMOTHY A &/OR. ROBINSON KEVIN. SCHNIEDER STEVEN MICHAEL. SCHNIEDER STEVEN MICHAEL. STHOPS RICHARD CLAYTON. SHACKLEFORD CIJA. SHALTON WILLIAM CHASE. SMITH BETTY S SMITH BETTY S. SMITH BETY S. SMITH BETTY S. SMITH BETY S.	56AC OG STEER CREEK. 1/3 OF 112AC MINERALS PEIFFERS. 1/6 OF 102AC ALL MINS EXCEPT. LOT 24 OR .73AC FOREST. 35AC OTTER. 1/4 OF 4AC COG RACCOON. 1/4 OF 4AC COG RACCOON. 1/4 OF 15AC COG RACCOON. 1/4 OF 15AC COG RACCOON. 1/4 OF 15AC COG RACCOON. 1/4 OF 15AC COG RACCOON. 1/4 OF 13 OF 60AC OG BIRCH. 33AC EXCHANGE. PLANTATION FORK. 1.92AC POLEMIC. 66.124AC LITTLE BIRCH RIVER. SUGAR CRK. 1AC LITTLE BIRCH. 1/5 OF 19.52AC OG CEDAR. 1/5 OF 75AC OG CEDAR. 1/5 OF 75AC OG CEDAR. 1/3 OF 38.5AC OG CEDAR. 1/3 OF 32AC OG CEDAR. 1/3 OF 32AC OG CEDAR. 1/3 OF 32AC OG CEDAR. 1/3 OF 32AC OG CEDAR. 1/3 OF 36.2 OG CEDAR. 1/3 OF 32AC OG CEDAR. 1/3 OF 36.2 OG CEDAR. 1/3 OF 36.2 OG CEDAR. 1/3 OF 5AC OG CEDAR. 1/4 OF 5.09AC COAL CEDAR. 2.67 AC CEDAR CREEK. BIRCH. WTS LITTLE BIRCH RIVER. 1/10 OF .5AC COON CREEK. 2.61 AC CEDAR CREEK. 0.659AC N S ELK. 1.94AC NEW SURVEY RUSH FORK. 5AC O'BRIEN FORK. 20AC OBRIEN CREEK. 3.98AC POLEMIC RUN. 0TTER. LOT 6 OR 38537 SQ FT ROAD RUN. TAX YEAR-2021 DISTRICT-07-S PROPERTY DESCRIPTION T 3/20 OF 80AC OG TOMS FORK. 86AC OG FALL RUN. 30.125 AC KEITHS RUN & FALL. 71.04AC NEAR BURNSVILLE. 4.41AC NEAR BURNSVILLE. 4.41AC NEAR BURNSVILLE. 4.41AC NEAR BURNSVILLE. 10AC NEAR BURNSVILLE. 4.41AC NEAR BURNSVILLE. 4.41AC NEAR BURNSVILLE. 4.41AC NEAR BURNSVILLE. 4.41AC NEAR BURNSVILLE. 4.41AC NEAR BURNSVILLE. 10AC NEAR BURNSVILLE. 4.41AC NEAR BURNSVILLE. 4.41AC NEAR BURNSVILLE. 10AC NEAR BURNSVILLE. 10A	81.22 79.72 73.35 74.86 3329.19 232.34 72.02 72.02 72.02 72.02 72.02 188.62 611.29 224.80 224.80 224.80 224.80 224.80 72.02 73.03 72.02 73.03 72.09 73.03 72.09 72.02 72.09 72.02 72.09 83.42 84.75 172.84 772.02 72.09 83.42 84.75 172.84 772.02 72.02 73.03 72.09 83.42 84.75 172.84 772.02 334.62 72.02 334.62 72.02 334.62 72.02 334.62 72.02 334.62 72.02 334.62 72.02 334.62 227.81 526.45 227.81 526.45 227.81 592.65 118.20 355.21 592.65 118.20 355.21 592.65 118.20 75.03 351.40 72.02
	REID WANDA UTT. REXROAD MARGARET ANN. RIFFLE CRAIG LEE. ROBBINS TIMOTHY A &/OR ROBINSON KEVIN. SCHNIEDER STEVEN MICHAEL SCHNIEDER STEVEN MICHAEL STALS SMITH BETTY S SMITH BETTY S SMITH BETTY S SMITH BETTY S SMITH BETTY S SMITH BETTY S STALNAKER CLARA ET AL STALNAKER CLARA M ET AL TETER BRANDON LEE THOMPSON HARRY SAMUEL LEE THOMPSON HARRY SAMUEL LEE TOMPSON HARRY SAMUEL LEE TOMPSON HARRY SAMUEL LEE TOMPSON HARRY SAMUEL LEE TOMPSON HARRY SAMUEL LEE TOMEY LINDA UMANETZ STEPHEN VILLERS DONZELLA. WESTFALL JAMES WILLIAM &/OR WICKETT IRIS J &/OR WILKERSON CHARLES &/OR ROBERT WILLIAMS TERRY &/OR JENNY YATES DANA M. YOUNG BRADLEY G COUNTY-BRAXTON TAXPAYER NAME BAILEY LESTER PAUL & JOHN STAN. BAZZARRE SCOTT &/OR BAZZARRE SCOTT &/OR BAZZARE SCOTT &/OR BAZZARE SCOTT &/OR BAZZARRE SCOTT &/OR BAZZARE SCOTT &/OR	56AC OG STEER CREEK. 1/3 OF 112AC MINERALS PEIFFERS. 1/6 OF 102AC ALL MINS EXCEPT. 1/6 OF 139.1AC ALL MINS EXCEPT. 35AC OTTER. 1/4 OF 4AC COG RACCOON. 1/4 OF 15AC COG RACCOON. 1/4 OF 1/3 OF 60AC OG BIRCH. 33AC EXCHANGE. PLANTATION FORK. 1.92AC POLEMIC. 66.124AC LITTLE BIRCH RIVER. SUGAR CRK. 1AC LITTLE BIRCH. 1/5 OF 90AC OG CEDAR. 1/5 OF 90AC OG CEDAR. 1/5 OF 90AC OG CEDAR. 1/3 OF 38.5AC OG CEDAR. 1/3 OF 38.5AC OG CEDAR. 1/3 OF 3AC OG CEDAR. 1/3 OF 3AC OG CEDAR. 1/3 OF 5AC OG CON CREEK. 2.67 AC CEDAR CREEK. BIRCH. WTS LITTLE BIRCH RIVER. 1/10 OF 7.25AC OG CON CREEK. 1/10 OF 7.25AC OG CON CREEK. 2.61AC CEDAR CREEK. 0.659AC N S ELK. 3.98AC POLEMIC RUN. OTTER. LOT 6 OR 38537 SQ FT ROAD RUN. TAX YEAR-2021 DISTRICT-07-S PROPERTY DESCRIPTION T 3/20 OF 80AC OG TOMS FORK. 86AC OG FALL RUN. 30.125 AC KEITHS RUN & FALL. 71.04AC NEAR BURNSVILLE. 30.43AC N	81.22 79.72 73.35 74.86 3329.19 232.34 72.02 72.02 72.02 72.02 72.02 72.02 188.62 611.29 224.80 589.63 445.44 284.10 72.02 73.70 73.03 72.69 72.19 72.02 72.02 72.02 72.02 72.02 72.02 72.02 72.02 72.02 72.02 72.02 334.62 354.96 72.02 334.62 3354.96 72.02 334.62 3354.96 72.02 334.62 227.81 526.45 248.92 355.21 526.45 248.92 355.21 592.65 118.20 355.21 592.65 118.20 351.40 72.03 1070.14 72.02 72.02 72.03 1070.14 72.02 72.02 72.03 1070.14
	REID WANDA UTT. REXROAD MARGARET ANN. RIFFLE CRAIG LEE ROBBINS TIMOTHY A &/OR ROBINSON KEVIN. SCHNIEDER STEVEN MICHAEL SCHNIEDER STEVEN MICHAEL STALVAKER OLJA SMITH BETTY S SMITH BETTY S STALNAKER CLARA ET AL STALNAKER CLARA ET AL STALNAKER CLARA M ET AL TETER BRANDON LEE THOMPSON HARRY SAMUEL LEE TOLER MARTY THOMAS TOMEY LINDA TOMEY LINDA UMANETZ STEPHEN VILLERS DONZELLA WESTFALL JAMES WILLIAM &/OR WICKETT IRIS J &/OR WICKETT IRIS J &/OR WILKERSON CHARLES &/OR ROBERT WILLIAMS MARY L WILLIAMS TERRY &/OR JENNY VATES DANA M YOUNG BRADLEY G COUNTY-BRAXTON TAXPAYER NAME BALLEY LESTER PAUL & JOHN STAN. BAKER JOHN C ESTATE BARZARRE SCOTT &/OR BAZZARRE SCOTT &/OR BAZZARE SCOTT &/OR BAZZARE SCOTT &/OR BAZYARE SCOTT &/OR BARY H H HS. BROWN IRIS L BROW	56AC OG STEER CREEK. 1/3 OF 112AC MINERALS PEIFFERS. 1/6 OF 102AC ALL MINS EXCEPT. 1/6 OF 139.1AC ALL MINS EXCEPT. 35AC OTTER. 1/4 OF 40C COG RACCOON 1/4 OF 15AC COG RACCOON 1/4 OF 15AC COG RACCOON 1/4 OF 13 OF 60AC OG BIRCH. 33AC EXCHANGE. PLANTATION FORK 1.92AC POLEMIC. 66.124AC LITTLE BIRCH RIVER. SUGAR CRK. 1AC LITTLE BIRCH. 1/5 OF 19.52AC OG CEDAR. 1/5 OF 90AC OG CEDAR. 1/3 OF 38.5AC OG CEDAR. 1/3 OF 38.5AC OG CEDAR. 1/3 OF 38.5AC OG CEDAR. 1/3 OF 38.5AC OG CEDAR. 1/3 OF 36.2AC OG CEDAR. 1/3 OF 30.2C COA CEDAR. 2.67 AC CEDAR CREEK. 1/10 OF 5.09AC CEDAR. 1/10 OF .5AC COON CREEK. 1/10 OF .5AC COON CREEK. 1/10 OF .5AC COON CREEK. 2.61 AC CEDAR CREEK. 3.98AC POLEMIC RUN. OTTER. LOT 6 OR 38537 SQ FT ROAD RUN. TAX YEAR-2021 DISTRICT-07-S PROPERTY DESCRIPTION T 3/20 OF 80AC OG TOMS FORK. 86AC OG FALL RUN. 30.125 AC KEITHS RUN & FALL. 71.04AC NEAR BURNSVILLE. 1.04C NEAR BURNSVILLE. 1.04C NEAR BURNSVILLE. 30.43AC KEITH R	81.22 79.72 73.35 74.86 3329.19 232.34 72.02 72.02 72.02 72.02 72.02 72.02 188.62 611.29 224.80 589.63 445.44 284.10 72.02 73.70 73.03 72.69 72.19 72.02 72.02 72.02 72.02 72.02 72.02 72.02 354.45 1171.62 144.39 85.91 354.96 354.96 354.96 325.8 1178.90 324.62 334.62 335.21 335.21 592.65 118.20 351.40 72.02 351.40 72.02 351.40 72.02 351.40 72.02 355.21 592.65 118.20 351.40 72.02 72.03 351.40 72.02 351.40 72.02 72.03 351.40 72.02 72.03 351.40 72.02 72.03 351.40 72.02 72.03 351.40 72.02 72.02 72.86 72.86
	REID WANDA UTT. REXROAD MARGARET ANN. RIFFLE CRAIG LEE. RIFFLE CRAIG LEE. ROBBINS TIMOTHY A &/OR ROBINSON KEVIN. SCHNIEDER STEVEN MICHAEL SCHNIEDER STEVEN MICHAEL SCHNIETTY S SMITH BETTY	56AC OG STEER CREEK. 1/3 OF 112AC MINERALS PEIFFERS. 1/6 OF 102AC ALL MINS EXCEPT. 1/6 OF 139.1AC ALL MINS EXCEPT. 35AC OTTER. 1/4 OF 40C COG RACCOON 1/4 OF 15AC COG RACCOON 1/4 OF 15AC COG RACCOON 1/4 OF 13 OF 60AC OG BIRCH. 33AC EXCHANGE. PLANTATION FORK. 1.92AC POLEMIC. 66.124AC LITTLE BIRCH RIVER. SUGAR CRK. 1AC LITTLE BIRCH. 1/5 OF 19.52AC OG CEDAR. 1/5 OF 90AC OG CEDAR. 1/5 OF 38.5AC OG CEDAR. 1/3 OF 38.5AC OG CEDAR. 1/3 OF 38.5AC OG CEDAR. 1/3 OF 36.2AC OG CEDAR. 1/3 OF 3.62AC OG CEDAR. 2.67 AC CEDAR CREEK. 1/10 OF 5.75AC OG CON CREEK. 2.61 AC CEDAR CREEK. 1/10 OF 5.25AC OG CON CREEK. 2.61 AC CEDAR CREEK. 1.94AC NEW SURVEY RUSH FORK. 5.64 C OBRIEN FORK. 2.04 OBRIEN CREEK. 5.84 C S ELK. 1.94AC NEW SURVEY RUSH FORK. 5.64 C OG FALL RUN. 3.98AC POLEMIC RUN. 0TTER. LOT 6 OR 38537 SQ FT ROAD RUN. TAX YEAR-2021 DISTRICT-07-S PROPERTY DESCRIPTION T 3/20 OF 80AC OG TOMS FORK. 86AC OG FALL RUN. 3.043AC NEAR BURNSVILLE. 3.043AC NEAR B	81.22 79.72 73.35 74.86 3329.19 232.34 72.02 72.02 72.02 72.02 72.02 72.02 188.62 611.29 224.80 224.80 224.80 73.70 73.03 72.09 73.03 72.09 72.02 73.70 72.02 72.02 72.02 72.03 84.75 172.84 172.84 172.84 172.84 172.84 172.84 172.84 354.96 82.58 1171.62 334.62 334.62 289.09 334.62 334.62 289.09 334.62 72.02 334.62 289.09 332.61 178.90 122.27 260.32 227.81 526.45 2248.92 SALT LICK OTAL DUE 72.02 355.21 592.65 118.20 150.37 351.40 72.02 355.21 592.65 118.20 1070.14 72.02 72.86 72.02 438.41 75.52
	REID WANDA UTT. REXROAD MARGARET ANN. RIFFLE CRAIG LEE. RIFFLE CRAIG LEE. ROBBINS TIMOTHY A &/OR ROBINSON KEVIN. SCHNIEDER STEVEN MICHAEL SCHNIEDER STEVEN MICHAEL STALVAKER CLARA CHAES SMITH BETTY S SMITH BE	56AC OG STEER CREEK. 1/3 OF 112AC MINERALS PEIFFERS. 1/6 OF 102AC ALL MINS EXCEPT. 1/6 OF 139.1AC ALL MINS EXCEPT. 35AC OTTER. 1/4 OF 40C COG RACCOON 1/4 OF 15AC COG RACCOON 1/4 OF 15AC COG RACCOON 1/4 OF 13 OF 60AC OG BIRCH 33AC EXCHANGE. PLANTATION FORK. 1.92AC POLEMIC. 66.124AC LITTLE BIRCH RIVER. SUGAR CRK. 1AC LITTLE BIRCH. 1/5 OF 19.52AC OG CEDAR. 1/5 OF 75AC OG CEDAR. 1/5 OF 75AC OG CEDAR. 1/3 OF 38.5AC OG CEDAR. 1/3 OF 36.2AC OG CEDAR. 1/3 OF 5AC OG CEDAR. 1/5 OF 90AC COAL CEDAR. 2.67 AC CEDAR CREEK. 2.67 AC CEDAR CREEK. 1/10 OF .5AC COON CREEK. 2.61 AC CEDAR CREEK. 0.659AC N S ELK. 1.94AC NEW SURVEY RUSH FORK. 5AC O'BRIEN FORK. 20AC OBRIEN CREEK. 58AC S S ELK. 3.98AC POLEMIC RUN. 30.125 AC KEITHS RUN & FALL. 71.04AC NEAR BURNSVILLE. 30.43AC NEAR BUR	81.22 79.72 73.35 74.86 3329.19 232.34 72.02 72.02 72.02 72.02 72.02 188.62 611.29 224.80 224.80 224.80 224.80 224.80 72.02 73.03 72.02 73.03 72.09 73.03 72.09 72.09 72.09 72.09 72.09 72.09 83.42 72.09 72.09 83.42 72.09 84.75 172.84 720.66 82.58 1171.62 72.02 72.02 334.62 72.02 72.02 334.62 72.02 334.62 72.02 334.62 72.02 334.62 227.81 526.45 227.81 526.45 227.81 5292.65 118.20 72.02 355.21 592.65 118.20 72.02 355.21 592.65 118.20 72.02 355.21 592.65 118.20 72.02 355.21 592.65 118.20 72.02
	REID WANDA UTT. REXROAD MARGARET ANN. RIFFLE CRAIG LEE. RIFFLE CRAIG LEE. ROBINS TIMOTHY A &/OR ROBINSON KEVIN. SCHNIEDER STEVEN MICHAEL SCHNIEDER STEVEN MICHAEL SETTERS RICHARD CLAYTON. SHACKLEFOD CIJA. SHAFER BARBARA. SILITCH PETER. SINGLETON WILLIAM CHASE SMALLWOOD JAMES W. SMITH BETTY S. SMITH S. SMITH S. SMITH S. SMITH S. SMITH S. SMITH S. SM	56AC OG STEER CREEK. 1/3 OF 112AC MINERALS PEIFFERS. 1/6 OF 102AC ALL MINS EXCEPT. LOT 24 OR .73AC FOREST. 35AC OTTER. 1/4 OF 4AC COG RACCOON. 1/4 OF 53.52AC OG CEDAR. 1/4 OF 15AC COG RACCOON. 1/4 OF 53.52AC OG CEDAR. 1/4 OF 1/3 OF 60AC OG BIRCH. 33AC EXCHANGE. PLANTATION FORK. 1.92AC POLEMIC. 66.124AC LITTLE BIRCH RIVER. SUGAR CRK. 1AC LITTLE BIRCH. 1/5 OF 19.52AC OG CEDAR. 1/5 OF 90AC OG CEDAR. 1/3 OF 38.5AC OG CEDAR. 1/3 OF 38.5AC OG CEDAR. 1/3 OF 32.4C OG CEDAR. 1/3 OF 32.4C OG CEDAR. 1/3 OF 3.62AC OG CEDAR. 1/3 OF SAC OG CEDAR. 1/3 OF SAC OG CEDAR. 1/3 OF SAC OG CEDAR. 1/3 OF SAC OG CEDAR. 1/3 OF 5AC OG CEDAR. 1/3 OF 3.62AC COG CEDAR. 1/3 OF 3.62AC COG CEDAR. 1/3 OF 5AC OG CEDAR. 1/3 OF SAC OG CEDAR. 1/3 OF SAC OG CEDAR. 1/3 OF 3.62AC COG CEDAR. 1/3 OF 3.62AC COG CEDAR. 1/3 OF 3.62AC COG CEDAR. 1/3 OF 5AC OG CON CREEK. 0.659AC NS ELK. 1.94AC NEW SURVEY RUSH FORK. 2.61AC CEDAR CREEK. 0.659AC N S ELK. 1.94AC NEW SURVEY RUSH FORK. 2.04C OBRIEN FORK. 3.920 F 80AC OG TOMS FORK. 3.940 C PLEMIC RUN. 3.125 AC KEITHS RUN & FALL. 3.1/4 OF 1.58AC GAS KANAWHA. 1.1/4 OF 1.58AC GAS KANAWHA. 1.1/4 OF 1.58AC GAS KANAWHA. 1.1/4 OF 1.58AC OG RANAWHA. 1.1/4 OF 1.58AC OG RANAWHA. 3.9075AC COG SALT LICK.	81.22 79.72 73.35 74.86 3329.19 232.34 72.02 72.02 72.02 72.02 72.02 72.02 188.62 611.29 224.80 589.63 445.44 284.10 72.02 73.70 73.03 72.69 72.19 72.02 72.02 72.02 72.69 83.42 83.42 84.75 172.84 780.66 82.58 1171.62 72.02 72.02 72.02 334.62 354.96 72.02 354.96 72.02 324.62 324.92 324.92 324.92 325.21 526.45 248.92 355.21 526.45 248.92 355.21 522.65 118.20 355.21 552.65 118.20 72.02 72.02 72.02 72.02 351.40 72.86 72.02 72.02 72.02 72.02 72.02 1169.45 72.02 72.02 1169.45 72.02 72.02 1169.45 72.02 72.02 72.02 72.02 1169.45 72.02 77.39
	REID WANDA UTT. REXROAD MARGARET ANN. RIFFLE CRAIG LEE. RIFFLE CRAIG LEE. ROBINSON KEVIN. SCHNIDER STEVEN MICHAEL. SCHNIEDER STEVEN MICHAEL. SETTERS RICHARD CLAYTON. SHACKLEFORD CIJA. SHAFER BARBARA. SILITCH PETER. SINGLETON WILLIAM CHASE. SMITH BETTY S. SMITH BETY S. SMITH BETTY S. SMITH BETY S. SMITH BETTY S. SMITH BETY S. SMITH BETTY S. SMITH BE	56AC OG STEER CREEK. 1/3 OF 112AC MINERALS PEIFFERS. 1/6 OF 103.1AC ALL MINS EXCEPT. LOT 24 OR .73AC FOREST. .35AC OTTER. 1/4 OF 4AC COG RACCOON. 1/4 OF 15AC COG RACCOON. 1/4 OF 53.52AC OG CEDAR. 1/4 OF 1/3 OF 60AC OG BIRCH. .33AC EXCHANGE. PLANTATION FORK. 1.92AC POLEMIC. 66.124AC LITTLE BIRCH RIVER. SUGAR CRK. 1AC LITTLE BIRCH. 1/5 OF 19.52AC OG CEDAR. 1/5 OF 90AC OG CEDAR. 1/3 OF 38.5AC OG CEDAR. 1/3 OF 38.5AC OG CEDAR. 1/3 OF 362AC OG CEDAR. 1/3 OF 5AC COG CON CREEK. 1/10 OF .5AC COON CREEK. 1/10 OF .5AC COON CREEK. 1/10 OF .5AC COON CREEK. </td <td> 81.22 79.72 73.35 74.86 3329.19 232.34 72.02 72.02 72.02 72.02 72.02 72.02 188.62 611.29 224.80 589.63 445.44 284.10 72.02 73.70 73.03 72.69 72.19 72.02 72.02 72.02 72.02 72.02 72.02 334.62 289.09 354.96 355.91 354.96 354.96 355.21 289.09 382.61 178.90 334.62 289.09 332.61 178.90 325.8 1171.62 354.96 72.02 334.62 289.09 382.61 178.90 355.21 289.09 355.21 289.09 355.21 592.65 118.20 355.21 592.65 118.20 355.21 592.65 118.20 351.40 72.02 77.39 72.02 77.02 72.02 77.02 77.02 77.02 77.02</td>	81.22 79.72 73.35 74.86 3329.19 232.34 72.02 72.02 72.02 72.02 72.02 72.02 188.62 611.29 224.80 589.63 445.44 284.10 72.02 73.70 73.03 72.69 72.19 72.02 72.02 72.02 72.02 72.02 72.02 334.62 289.09 354.96 355.91 354.96 354.96 355.21 289.09 382.61 178.90 334.62 289.09 332.61 178.90 325.8 1171.62 354.96 72.02 334.62 289.09 382.61 178.90 355.21 289.09 355.21 289.09 355.21 592.65 118.20 355.21 592.65 118.20 355.21 592.65 118.20 351.40 72.02 77.39 72.02 77.02 72.02 77.02 77.02 77.02 77.02
	REID WANDA UTT. REXROAD MARGARET ANN. RIFFLE CRAIG LEE. RIFFLE CRAIG LEE. ROBINSON KEVIN. SCHNIDER STEVEN MICHAEL. SCHNIEDER STEVEN MICHAEL. SETTERS RICHARD CLAYTON. SHACKLEFORD CIJA. SHACKLEFORD CIJA. SHATER BABBARA. SILITCH PETER. SINGLETON WILLIAM CHASE. SMITH BETTY S. SMITH BETTY S. SM	56AC OG STEER CREEK. 1/3 OF 112AC MINERALS PEIFFERS. 1/6 OF 103.1AC ALL MINS EXCEPT. LOT 24 OR .73AC FOREST. .35AC OTTER. 1/4 OF 4AC COG RACCOON. 1/4 OF 15AC COG RACCOON. 1/4 OF 15AC COG RACCOON. 1/4 OF 15AC COG RACCOON. 1/4 OF 13.0 F 60AC OG BIRCH. .33AC EXCHANGE. PLANTATION FORK. 1.92AC POLEMIC. 66.124AC LITTLE BIRCH RIVER. SUGAR CRK. 1/5 OF 19.52AC OG CEDAR. 1/5 OF 90AC OG CEDAR. 1/5 OF 90AC OG CEDAR. 1/3 OF 38.5AC OG CEDAR. 1/3 OF 362AC OG CEDAR. 1/3 OF 5AC COG CEDAR. 1/3 OF 5AC COG CEDAR. 1/3 OF 5AC COG CON CREEK. 1/10 OF .5AC COON CREEK. <td> 81.22 79.72 73.35 74.86 3329.19 232.34 72.02 72.02 72.02 72.02 72.02 72.02 72.03 445.44 284.10 72.02 73.70 73.03 72.09 72.09 72.09 72.09 72.09 72.09 72.09 72.69 83.42 72.69 83.42 84.75 172.84 720.2 334.62 85.91 354.96 82.58 1171.62 444.39 85.91 354.96 82.58 1171.62 334.62 289.09 334.62 289.09 334.62 72.02 334.62 289.09 332.61 178.90 122.27 260.32 227.81 526.45 218.90 355.21 72.02 355.21 592.65 118.20 150.37 351.40 72.02 355.21 592.65 118.20 1070.14 72.02 72.02 438.41 72.02 72.02 438.41 75.52 72.02 438.41 75.52 72.02 77.02 72.02 77.02 72.02 77.02 77.02 77.02 72.02 77.02 72.02 77.02 77.02</td>	81.22 79.72 73.35 74.86 3329.19 232.34 72.02 72.02 72.02 72.02 72.02 72.02 72.03 445.44 284.10 72.02 73.70 73.03 72.09 72.09 72.09 72.09 72.09 72.09 72.09 72.69 83.42 72.69 83.42 84.75 172.84 720.2 334.62 85.91 354.96 82.58 1171.62 444.39 85.91 354.96 82.58 1171.62 334.62 289.09 334.62 289.09 334.62 72.02 334.62 289.09 332.61 178.90 122.27 260.32 227.81 526.45 218.90 355.21 72.02 355.21 592.65 118.20 150.37 351.40 72.02 355.21 592.65 118.20 1070.14 72.02 72.02 438.41 72.02 72.02 438.41 75.52 72.02 438.41 75.52 72.02 77.02 72.02 77.02 72.02 77.02 77.02 77.02 72.02 77.02 72.02 77.02
	REID WANDA UTT. REXROAD MARGARET ANN. RIFFLE CRAIG LEE. RIFFLE CRAIG LEE. ROBINSON KEVIN. SCHNIDER STEVEN MICHAEL. SCHNIEDER STEVEN MICHAEL. SETTERS RICHARD CLAYTON. SHACKLEFORD CIJA. SHACKLEFORD CIJA. SHACKLEFORD WILLIAM CHASE. SMITH BETTY S. SMITH BETTY S. S	56AC OG STEER CREEK. 1/3 OF 112AC MINERALS PEIFFERS. 1/6 OF 103.1AC ALL MINS EXCEPT. LOT 24 OR .73AC FOREST. .35AC OTTER. 1/4 OF 4AC COG RACCOON. 1/4 OF 15AC COG RACCOON. 1/4 OF 15AC COG RACCOON. 1/4 OF 15AC COG RACCOON. 1/4 OF 13.0 F 60AC OG BIRCH. .33AC EXCHANGE. PLANTATION FORK. 1.92AC POLEMIC. 66.124AC LITTLE BIRCH RIVER. SUGAR CRK. 1/5 OF 19.52AC OG CEDAR. 1/5 OF 90AC OG CEDAR. 1/5 OF 90AC OG CEDAR. 1/3 OF 38.5AC OG CEDAR. 1/3 OF 32AC OG CEDAR. 1/3 OF 36.2AC OG CEDAR. 1/3 OF 50AC COAL CEDAR 1/3 OF 50AC COAL CEDAR. 1/3 OF 5.0AC COAL CEDAR. 1/3 OF 5.0AC COAL CEDAR. 1/4 OF 1.52AC OG COON CREEK. 1/5 OF 90AC COAL CEDAR. 1/2 OF 5.09AC CEDAR. 1/3 OF 5.09AC CEDAR. 1/4 OF 7.25AC OG COON CREEK. 1/10 OF .5AC COON CREEK. 1/10 OF .5AC COON CREEK. .5AA	81.22 79.72 73.35 74.86 3329.19 232.34 72.02 72.02 72.02 72.03 355.21 592.65 118.20 122.27 260.32 227.81 526.45 227.81 526.45 72.02 72.02 72.02 72.02 72.03 1070.14 72.02
	REID WANDA UTT. REXROAD MARGARET ANN. RIFFLE CRAIG LEE. RIFFLE CRAIG LEE. ROBINSON KEVIN. SCHNIDER STEVEN MICHAEL. SCHNIEDER STEVEN MICHAEL. STALNAKEF CLARA DELAYTON. SMITH BETTY S. SMITH BETTY	56AC OG STEER CREEK. 1/3 OF 112AC MINERALS PEIFFERS. 1/6 OF 103.1AC ALL MINS EXCEPT LOT 24 OR.73AC FOREST. .35AC OTTER. 1/4 OF 4AC COG RACCOON. 1/4 OF 15AC COG RACCOON. 1/4 OF 15AC COG RACCOON. 1/4 OF 13.0 F 60AC OG BIRCH. .33AC EXCHANGE. PLANTATION FORK. 1.92AC POLEMIC. 66.124AC LITTLE BIRCH. .1/5 OF 19.52AC OG CEDAR. .1/5 OF 75AC OG CEDAR. .1/5 OF 75AC OG CEDAR. .1/5 OF 75AC OG CEDAR. .1/3 OF 38.5AC OG CEDAR. .1/3 OF 38.5AC OG CEDAR. .1/3 OF 362AC OG CEDAR. .1/3 OF 5AC OG CONCKED FORK. LOT B CHEMICAL TOWN CEDAR .1/3 OF 5.09AC CEDAR .1/3 OF 5.09AC CEDAR .1/3 OF 5.09AC CEDAR .1/3 OF 5.09AC CON CREEK. .1/10 OF 7.25AC OG CONO CREEK. .1/10 OF 7.25AC OG CONO CREEK. .1/10 OF 7.	81.22 79.72 73.35 74.86 3329.19 232.34 72.02 72.02 72.02 72.02 72.02 72.02 72.02 72.03 72.03 72.03 72.09 72.02 72.09 72.02 72.02 72.02 72.03 72.03 72.03 72.03 72.03 72.03 72.03 72.03 72.03 72.03 72.03 72.02 72.02 72.02 72.02 72.02 72.02 72.02 72.03 354.96 72.02 72.02 72.02 72.02 72.03 354.96 72.02 72.02 334.62 227.81 526.45 355.21 592.65 118.20 72.02 355.21 520.32 227.81 520.45 355.21 520.52 120.32 72.02
	REID WANDA UTT. REXROAD MARGARET ANN. RIFFLE CRAIG LEE. RIFFLE CRAIG LEE. ROBBINS TIMOTHY A &/OR ROBINSON KEVIN. SCHNIEDER STEVEN MICHAEL. SCHNIEDER STEVEN MICHAEL. SETTERS RICHARD CLAYTON. SHACKLEFORD CIJA. SHAFER BARBARA. SILITCH PETER. SINGLETON WILLIAM CHASE. SMALLWOOD JAMES W. SMITH BETTY S. SMITH BE	56AC OG STEER CREEK. 1/3 OF 112AC MINERALS PEIFFERS. 1/6 OF 139.1AC ALL MINS EXCEPT LOT 24 OR. 73AC FOREST. .35AC OTTER. .1/4 OF 4AC COG RACCOON. 1/4 OF 15AC COG RACCOON. 1/4 OF 15AC COG RACCOON. 1/4 OF 13.52AC OG CEDAR. 1/4 OF 1/3 OF 60AC OG BIRCH. .33AC EXCHANGE. PLANTATION FORK. .192AC POLEMIC. 66.124AC LITTLE BIRCH. .1/5 OF 19.52AC OG CEDAR. .1/5 OF 75AC OG CEDAR. .1/5 OF 75AC OG CEDAR. .1/3 OF 38.5AC OG CEDAR. .1/3 OF 38.5AC OG CEDAR. .1/3 OF 38.5AC OG CEDAR. .1/3 OF 3.62AC OG CEDAR. .1/3 OF 5AC OG CONCREEK .2.75AC OG CROOKED FORK. LOT B CHEMICAL TOWN CEDAR .2.67 AC CEDAR CREEK. .1/10 OF 7.25AC OG COON CREEK. .1/10 OF 7.25AC OG COON CREEK. .1/10 OF 7.25AC OG COON CREEK. .1/10 OF 7.25AC OG CON CREEK. .1/10 OF 7.25AC OG CON CREEK.	81.22 79.72 73.35 74.86 3329.19 232.34 72.02 72.02 72.02 72.02 72.02 72.02 188.62 611.29 224.80 589.63 445.44 284.10 72.02 73.70 73.70 73.03 72.69 72.19 72.02 72.02 72.02 72.02 72.02 72.02 83.42 84.75 1172.84 780.66 82.58 1171.62 354.96 354.96 354.96 354.96 354.91 354.96 354.96 72.02 334.62 289.09 382.61 178.90 325.81 122.27 220.32 227.81 592.65 118.20 150.37 351.40 72.02 72.02 351.40 72.02 72.02 351.40 72.02
	REID WANDA UTT. REXROAD MARGARET ANN. RIFFLE CRAIG LEE RIFFLE CRAIG LEE ROBBINS TIMOTHY A &/OR ROBINSON KEVIN. SCHNIEDER STEVEN MICHAEL SCHNIEDER STEVEN MICHAEL SMITH BETTY S SMITH BETTY S SM	56AC OG STEER CREEK. 1/3 OF 112AC MINERALS PEIFFERS. 1/6 OF 1032.1AC ALL MINS EXCEPT 1/7 OF 139.1AC ALL MINS EXCEPT	81.22 79.72 73.35 74.86 3329.19 232.34 72.02 72.02 72.02 72.02 72.02 72.02 72.02 72.03 72.03 72.03 72.03 72.09 72.02 73.03 72.09 72.09 72.09 72.09 72.09 72.09 72.09 83.42 72.09 83.42 72.09 83.42 72.09 83.42 72.09 334.62 72.02 72.02 72.02 72.02 72.02 72.02 72.02 72.02 72.02 72.02 72.02 72.02 72.02 334.62 227.81 526.45 227.81 526.45 227.81 5292.65 118.20 72.02 72.02 72.02 72.02 72.03 1070.14 72.02 72.
	REID WANDA UTT. REXROAD MARGARET ANN. RIFFLE CRAIG LEE ROBBINST IMOTHY A &/OR ROBINSON KEVIN. SCHNIEDER STEVEN MICHAEL SCHNIEDER STEVEN MICHAEL SMITH BETTY S SMITH BETTY B	56AC OG STEER CREEK. 1/3 OF 112AC MINSERALS PEIFFERS. 1/6 OF 139.1AC ALL MINS EXCEPT 1/6 OF 139.1AC ALL MINS EXCEPT 1/6 OF 139.1AC ALL MINS EXCEPT	81.22 79.72 73.35 74.86 3329.19 232.34 72.02 72.02 72.02 72.02 72.03 72.03 72.03 72.03 72.03 72.03 72.03 72.09 72.03 72.09 72.09 72.09 72.09 72.09 72.09 72.09 72.09 72.09 72.09 83.42 72.09 72.09 83.42 72.09 72.09 83.42 72.02 72.03 72.03 72.03 72.03 72.03 72.03 72.02 72.02 72.02 72.02 72.02 72.03 355.21 178.90 122.27 260.32 227.81 526.45 178.90 122.27 260.32 227.81 526.45 72.02 72.0
	REID WANDA UTT. REXROAD MARGARET ANN. RIFFLE CRAIG LEE RIFFLE CRAIG LEE ROBBINS TIMOTHY A &/OR ROBINSON KEVIN. SCHNIEDER STEVEN MICHAEL SCHNIEDER STEVEN MICHAEL SMITH BETTY S SMITH	56AC OG STEER CREEK. 1/3 OF 112AC MINSEALS PEIFFERS. 1/6 OF 139.1AC ALL MINS EXCEPT 1/6 OF 139.1AC ALL MINS EXCEPT	81.22 79.72 73.35 74.86 3329.19 232.34 72.02 72.02 72.02 72.02 72.02 72.02 72.02 72.02 72.03 72.03 72.09 72.02 72.02 72.09 72.02 72.09 72.02 72.09 83.42 84.75 172.84 72.02 72.02 72.03 85.91 354.96 72.02 72.02 334.62 354.96 72.02 334.62 354.96 72.02 334.62 248.92 335.21 526.45 248.92 355.21 526.45 248.92 355.21 526.45 355.21 526.45 355.21 526.45 355.21 526.45 355.21 526.45 248.92 72.02

Please continue to LEGALS page18

Braxton County, WV







CRITTERS ENTERPRISE: Certified Class I & II septic intallations, repairs, inspections, and maintenance provider. We also provide dozer, excavator and dump truck services. Contact Eddie Facemire at 304-364-12-27p 2257.



BRAXTON COUNTY SHERIFF LOU DELLAMEA IS ACCEPTING APPLICATIONS FOR THE POSITION OF CHIEF DEPUTY SHERIFF OF BRAXTON COUNTY: Duties shall include; but are not limited to: direct supervision of all subordinate deputy sheriffs, preparing all work schedules, including dam patrol assignments and all other reports for the sheriff's approval. Applicants must be a certified police officer with prior experience in supervising police officers. Starting salary will be \$32,500.00. Applications can be picked up at the Sheriff's office in the courthouse and shall be submitted to: Sheriff Lou Dellamea, PO Box 546, Sutton, WV 26601 By October 28, 2022. 10-11 10-18b

HELP WANTED: In search of person/s to provide home care for young adult during summer and school holidays in the Napier/Bulltown WV area. Drug & background check. First Aid & CPR required. Call 1-304-689-8-30 10-18p



FOR RENT: Single family, 2 bedroom mobile home in Nebo. Nonsmoking unit. Absolutely no pets FIRM. \$600 per month, plus utilities. \$600 security deposit. References required Background checks performed. No illegal activities. Now taking applications. Dalmatian Trailer Parks & Properties, LLC. Call 304-765-5071. 10-11 11-1b

BURNSVILLE TRAILER PARK: Trailer lots for rent only, NO trailers for rent! Background check required. Trash & sewer included. Absolutely NO pets! Call (304)853-9103 today.



Friday, October 14 and Saturday, October 15, 9am to 4pm. Drake residence on Big Run Hill on Wilsie Road, 2 mile off Rt. 4 from 10-11p Frametown.

NO HUNTING ORTRESPASSING on the property of Mary Ruth Uldrich, 2711 Sugar Camp Road, Gassaway, WV. Violators will be prosecuted 9-27 10-11b



TRAIN ONLINE TO DO MEDICAL BILLING! Become a Medical Office Professional online at CTI! Get Trained, Certified & ready to work in months! Call 877-635-0244. The Mission, Program Information and Tuition is located at CareerTechnical. edu/consumer-information. (M-F 8am-6pm ET)

LOOKING FOR ASSISTED LIVING, memory care, or independent living? A Place for Mom simplifies the process of finding senior living at no cost to your family. Call 1-888-918-8270 today!

STROKE AND CARDIOVASCULAR DISEASE are leading causes of death, according to the American Heart Association. Screenings can provide peace of mind or early detection! Contact Life Line Screening to schedule your screening. Special offer - 5 screenings for just \$149. Call 1-855-915-3562

DON'T LET THE STAIRS LIMIT YOUR MOBILITY! Discover the ideal solution for anyone who struggles on the stairs, is concerned about a fall or wants to regain access to their entire home. Call AmeriGlide today! 1-844-592-5113

PORTABLE OXYGEN CONCENTRATOR May Be Covered by Medicare! Reclaim independence and mobility with the compact design and long-lasting battery of Inogen One. Free information kit! Call 833-274-3943

UP TO \$15,000.00 OF GUARANTEED LIFE INSURANCE! No medical exam or health questions. Cash to help pay funeral and other final expenses. Call Physicians Life Insurance Company- 888-217-5559 or visit www.Life55plus.info/wv

DENTAL INSURANCE from Physicians Mutual Insurance Company. Coverage for 350 plus procedures. Real dental insurance - NOT just a discount plan. Do not wait! Call now! Get your FREE Dental Information Kit with all the

October 13, 9am to 6pm, and SECURITY DISABILITY or Appealing a Denied Claim? Call Bill Gordon & Assoc. Our case managers simplify the process & work hard to help with your case. Call 1-844-448-0317 FREE Consultation. Local Attorneys Nationwide [Mail: 2420 N St NW, Washington DC. Office: Broward Co. FL (TX/NM Bar.)]

> AT&T INTERNET. Starting at \$40/month w/12-mo agmt. Includes 1 TB of data per month. Get More For Your High-Speed Internet Thing. Ask us how to bundle and SAVE! Geo & svc restrictions apply. Call us today 1-844-358-7158.

> **4G LTE HOME INTERNET** Now Available! Get GotW3 with lightning fast speeds plus take your service with you when you travel! As low as \$109.99/mo! 833-586-1598

> **DIRECTV STREAM** - The Best of Live & On-Demand On All Your Favorite Screens. CHOICE Package, \$84.99/ mo for 12 months. Stream on 20 devices in your home at once. HBO Max included for 3 mos (w/CHOICE Package or higher.) No annual contract, no hidden fees! Some restrictions apply. Call IVS 1-855-656-0296

> DISH NETWORK. \$64.99 for 190 Channels! Blazing Fast Internet, \$19.99/mo. (where available.) Switch & Get a FREE \$100 Visa Gift Card. FREE Voice Remote. FREE HD DVR. FREE Streaming on ALL Devices. Call today! 1-855-736-4350

> EARTHLINK HIGH SPEED INTERNET. As Low As \$49.95/ month (for the first 3 months.) Reliable High Speed Fiber Optic Technology. Stream Videos, Music and More! Call Earthlink Today 1-866-305-7264

> **INTERNET** - 25mbps starting at \$49.99/mo! Get More Data FREE Off-Peak Data. FAST download speeds. WiFi built in! FREE Standard Installation for lease customers! Limited Time, Call 1-877-567-2866

> professional installs. Senior & Military Discounts available. Call: 844-601-2044

Beautiful New Blinds & Shades.

SAFE STEP. NORTH AMERICA'S #1 WALK-IN **TUB.** Comprehensive lifetime warranty. Top-of-the-line installation and service. Now featuring our FREE shower package and \$1600 Off for a limited time! Call today! Financing available. Call Safe Step 1-844-803-1282

HANDS ON THE RIVER MASSAGE, Geraldine Gardner, LMT, 3422 Pennsylvania Ave., Charleston, WV. Call (304) 541-9139 for an appointment.

PREPARE FOR POWER OUTAGES TODAY with a GENERAC home standby generator \$0 Money Down + Low Monthly Payment Options Request a FREE Quote. Call now before the next power outage: 1-844-901-2301

THE GENERAC PWRCELL, a solar plus battery storage system. SAVE money, reduce your reliance on the arid. prepare for power outages and power your home. Full installation services available. \$0 Down Financing Option. Request a FREE, no obligation, quote today. Call 1-833-310-1895

ELIMINATE GUTTER CLEANING FOREVER! LeafFilter, the most advanced debris-blocking gutter protection. Schedule a FREE LeafFilter estimate today. 15% off Entire Purchase. 10% Senior & Military Discounts. Call 1-844-295-2840

WESLEY FINANCIAL GROUP, LLCTIMESHARE CANCELLATION EXPERTS Over \$50,000,000 in timeshare debt and fees cancelled in 2019. Get free informational package and learn how to get rid of your timeshare! Free consultations. Over 450 positive reviews. Call 844-738-0094



"Have a safe hunt" MIKE ROSS



Are you at risk?

Get Screened for Risks of Stroke and Cardiovascular Disease

5 Screening Package for \$149

Call 855-915-3562





details! 1-855-405-3412 www. dental50plus.com/press #6258 APPLYING FOR SOCIAL

GARAGE SALE: Thursday,



With purchase of a new Safe Step Walk-In Tub. Not applicable with any previous walk-in tub purchase. Offer available while supplies last. No cash value. Must present offer at time of purchase. C\$LB 1082165 NSCB 0082999 0083445





ALL Classifieds are due by 4:00 PM every Thursday!

Classifieds: \$5.00 FIRST 25 words, .20 per word after. Add \$1.00 for border. Classified Display: \$6.75 per column in. Business & Professional: 1 square \$7.00 per week, 2 squares \$14 per week.

Call: (304)765-5193 Fax: (304)765-2754 Email: editor@bcn-news.com Mail in or drop off: 501 Main St. Sutton

Central West Virginia Has Great Services - Use Them And Everyone Benefits!



LEGAL NOTICES Braxton Citizens' News, Page 18

October 11, 2022

Continued from LEGALS page 16

eontinaed nom EEGAEO page re
FLEMING MATTHEW MICHAEL
FLEMING MATTHEW MICHAEL
FLOYD ALICIA SUE
GODFREY CRYSTAL
HALL JOHN W
HEATER NOAH J &/OR LENA M
HEDDEN PATRICIA ANN
HENLINE LEO II
ISAACS EARL &/OR DONNA J BIRD
JAMES CARL W &/OR ROBIN L
JAINES CARL W &/OR ROBIN L
JOHNSON BONNIE BELLE LIFE
JONES ROBERT R II
JONES ROBERT R II
JORDAN JOHN D &/OR HOLLY &/OR
KANTOS MICHAEL G
KEENER WILLIAM &/OR SAMANTHA
KENTON MEADOWS
KENTON MEADOWS
KINDER RICHARD LEE &/OR
KUHL RONALD R
LEAKE CHRISTINE
LEWIS MARJORIE
LISTON BROOKS &/OR CYNDI
MAINS DONALD E MCCOURT CHRISTINE
MCCOURT CHRISTINE
MCCOURT CHRISTINE L
MCCOURT CHRISTINE L
MCCRAY AUDIE W &/OR JULIA
MEADOWS CHARLES KENTON II
MORRISON SHARON &
MORRISON VICKI A
NICHOLSON GEORGE
NICHOLSON GEORGE
NICHOLSON GEORGE
NICKELL JAMES R ET AL
PEARSON CHOKO
PENN EVERGREEN LOG INC
PIERCE DAVID RAY &
POTTS NATHAN S &/OR
POTTS NATHAN S &/OR
PRINCE MICHAEL
PRINCE MICHAEL
PRINCE MICHAEL
PRINCE MICHAEL
PRINCE MICHAEL
RIDLER GUY JEAN-PIERRE
ROBINSON HENRY MAYNARD
ROBINSON HENRY MAYNARD
ROLAND RHONDA E
RUSH P F HRS
RUSH P F HRS
SCHOENEMAN JEFFREY
SEARS ETHEL VADAS
SILLMAN CARL &/OR
SILLMAN CARL &/OR
SINGLETON LARMAN & KATHERINE
SKINNER M P ET AL
SMITH VIRGINIA & MABEL WORKMAN
SQUIRES DENNIS F
STARKEY BONNIE
STEWART JEFFREY
STEWART KARL N ET UX
TEN-A-COAL COMPANY
TEN-A-COAL-COMPANY
TEN-A-COAL-COMPANY
TEN-A-COAL-COMPANY
TEN-A-COAL-COMPANY
TEN-A-COAL-COMPANY TEN-A-COAL-COMPANY
TEN-A-COAL-COMPANY TEN-A-COAL-COMPANY TINGLER DARRELL &
TEN-A-COAL-COMPANY TEN-A-COAL-COMPANY TINGLER DARRELL & TINGLER ROY B JR
TEN-A-COAL-COMPANY TEN-A-COAL-COMPANY TINGLER DARRELL & TINGLER ROY B JR TINGLER ROY B JR
TEN-A-COAL-COMPANY TEN-A-COAL-COMPANY TINGLER DARRELL & TINGLER ROY B JR TINGLER ROY B JR WAUGH VERNON SCOTT
TEN-A-COAL-COMPANY TEN-A-COAL-COMPANY TINGLER DARRELL & TINGLER ROY B JR TINGLER ROY B JR WAUGH VERNON SCOTT WESTFALL WILLIAM ROGER &/OR
TEN-A-COAL-COMPANY TEN-A-COAL-COMPANY TINGLER DARRELL & TINGLER ROY B JR TINGLER ROY B JR WAUGH VERNON SCOTT WESTFALL WILLIAM ROGER &/OR
TEN-A-COAL-COMPANY TEN-A-COAL-COMPANY TINGLER DARRELL & TINGLER ROY B JR TINGLER ROY B JR WAUGH VERNON SCOTT WESTFALL WILLIAM ROGER &/OR WILLIAMS ROBIN L &/OR ROBIN L
TEN-A-COAL-COMPANY TEN-A-COAL-COMPANY TINGLER DARRELL & TINGLER ROY B JR TINGLER ROY B JR WAUGH VERNON SCOTT. WESTFALL WILLIAM ROGER &/OR. WILLIAMS ROBIN L &/OR ROBIN L WIMER LANCE M
TEN-A-COAL-COMPANY TEN-A-COAL-COMPANY TINGLER DARRELL & TINGLER ROY B JR TINGLER ROY B JR WAUGH VERNON SCOTT WESTFALL WILLIAM ROGER &/OR WILLIAMS ROBIN L &/OR ROBIN L WIMER LANCE M WIMER LAWRENCE
TEN-A-COAL-COMPANY TEN-A-COAL-COMPANY TINGLER DARRELL & TINGLER ROY B JR TINGLER ROY B JR WAUGH VERNON SCOTT WESTFALL WILLIAM ROGER &/OR WILLIAMS ROBIN L &/OR ROBIN L WIMER LANCE M WIMER LAWRENCE WINE AARON L
TEN-A-COAL-COMPANY TEN-A-COAL-COMPANY TINGLER DARRELL & TINGLER ROY B JR WAUGH VERNON SCOTT WESTFALL WILLIAM ROGER &/OR WILLIAMS ROBIN L &/OR ROBIN L WIMER LANCE M WIMER LAWRENCE WINE AARON L
TEN-A-COAL-COMPANY TEN-A-COAL-COMPANY TINGLER DARRELL & TINGLER ROY B JR. TINGLER ROY B JR. WAUGH VERNON SCOTT. WESTFALL WILLIAM ROGER &/OR WILLIAMS ROBIN L &/OR ROBIN L. WIMER LANCE M WIMER LAWRENCE. WINE AARON L WINE AARON L
TEN-A-COAL-COMPANY TEN-A-COAL-COMPANY TINGLER DARRELL & TINGLER ROY B JR. TINGLER ROY B JR. WAUGH VERNON SCOTT. WESTFALL WILLIAM ROGER &/OR WILLIAMS ROBIN L &/OR ROBIN L. WIMER LANCE M WIMER LAWRENCE. WINE AARON L WINE AARON L WINE AARON L WINE AARON L
TEN-A-COAL-COMPANY TEN-A-COAL-COMPANY TINGLER DARRELL & TINGLER ROY B JR. TINGLER ROY B JR. WAUGH VERNON SCOTT. WESTFALL WILLIAM ROGER &/OR WILLIAMS ROBIN L &/OR ROBIN L. WIMER LANCE M WIMER LAWRENCE. WINE AARON L WINE AARON L
TEN-A-COAL-COMPANY TEN-A-COAL-COMPANY TINGLER DARRELL & TINGLER ROY B JR TINGLER ROY B JR WAUGH VERNON SCOTT WESTFALL WILLIAM ROGER &/OR WILLIAMS ROBIN L &/OR ROBIN L WIMER LANCE M WIMER LANCE M WIMER LANCE M WIME AARON L WINE AARON L WINE AARON L WINE AARON L
TEN-A-COAL-COMPANY TEN-A-COAL-COMPANY TINGLER DARRELL & TINGLER ROY B JR TINGLER ROY B JR WAUGH VERNON SCOTT. WESTFALL WILLIAM ROGER &/OR. WILLIAMS ROBIN L &/OR ROBIN L. WIMER LANCE M WIMER LAWRENCE. WINE AARON L WINE AARON L WINE AARON L WINE AARON L WINE AARON L WINE AARON L WINE LETCHER J & SUSAN A
TEN-A-COAL-COMPANY TEN-A-COAL-COMPANY TINGLER DARRELL & TINGLER ROY B JR WAUGH VERNON SCOTT WESTFALL WILLIAM ROGER &/OR WILLIAMS ROBIN L &/OR ROBIN L WIMER LANCE M WIMER LAWRENCE WINE AARON L WINE LETCHER J & SUSAN A WINE WILLIAM MARTIN &/OR
TEN-A-COAL-COMPANY TEN-A-COAL-COMPANY TINGLER DARRELL & TINGLER ROY B JR TINGLER ROY B JR WAUGH VERNON SCOTT. WESTFALL WILLIAM ROGER &/OR. WILLIAMS ROBIN L &/OR ROBIN L. WIMER LANCE M WIMER LAWRENCE. WINE AARON L WINE AARON L WINE AARON L WINE AARON L WINE AARON L WINE AARON L WINE LETCHER J & SUSAN A

	* 	
16		
	.23.2AC COAL WTS SALT LICK	70.00
••••••	.5.2AC COAL WTS SALT LICK	72.02
	.CLOVER FORK 2.0 AC	72.02
••••••	CLOVER FORK 2.0 AC	90.10
••••••	92AC KANAWHA	448.44
	.KANAWHA 0.20 AC	172.53
	.54.62AC R H FORK OF SALT LICK	445.71
	. 1/6 OF 126.5AC OIL CREEK	240.22
	ORLANDO OIL CREEK LOT 3	80.07
	.37.63AC LITTLE KANAWHA	
	.GRAVEL RUN	255.46
	.95AC SALT LICK	522.34
	.1/15 OF 25AC OG BURNS RUN	72.02
	.1/15 OF 116AC OG BURNS RUN	
	.1.02AC OR LOT 8 O'BRIEN	
	.22.29AC LITTLE KANAWHA	243 90
	.1/2 OF 25AC COAL COPEN RUN	72 02
	.1AC COAL SALT LICK CREEK	72.02
	.0.75AC SALT LICK CREEK	72.02
••••••	.U.75AC SALI LICK CREEK	313.25
••••••	. 1/105 OF 33.35AC OG KANAWHA	72.02
		326.32
	.1/7 OF 16.73AC OG KNAWLS CREEK	72.02
	.10.23AC LOT 18 MILLSTONE RUN	144.39
	.11.09AC FALL RUN	626.81
	.2AC BURNS RUN	72.51
	.2.20 AC LOT #3	255.46
	.1.45 AC LOT 4	
	.1/2 OF 50AC OG KEITH RUN	75.03
	.1/2 OF 17.25AC OG KANAWHA	72.03
••••••	OBRIEN	702.25
	.1.99AC BRAGG RUN	110.20
	.WOLF PEN LOT 6	180.57
	.WOLF PEN RUN LOT 15	
	.WOLF PEN RUN LOT 5	
	.0.94 AC KNAWLS CREEK	83.07
	.1/54 OF 33.35AC OG KANAWHA	72.02
	.115AC GAS POSEY RUN	93 13
	90AC LOT 6	
••••••	.19AC FALL RUN	230.02
	. 1AC FALL RUN	230.09
	. 1AC FALL RUN	475.08
	.13.84AC WTS BICKEL FORK	82.58
	25AC BICKEL FORK	76.04
	.22AC FEE BICKEL FORK	82.58
	.79.89 AC BICKELS FORK	133.83
	.BICKEL FORK-BIG RUN	75.52
	.232.64AC SALT LICK	
	WTS KANAWHA TRACE RUN	
	.KANAWHA TRACE RUN	
	.CLOVER FORK	
	.1/2 OF 277.5AC COG OIL CREEK	104.05
••••••	. 1/2 OF 2/7.5AC COG OIL CREEK	104.85
	.40.2AC COG OIL CREEK	80.07
	.1AC OIL CREEK	92.80
	.SHREVE RUN 5/54 OF 32AC	79.19
	.3 LOTS SALT LICK	183.58
	.0.845 AC L KANAWHA RIVER	
	.83.75AC ALL MINS EXCEPT COAL	87.76
	.OIL CREEK 4.5 AC	114.23
	12,43AC PAW PAW BUN	274.05
	SALT LICK 157.25 AC	486.64
	.1/7 OF 105.11AC OG & MINERALS	73 18
	74AC WTS SALT LICK	150.00
		70.00
	. 1/4 OF .5AC COAL PAW PAW RUN	72.02
	.45AC OG PAW PAW RUN	
	.26.75AC OG PAW PAW RUN	75.37
	.81.25AC ALL MINS PAW PAW RUN	98.81
	.1/4 OF .5AC COAL PAW PAW	72.02
	LONG RUN	777.65
	.1/3 OF 32.6AC LONG RUN	151.94
	.1/3 OF 32.6AC LONG RUN	151.94
	.1.01AC OR LOT 15 KANAWHA	
	.1.03AC O'BRIEN FORK	263 30
	.29.25AC LITTLE KANAWHA	
	KEITH RUN - FALL RUN 60.0 AC	357.99
	.1.77AC FALL RUN (SURFACE)	466.05
	.1AC CORLEY	
	.CORLEY 25.5 AC	234.18
	.1AC COAL WTS SALT LICK	72.02
	.2AC COAL CORLEY	72.02
	.25AC COAL SALT LICK	72.02
	.COPEN 68.1X35.3X70.3X59.0	
	24AC KANAWHA	
	24AC KANAWHA FALL RUN LEFT FORK 14 AC	330.35

COUNTY-BRAXTON	TAX YEAR-2021 DISTRICT-0	08-SUTTON
TAXPAYER NAME BIRD LEIGH ANNA	PROPERTY DESCRIPTION	TOTAL DUE
BRONKHURST MARTIN L		
CAFE CIMINO LLC		
CAFE CIMINO LLC		
CARPENTER RUSSELL &/OR BONNIE		
CARPENTER RUSSELL L		
CLARK JEAN M		
CLARK MORRISON		
CLARK MORRISON L		
CLARK MORRISON L &/OR JEAN M		
CLARK MORRISON L &/OR JEAN M		
CLARK MORRISON L &/OR JEAN M		
FRAME JOSEPH		
GILLESPIE KRISTEN LEIGH	N SUTTON LOT 34 1800 SQ FT	474.95
HOOVER LILA R		
IRA CLUB F/B/O JEAN M		
IRA CLUB F/B/O JEFFERSON		
IRA CLUB F/B/O MORRISON		
LAMBERT STEVEN A &/OR ANITA J BAXTER		
MARSHALL LINDA J ET AL	LOT 3-A SKIDMORE ADD	86.60
MARSHALL LINDA J ET AL		
MARTIN MARY L		
MASSEY HEATHER		
MEADOWS C K II		
MEADOWS C K II		
MEADOWS C K II		
MEADOWS CHARLES KENTON II		
MOATS STEVE &/OR		
NUNES KATHLEEN		
ROBEY KATHRYN ESTATE	S S ELK .37 AC	490.89
ROWAN HURSHEL JR		
ROWAN HURSHEL JR		
ROWAN HURSHEL JR		
WINE PEARL	HUFFMAN ADD LOT 12	76.64



Eagles after their win at LKC's.

BCHS boys' soccer team wins LKC consolation game

By Shirley Shuman

The Eagles defeated Williamstown 5-2 Saturday to win the LKC soccer consolation game and finish third in the conference. Each of the two teams was in second place in its division of the LKC-Braxton in the Eastern Division and Williamstown in the Western Division.

In the game, Matthias Garavaglia scored the only two Braxton goals in the first half and the first in the second for the three goals required for the "hat trick." With Braxton down 1-0, he scored his first goal for the tie. A pass from Matthew Miller provided Garavaglia the assist for that goal. Williamstown answered to take the lead once again. Just before halftime, Garavaglia scored on a penalty kick for another tie.

Early in the second half, Garavaglia reached the three goals for the hat trick. This one came on a breakaway which he took downfield and scored to put Braxton in the lead again. Miller put the Eagles up 4-2 on a direct kick from Addison Grindo. His goal came on a shot from the chest. On the final goal Grindo scored after a long play from Jadyn Squires who cleared the and passed it "almost the length of the field." Coach Rick Garavaglia called it "a beautiful play." In goal against Williamstown, Richard Westfall recorded 11 saves.



Addison Grindo works his way in front of of the competition to steal the ball.



Aaron Anderson works to keep possesion of the ball for the Eagles.

ers while Elkins played put the Eagles up 3-1 as their team of 11. Gara-

Coach Garavaglia said of the loss, "They

he scored on a pass from vaglia scored Braxton's Grindo, who had three lone goal in that game. assists in the game. He got a breakaway and Garavaglia accounted went downfield to score. for Braxton's last goal.

Of this game, Coach Garavaglia noted that played really well. We his players "were steady ball out of the defense lost but the boys learned and relentless" and added, "They stayed confident and solid." Last night Braxton played Lewis. Next Monday, the Eagles begin sectional play with a game against South Harrison. The winner of that game will play Lewis Tuesday. The sectional final is set for Thursday. Photos courtesy of **Beth Merwin Anderson**

motorcycles: Read all about



Read about all the fun stuff about motorcycling! Places to see, Cruising, Mechanics, Technical, Tips & Tricks, Legislation, Stories, Readers' Questions, and so much more.



Pick up your copy at your favorite retail establishment. On sale Thursday mornings. Or subscribe to the paper or digital editions. Call 304-765-5555 or drop by the office. 501 Main St. Sutton, WV 26601

Earlier in the week, Braxton's boys had two games. On Tuesday Elkins defeated them 10-1 in a game in which the Eagles had only 10 playsome things. I want them to have grit, never to give up and to be known for that."

Thursday's game ended in a 4-1 win over Midland Trail. Grindo began the scoring for the Eagles with a penalty kick. Ryken Rutherford accounted for the next goal on a breakaway with an assist from Grindo. Austin Smarr

